

#### FROM THE DIRECTOR

My grandmother used to say, "When life gives you lemons, make lemonade." Well, 2020 could certainly fall into the "lemons" category, but from a fish management standpoint, things could not have gone better. The COVID pandemic motivated millions of Americans to step outside and take in all that Mother Nature has to offer. The West Virginia mountains provide an ideal backdrop for this increased outdoor activity. Our parks, streams and lakes have experienced record attendance, and fishing licenses sales have been robust.

Our fish management professionals were behind the scenes making things happen. We continued to work on improving fish habitat, stocking trout and other species, as well as kicking off our \$40 million hatchery renovation program. Our hatcheries had been neglected for decades.

We started with the hatchery at Bowden. Early last year, Bowden began receiving a \$10 million makeover. When finished, it will not only provide state of the art facilities but will increase rearing capacity by 50 percent. When all the renovations are complete, our hatcheries will be able to produce well over one million pounds of trout annually.

Looking forward to 2021, we anticipate expanding our Gold Rush event, continuing to improve fish habitat, and developing new special regulation areas and events to create more exciting opportunities for anglers throughout West Virginia.

I hope the upcoming season is a special one, and until next time "tight lines" for everyone.



Stephen S. McDaniel, DNR Director

# DISTRICT OFFICES

# Main Office - South Charleston, WV 25303

324 4th Avenue

 Fish Management – Mark T. Scott
 (304) 558-2771

 Law Enforcement – Col. Jerry Jenkins
 (304) 558-2784

 License Unit – Michael Ingram
 (304) 558-2758

# District 1 - Farmington, WV 26571

1110 Railroad Street (304) 825-6787

Fish Management – Dave Wellman Law Enforcement – Capt. Steve Antolini

# District 2 - Romney, WV 26757

1 Depot Street (304) 822-3551

Fish Management – Brandon Keplinger Law Enforcement – Capt. Tom Stuckey

# District 3 - French Creek, WV 26218

WV State Wildlife Center (304) 924-6211 163 Wildlife Road

Fish Management – James Walker Law Enforcement – Capt. Douglas Benson

# District 4 - Beckley, WV 25801

2006 Robert C. Byrd Drive (304) 256-6947

Fish Management – Glenn Nelson Law Enforcement – Capt. Woodrow Brogan

# Brooke Chio Chio Wetzel | Morongalia Wetzel | Morongalia Tyler | Marion | Preston | Mineral | Hampshire | Jefferson | Barbour | Tucker | Hardy | Marion | Tucker | Hardy | Gilmer | Lewis | Randolph | Wirt | Gilmer | Manawha | Mercer | Menawha |

#### District 5 - Alum Creek, WV 25003

Forks of Coal State Natural Area (304) 756-1023 480 Forks of Coal Way

Fish Management – Jeff Hansbarger Law Enforcement – Capt. Terry A. Ballard

# District 6 - Parkersburg, WV 26101

2311 Ohio Avenue (304) 420-4550

Fish Management – Nate Taylor Ohio River Biologist – Katie Zipfel Law Enforcement – Capt. Stan Hickman

Hatchery Program Manager - Jim Hedrick

# Operations Center - Elkins, WV 26241

738 Ward Road, P.O. Box 67 (304) 637-0245 Coldwater Biologist – David Thorne

# TABLE OF CONTENTS -

Regulations	2-13
Summary	2
Special Areas	3
Sport Fish Restoration Program	9
Other Methods of Fishing	12
Trout	14-15
Stocking Lakes and Ponds	14
Stocking Streams	
Fish Management	
Fishing	18-24
Float Trips	18
Water Trails	19
Public Lakes and Ponds	20
Favorite Waters	22
Boating and Water Safety	23
Fish	25-31
State Record Fish	
Trophy Fish Citation Program	26
Angler's Alert	26
A Guide to Your Health	
WV Consumption Advisories	29
Ohio River Consumption Advisories	31
License Fees and Information	32-33
Sport Fish Identification	34
~  - ~ · · · · · · · · · · · · · · · · · ·	

This pamphlet is a summary of the applicable laws and regulations governing sport fishing in West Virginia. The West Virginia Code and the West Virginia Code of Rules contain the details of these laws and regulations. Both publications are available for review in the Director's Office and Division of Natural Resources District Offices. Copies of the official regulations may be obtained from the West Virginia Secretary of State. Year-round fishing is in effect unless otherwise noted.





☑ dnrwv☑ WildlifeWV☑ wvdnr

# New for 2021

- 1. DNR is introducing three new licenses—the Sportsman Plus, the Sportsman 3-Year and the Sportsman Plus 3-year. See page 32 for details.
- 2. A statewide 30-fish daily creel and 60-fish possession limit is now in place for each of the following fish species: black and white crappie in aggregate, bluegill and all other sunfish species in aggregate, all other game fish currently not under a creel limit and yellow perch.
- 3. A river-wide 14" to 22" slot limit with a daily creel of six fish with only one fish allowed over 22" is in place for all black bass in the New River from the confluence of the New and Gauley rivers upstream to the West Virginia/Virginia state line excluding the 12-mile catch and release section and Bluestone Lake (from the dam upstream to the mouth of Indian Creek). See page 3.
- **4.** The Kanawha River (from the confluence of the Gauley and New rivers downstream to the Buffalo Bridge) has a four-fish daily creel limit with a 15" minimum size limit for all Moronidae species, including striped bass, white bass, and hybrid striped bass.
- A two-fish daily creel limit for all trout is in place on Stephens Lake in Raleigh County (see page 7).
- 6. A West Virginia resident child under 12 years of age and who has been legally adopted is eligible for an infant lifetime license provided that the license is purchased within two years of the adoption order or decree.



Jim Justice, Governor State of West Virginia

Stephen McDaniel, Director Division of Natural Resources

> Paul Johansen, Chief Wildlife Resources

Col. Jerry B. Jenkins, Chief Law Enforcement Section

# **COMMISSIONERS**

Jeffrey S. Bowers – Sugar Grove
Gregory K. Burnette – Elkview
Byron K. Chambers – Romney
Peter L. Cuffaro – Wheeling
Thomas O. Dotson –
White Sulphur Springs
David M. Milne – Bruceton Mills

**David M. Milne** – Bruceton Mills **Kenny R. Wilson** – Chapmanville

# Landowner – Sportsmen Relations

West Virginia anglers are indebted to local landowners throughout the state. Without their consent and generosity, fishing would be restricted to state and federal lands. The opportunity for continued use of private property is largely dependent upon anglers' attitudes and conduct. Most stream closures are the result of disrespect for private property.

# Statement of Policy Relative to Public Use of Facilities

It is the policy of the Division of Natural Resources to provide its facilities, accommodations, services and programs to all persons. Complaints should be mailed to: Director, Division of Natural Resources, 324 Fourth Avenue, Room 341, South Charleston, WV 25303, or to the Office of Human Resources, U.S. Department of the Interior, Fish and Wildlife Service, Hadley, MA 01035-9589. The Division of Natural Resources is an equal opportunity employer.

Species	Daily Creel Limit	Minimum Size	Possession Limit	*Special Regulations
BLACK BASS Smallmouth, Largemouth, and Spotted	6* (in any combination)	None*	12* (in any combination)	<b>Jennings Randolph Lake:</b> See Maryland Fishing Regulations. See <b>Special Area Regulations</b> for additional restrictions.
TROUT Rainbow, Golden Rainbow, Brook and Brown	6* (in any combination)	None	12* (in any combination)	Jennings Randolph Lake: See Maryland Fishing Regulations. See Special Area Regulations for additional restrictions.
MUSKELLUNGE	1*	30 inches*	2*	Con Consist Aven Demulations for additional restrictions
TIGER MUSKY	1*	30 inches*	2*	See Special Area Regulations for additional restrictions.
NORTHERN PIKE	1	30 inches*	2*	Jennings Randolph Lake: See Maryland Fishing Regulations.
CHAIN PICKEREL	1	None	2	Jennings Randolph Lake. See Maryland Fishing Regulations.
HYBRID STRIPED BASS	30* (in any combination)	no more than four fish greater than 15 inches	30	Statewide, except in designated special regulations waters
STRIPED BASS WHITE BASS	4*	15 inches*	4*	Beech Fork, Bluestone, Mt. Storm and R.D. Bailey lakes and the Kanawha River (from confluence of New and Gauley rivers downstream to the Buffalo Bridge)
	0	0	0	<b>Rollins Lake:</b> all hybrid striped bass, striped bass and white bass must be returned to the water immediately.
PADDLEFISH				
SHOVELNOSE STURGEON	o	O	0	All fish must be returned to the water immediately.
LAKE STURGEON				
SAUGER	Lakes - 8* Rivers - 10* (in any combination)	None*	Lakes - 16* Rivers - 20 (in any combination)	Ohio River: 6-fish daily creel in aggregate for walleye, sauger, and saugeye. Only 2 of the 6 fish can be walleye and must be a minimum of 18 inches in length.
WALLEYE	8*	None*	16*	Jennings Randolph Lake: See Maryland Fishing Regulations. See Special Area Regulations for additional restrictions.
BLUE CATFISH	2	24 inches	None	Statewide
CHANNEL CATFISH	4*	None	16*	In state-managed impoundments (See Public Fishing Lakes and Ponds Chart, pages 20-21): Daily creel limit 4, possession limit 16. On Mt. Storm, Stonecoal, Cheat, U.S. Army Corps of Engineers lakes and all rivers and streams the daily limit is 30 and possession limit is 60.  Potomac River: See Maryland Fishing Regulations.
FLATHEAD CATFISH	30*	*	60*	See <b>Special Area Regulations</b> for restrictions on flathead catfish.
YELLOW PERCH	30	None	60	Cheat Lake: Daily creel limit 15
ALL OTHER GAME FISH	30	None*	60	In West Virginia: This limit is for black and white crappie in aggregate, bluegill and all other sunfish in aggregate, and any other game fish not listed separately on this page.  Jennings Randolph Lake: See Maryland Fishing Regulations.
FROGS Green and Bull	10	None	20	Season: 9 p.m. DST on the Saturday nearest to June 15 to midnight July 31.  Big Sandy and Tug Fork rivers bordering Kentucky Season: Noon (EST) on the third Friday in May to midnight, October 31.

Fishing regulations relating to opening and closing dates, creel and possession limits, and size limits on the Potomac and North Branch of the Potomac, including Jennings Randolph Lake, and enforced by West Virginia Division of Natural Resources will correspond with the same regulations published by the State of Maryland.

# **Black Bass**

#### **CATCH-AND-RELEASE**

# For waters listed below

- All black bass (smallmouth, spotted and largemouth) caught must be returned to the water at once.
- No black bass shall be in the angler's possession (creel limit 0) while fishing in designated catch-and-release lakes and streams.

#### Lakes

Dunkard Fork, Edwards Run Pond, Elk Fork, Kimsey Run, Millers Fork Pond, North Bend, O'Brien, Rockhouse, Tuckahoe, Upper Mud and Woodrum.

#### Streams

# New River - Fayette, Raleigh and Summers counties

12-mile section from the I-64 bridge at Sandstone downstream to NPS Grandview Sandbar access site near Quinnimont. Access by state Route 41 at Quinnimont and state Route 20 at Sandstone.

# South Branch of Potomac River - Hardy and Hampshire counties

- Area 1 8-mile section in Hardy County from 3 miles east of Petersburg at the routes 28, 55 and 220 bridge (Petersburg Gap bridge) downstream to the county Route 13 bridge (Fisher bridge).
- **Area 2** 9.5-mile section in Hampshire County from the routes 28 and 50 bridge (Romney bridge) downstream to the state Route 28 bridge (Blue Beach bridge).

#### **SLOT LIMIT**

#### **New River**

- 1. All black bass (smallmouth, spotted, and largemouth) from 14 to 22 inches long must be returned to the water at once.
- 2. Daily creel limit of six black bass with only one being over 22 inches.
- 3. This regulation is in effect from the confluence of the New and Gauley rivers upstream to the West Virginia/Virginia state line, excluding Bluestone Lake (from the dam upstream to the mouth of Indian Creek) and the 12-mile catch and release section (from the Grandview sandbar boat ramp upstream to the I-64 bridge at Sandstone).

# South Mill Creek Lake and Parker Hollow Lake

- 1. All black bass (smallmouth, spotted and largemouth) from 12 to 16 inches long must be returned to the water at once.
- All black bass harvested must be in accordance with the daily creel limit regulation.

# **Greenbrier River - Greenbrier County**

6-mile section beginning at the U.S. Route 60 bridge near Caldwell extending downstream to the U.S. Route 219 bridge at Ronceverte.

- 1. All black bass (smallmouth, spotted and largemouth) from 12 to 20 inches long must be returned to the water at once.
- 2. Daily creel limit of one black bass over 20 inches caught within the slot limit area. Black bass under 12 inches may be harvested. All black bass harvested must be in accordance with the daily creel limit regulation.

#### MINIMUM SIZE LIMIT

#### Stonewall Jackson Lake

- Daily creel limit of one black bass (smallmouth, spotted and largemouth) 18 inches or longer.
- 2. Black bass under 18 inches may be harvested.
- All black bass harvested must be in accordance with the daily creel limit regulation.
- Registered bass tournament anglers who are participating in DNR-permitted tournaments only are excluded from this regulation.

#### For waters listed below

All black bass (smallmouth, spotted and largemouth) under 12 inches long must be returned to the water at once.

#### Lakes

Barboursville, Beech Fork, Chief Logan and Conaway Run.

#### **Streams**

Wheeling Creek - Marshall and Ohio counties Entire length.

#### **Ohio River**

Entire length of Ohio River from the mouth of Mill Creek, Hancock County, downstream to the mouth of the Big Sandy River, Wayne County. This regulation applies to all waters included in the Ohio River Reciprocal Agreement with the State of Ohio.

# FISH HANDLING AND RELEASE

When practicing catch-and-release fishing, survival of the released fish can be greatly enhanced by following these simple guidelines.

- 1. Time is important play and release the fish as quickly as possible to reduce unnecessary stress.
- Keep the fish in the water as much as possible and use a pair of forceps or needle-nosed pliers to remove the hook.
- Handle the fish with bare, wet hands. Do not squeeze the fish, put your fingers in the eyes or gills, or cause scale loss.
- 4. When releasing the fish, hold it gently in the water until the fish is ready to swim off on its own.
- 5. You may take time to snap a quick photo of your catch before releasing it.
- 6. To release a deeply hooked or gill-hooked fish, cut the line 5 to 6 inches above the lure.

# **Children and Class Q Handicap Fishing Areas**

# For waters listed below

- 1. Areas are managed under special regulations March-May.
- 2. During this period fishing is restricted to children 14 years of age or under and to people with disabilities holding a Class Q permit.
- 3. Fishing permitted during daylight hours only.
- 4. Creel limit is four trout.
- 5. Another person may assist with baiting hooks and removing fish.

#### Lakes

#### Baker Lake - Ohio County

3-acre lake in Bear Rock Lakes WMA. Access by county Route 41/6.

# Coonskin Park Pond - Kanawha County

2.7-acre pond in Coonskin Park. Access is off I-77, Exit 1, U.S. Route 119 north to Henry Shores Drive.

#### **Handley Pond - Pocahontas County**

5-acre pond on the Handley WMA. Access by county Routes 17 and 17/1 that intersect U.S. Route 219 at Edray north of Marlinton.

# **Logan County Airport Pond**

1-acre pond. Access by county Route 119/8 off state Route 17.

# Millers Fork Pond - Wayne County

5-acre pond on the Beech Fork Lake WMA. Access by county Route 22 off county Route 17.

# Raleigh County Airport Pond

1-acre pond at the entrance to the Raleigh County Airport. Access by county Route 9/9 off I-64 at Airport Exit 125-B.

# **Underwood Lake - Cabell County**

1-acre pond on Huntington YMCA property. Access by state Route 2.

# Westover Park Pond - Monongalia County

1-acre pond located at the Westover Park just off U.S. Route 19 approximately .5 mile east of I-79 Westover exit.

# Streams

#### Clear Fork - Wyoming County

300-yard section of Clear Fork in Gilliand Park in Oceana. Access is by Route 10.

#### Mash Fork of Camp Creek - Mercer County

100-yard section of Mash Fork in Camp Creek State Park/ State Forest at Mash Fork Waterfalls. Access by county Route 19/5 from I-77, exit 20.



# FREE FISHING DAYS

# June 12-13, 2021

Take your son, daughter or grandchild to your favorite fishing spot. No license required on these days.

# **All Species**

## **CATCH-AND-RELEASE**

# Dixon Lake (Pedlar Wildlife Management Area)

- 1. All species of fish must be returned to the water at once.
- 2. No fish shall be in the angler's possession (creel limit 0) while fishing in designated catch-and-release lakes and streams.
- **3.** Use of live minnows is prohibited.
- 4. Use of barbed hooks is prohibited.



# SPECIAL AREAS REGULATIONS

# FISHING TOURNAMENT SPONSORS

A permit is required from the Division of Natural Resources to hold any fishing tournament or big fish contest.

#### Make tournament permit requests to:

WVDNR Wildlife Resources Section 324 4th Avenue • South Charleston, West Virginia 25303

Call (304) 558-2771 for information.

# **Catfish**

#### For waters listed below

- 1. Daily creel limit of four flathead catfish, of which only one may be 35 inches or longer.
- 2. Possession limit of eight.

#### **Streams**

#### Kanawha River

Mouth of Kanawha River extending upstream to the confluence of the New and Gauley rivers.

#### Ohio River

Includes West Virginia tributaries within the reciprocal agreement boundaries.

# HAND-FISHING FOR CATFISH ONLY

- Season for hand-fishing runs from June 15 through Aug. 31 with fishing permitted from sunrise until sunset.
- Hand-fishing is prohibited in all state-managed impoundments except Stonecoal, Hawks Nest, Mt. Storm, Cheat, and U.S. Army Corps of Engineers lakes.
- 3. Daily creel limit for all catfish species taken by hand-fishing is four total with only one fish allowed to be over 35 inches and only two of which may be blue catfish (minimum length 24"). In waters with special regulations, the more restrictive regulations apply. The daily creel limit for hand-fishing counts as part of any daily limit for hook and line fishing.
- 4. Use or possession of hooks, gaffs, spears or anything other than hands while hand-fishing is prohibited, as is the use of bait or fish attractors. Only naturally-occurring cavities and naturally-occurring habitat may be hand-fished. The placement or use of artificial cavities and nesting boxes for hand-fishing is prohibited. The use of SCUBA gear or any other artificial breathing apparatus to hand fish is prohibited.

# Muskellunge

# **CATCH-AND-RELEASE**

# For waters listed below

- 1. All muskellunge caught must be returned to the water at once.
- 2. No muskellunge shall be in the angler's possession while on stream sections designated as catch-and-release streams.

#### **Streams**

# **Buckhannon River - Upshur County**

6.5-mile section beginning at the City of Buckhannon's water supply dam and continuing upstream to the first riffle. Included in this area is the section of French Creek from its mouth to the first riffle. The entire stream section is commonly referred to as Buckhannon Pool.

# Middle Island Creek - Tyler County

6-mile section beginning at the state Route 18 bridge near Centerville and continuing downstream to the low water bridge near the Jug WMA. Included in this area are sections of Indian Creek and McElroy Creek from their mouths to their first riffles.

# **MINIMUM SIZE LIMIT**

# **North Bend Lake**

- 1. All muskellunge under 40 inches long must be returned to the water at once.
- 2. Daily creel limit of one muskellunge.

# Stonewall Jackson Lake

- 1. All muskellunge under 52 inches long must be returned to the water at once.
- 2. Daily creel limit of one muskellunge.

# North Fork Hughes River - Ritchie County

1.3-mile section extending from North Bend Lake Dam downstream to the CR 809 bridge near the North Bend State Park campground.

- All muskellunge under 40 inches long must be returned to the water at once.
- 2. Daily creel limit of one muskellunge.

# **REGULATIONS PUBLIC MEETINGS**

WVDNR staff will be available to discuss and take public comments for proposed 2022 regulations.

# March 15, 2021

Fairmont, Fayetteville, Martinsburg, Milton, Spencer and Summersville

# March 16, 2021

Buckhannon, Glen Dale, Logan, Moorefield, Mullens and Parkersburg

# **Trout**

## **CATCH-AND-RELEASE**

# For catch-and-release waters listed on pages 6-7

- 1. Fishing permitted during daylight hours only, except that on the three North Branch of the Potomac River Catch-and-Release Trout Fishing Areas fishing is permitted between the hours of 5:30 a.m. and 10 p.m. only.
- 2. Only artificial flies and lures made of metal, wood, feathers, hair, or synthetic material may be used or possessed on catch-and-release trout streams. No lure or fly with any scent, oil, or edible enticement added onto, or impregnated into (regardless if the scent is added in the manufacturing process or applied afterward), may be used or possessed on any catch-and-release trout stream.
- 3. Multiple hook lures must have barbless hooks (except on the North Branch of the Potomac River Catch & Release areas).
- 4. Single hook lures may have barbed hooks.
- 5. All trout caught must be returned to the water at once.
- **6.** No trout shall be in the angler's possession while on stream sections designated as catch-and-release streams.
- 7. Powerbait, Gulp and other manufactured scented baits are considered illegal under this section and may not be used or possessed on catch-and-release streams.

#### **Streams**

# Back Fork of Elk River - Webster County

4-mile section beginning 2 miles upstream from Webster Springs and extending upstream. Access by county Routes 24 and 24/3.

# Blackwater River - Tucker County

3.5-mile section from the county Route 29/1 bridge in Blackwater Falls State Park downstream to the mouth of the North Fork.

# **Bluestone River - Summers County**

1-mile section from the mouth of Mountain Creek downstream to a stream gauge station within Pipestem State Park.

# Cranberry River - Webster, Pocahontas and Nicholas counties

- Area 1 4.3-mile section from the junction of the North and South forks downstream to the low water bridge at Dogway
  Fork. Access by foot on National Forest Route 76 from the Cranberry Glades parking area.
- Area 2 Nicholas County 1.2-mile section from the Woodbine Recreation Area downstream to Camp Splinter (Jakeman Run). Access by National Forest Route 76 from Richwood.

# Elk River - Randolph County

2-mile section from the Elk Springs Campground downstream to Rose Run bridge. Access by county Route 49 off state Route 15 about 4 miles west of Valley Head.

# Glade Creek of New River - Raleigh County

3-mile section from the mouth upstream to the National Park Service foot bridge. Access by Glade Creek Road off state Route 41.

# Middle Fork of Williams River and tributaries – Webster/Pocahontas counties

# Mill Creek - Randolph County

Entire length of Mill Creek and its tributaries within Kumbrabow State Forest.

# North Branch of Potomac River – Grant and Mineral counties See the current Maryland Fishing Regulations for special regulations

See the current Maryland Fishing Regulations for special regulations on the North Branch of the Potomac and Potomac rivers.

# North Fork of Cherry River - Nicholas County

1.8-mile section extending upstream from Richwood's water supply dam to first state Route 39 bridge. Access by state Route 39.

# North Fork of Cranberry River - Pocahontas County

0.25-mile section from the mouth upstream to the limestone treatment dam. Access by foot on National Forest Route 76.

# North Fork of the South Branch - Pendleton County

0.75-mile section at the mouth of Seneca Creek near Seneca Rocks Visitors Center. Access by county Route 28/3 at junction of state Route 28 and U.S. Route 33 at Seneca Rocks.

# Otter Creek and tributaries - Randolph/Tucker counties

# Paint Creek - Fayette County

2-mile section from mouth of Skitter Creek upstream to mouth of Milburn Creek. Access is by county Route 15.

# Red Creek and tributaries - Tucker County

Upstream of county Route 45 bridge.

# Seneca Creek - Pendleton County

0.20-mile section from the mouth extending upstream to the Route 28 bridge.

# Shavers Fork of Cheat River - Randolph County

- Area 1 5.5-mile section in Monongahela National Forest, north of U. S. Route 250, from the mouth of Whitmeadow Run downstream to the mouth of McGee Run. Access by National Forest Route 92, which intersects U.S. Route 250 four miles west of Cheat Bridge.
- Area 2 0.9-mile section encompassing the Stuart Recreation Area day-use area downstream of Bowden. Access by foot from county Route 6 on River Loop Trail, or by driving into Stuart Recreation Area to river (U.S. Forest Service day-use fee charged from mid-April through September).

# Slatyfork section of Elk River - Pocahontas County

4.6-mile section from the junction of Big Spring and Old Field forks downstream to the mouth of Dry Branch, including Props Run and Big Run. Access by foot from county Routes 219/2 on the north and 219/12 on the south.

# South Branch of the Potomac River - Pendleton County

1-mile section beginning 2 miles below U.S. Route 220 at Eagle Rock and extending downstream. Access by county Route 2.

# **Trout** continued

# **CATCH-AND-RELEASE CONTINUED**

# Tea Creek and tributaries - Pocahontas County

Upstream of Tea Creek Campground

# Williams River - Pocahontas County

2-mile section beginning 2 miles below Tea Creek and extending downstream. Access by National Forest Route 86.

NOTE: The Williams River Road will be closed to vehicle traffic for two years due to road improvements. The Williams River will continue to be stocked, and the road will remain open for foot and bicycle traffic during this time.

#### **DELAYED HARVEST STREAMS**

#### For waters listed below

- 1. Catch-and-release regulations apply: October 1 May 31.
- 2. General regulations apply: June 1 September 30.


#### **Streams**

# Clear Fork of the Guyandotte River - Wyoming County

1-mile section from the R.D. Bailey WMA manager's residence downstream to the state Route 6 bridge.

# Middle Wheeling Creek - Ohio County

1.2-mile section from just above the upper limits of Middle Wheeling Creek Lake upstream to mouth of Gillespie Run. Access by county Route 39/6.



## **FLY FISHING ONLY**

# For waters listed below

- 1. Fishing permitted during daylight hours only.
- Only artificial flies and streamers may be used or in possession on any of the fly fishing-only streams.
- 3. Only conventional fly fishing tackle may be used.
- 4. Open-face and closed-face spinning or spincast reels are prohibited.
- 5. All fish caught must be returned to water at once.
- 6. No trout shall be in the angler's possession while on stream sections designated as fly-fishing-only streams.
- 7. No lure or fly with any scent, oil, or edible enticement added onto, or impregnated into (regardless if the scent is added in the manufacturing process or applied afterward), may be used or possessed on any fly-fishing-only trout stream.
- **8.** Powerbait, Gulp and other manufactured scented baits are considered illegal under this section and may not be used or possessed on catch-and-release streams.

#### **Streams**

#### Dogway Fork of the Cranberry -

#### Webster, Pocahontas and Greenbrier counties

Main stream and all tributaries of Dogway Fork. Access by foot on National Forest Route 78.

# Edwards Run - Hampshire County

Upstream of the Edwards Run Pond 1.25 miles to the upstream boundary of Edwards Run WMA.

# Milligan Creek - Greenbrier County

Marked area about 1 mile north of U.S. Route 60 from the county Route 60/15 bridge extending downstream about .33-mile to a fence crossing.

# Red Run of Dry Fork - Tucker County

Main stream and all tributaries of Red Run. Access by foot from state Route 72 and National Forest Route 13.

#### Second Creek - Greenbrier and Monroe counties

Marked 1.5-mile section on the Monroe/Greenbrier county line at Rodgers Mill.

# **Spring Run - Grant County**

Marked one mile section along Spring Run Road near Dorcas.

# Thorn Creek - Pendleton County

Marked .5-mile section beginning approximately 3 miles above the mouth. Access is by county Route 20.

#### REDUCED CREEL LIMIT

# Stephens Lake - Raleigh County

Daily creel limit of two trout.

# **REGULATIONS SPECIAL AREAS**

# Walleye

#### MINIMUM SIZE LIMIT

Cheat River, Kanawha River (from Buffalo Bridge to base of Winfield Dam), Monongahela River, Tygart River and West Fork River (downstream of Stonewall Jackson Lake Dam), as well as Burnsville, Cheat, Stephens, Stonecoal and Tygart lakes

- All walleye under 15 inches long must be returned to the water at once.
- 2. Daily creel limit of eight walleye.

Ohio River (including Ohio River tributary reciprocal boundaries)

- All walleye under 18 inches long must be returned to the water at once.
- 2. Daily creel limit of two walleye.

# **CATCH-AND-RELEASE**

**New River** (5-mile section from Meadow Creek public access site upstream to base of Sandstone Falls in Raleigh and Summers counties), as well as **Charles Fork and Dog Run lakes** 

- 1. All walleye caught must be returned to the water at once.
- No walleye shall be in the angler's possession while on the waters designated as catch-and-release.

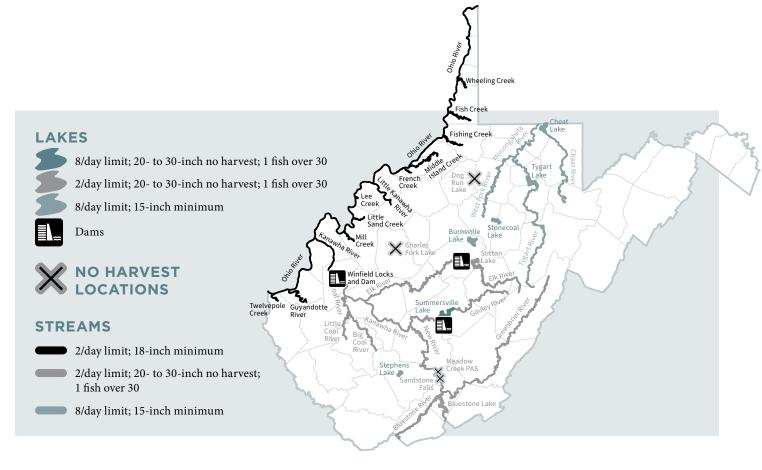
# **SLOT LIMIT**

Bluestone, Coal, Elk (including Sutton Lake), Greenbrier, Gauley (excluding Summersville Lake-Summersville Dam upstream to mouth of Persinger Creek), Kanawha (upstream of Winfield Locks and Dam) and New (excluding no-harvest area near Sandstone) rivers, including all tributaries

- All walleye from 20 to 30 inches long must be returned to the water at once.
- 2. Daily creel limit of two walleye, only one of which may be over 30 inches long.

**Summersville Lake** (Summersville Dam upstream to mouth of Persinger Creek)

- All walleye from 20 to 30 inches long must be returned to the water at once.
- 2. Daily creel limit of eight walleye, only one of which may be over 30 inches long.



# **Reciprocal Fishing**

#### **OHIO RIVER**

Anglers with a valid Ohio resident or West Virginia resident fishing license may fish on the Ohio River, its embayments or from either bank. The embayment and tributary reciprocal boundaries for each state are listed in the Waterfowl Hunting and Fishing on the Ohio River brochure available from West Virginia DNR offices, and online at wvdnr.gov/fishing/PDFFiles/ohio\_river\_hunt\_fish.pdf. Ohio and West Virginia anglers may travel and fish embayments and tributaries to the landmark locations listed in the brochure. These locations are also defined by distance from the mouth of the tributary and GPS coordinates for convenience.

Current West Virginia fishing laws shall apply while fishing on the Ohio River proper or from West Virginia banks or in West Virginia embayments. The tributaries of the Ohio River above embayments, in both states, are not included as part of this agreement.

Ohio fishing laws and Ohio River fishing regulations for the Eastern Unit, which cover the West Virginia/Ohio border, must be followed while fishing from Ohio banks or on embayments or tributaries that are within the boundaries of Ohio.

#### **POTOMAC RIVER**

West Virginia residents who possess valid West Virginia fishing licenses may fish by angling in the waters of the Potomac River, including the North Branch and Jennings Randolph Lake which are opposite both the West Virginia and the Maryland shores, and they may fish from the Maryland shore, without obtaining a Maryland fishing license, subject, however, to all other Maryland laws, rules and regulations applicable to fishing.

Maryland residents who possess valid Maryland fishing licenses may fish by angling in the waters of Jennings Randolph Lake which are opposite both the Maryland and West Virginia shores, and they may fish from the West Virginia shore of the Potomac River, including the North Branch and Jennings Randolph Lake, without obtaining a West Virginia fishing license, subject, however, to all other West Virginia fishing laws, rules and regulations applicable to fishing. This agreement is limited to the Potomac River, including the North Branch and Jennings Randolph Lake and does not extend to any of their tributaries.

The State of Maryland has joint law enforcement jurisdiction on Jennings Randolph Lake.

#### **BIG SANDY AND TUG FORK RIVERS**

West Virginia or Kentucky residents with a valid resident fishing license may fish the entire main stem of the Big Sandy and Tug Fork rivers from the confluence of the Ohio and Big Sandy rivers upstream to the Virginia state line. West Virginia or Kentucky residents with a valid fishing license from their respective state of residence can fish from a boat or from either bank of the sections previously defined.

If fishing from a watercraft, fishing license holders shall abide by the laws, rules and regulations of the state in which he or she is licensed. If fishing from the bank, fishing license holders shall abide by the laws, rules and regulations of the state in which he or she is fishing.



The Dingell-Johnson Sport Fish Restoration Act (DJ), passed in 1950, placed a tax on the manufacturers of fishing equipment. The Wallop-Breaux Amendment of 1984 expanded the program by adding more tackle and sport fishing equipment under the excise tax and included the Federal fuel taxes attributable to motor boats and small engines. These two legislative acts support the overall Sport Fish Restoration Program (SFRP).

Federal tax collection agencies are responsible for collecting the excise taxes from the manufacturers. The collecting agencies deposit SFRP funds into the Sport Fish Restoration and Boating Trust Fund. These funds are allocated to states and territories based on the amount of surface area of water and the number of license holders.

In West Virginia, SFRP funds are used to rear and stock fish, enhance habitats in rivers and lakes, and provide opportunities to gain sound biological information on the status and condition of the diverse fish populations inhabiting West Virginia waters.

Projects to develop new access facilities and renovate existing facilities are also funded through the SFRP. States are required to use 15 percent of SFRP funding on recreational boating access projects. In addition, the program funds fish cleaning stations, parking areas and restrooms, among other boating amenities.

Overall, the nation and West Virginia anglers, boaters and other outdoor enthusiasts have benefited greatly from this unique user pays-users benefit program and the cooperative efforts of industry, government, anglers and boaters contributing to enhancing America's aquatic resources and associated recreational activities.

# **Baitfish Regulations**

#### 1. It is illegal to possess any darter in West Virginia

Darters are small fishes (1–5" in length) that belong to the perch family with yellow perch and walleye. Although much smaller, all darters share similar characteristics to their gamefish cousins with the most important being their two equal-sized dorsal fins which have a separation between them. Anyone collecting live baitfish is advised to inspect their catch for darters. Generally, darters will stay on the bottom of the bait bucket and do not swim freely in the water column. Any fishes displaying this bucket behavior and possessing two dorsal fins should be either returned at once into the waters where they were collected or destroyed immediately. Darter colorations can range from brightly colored to drab brown and can vary between males and females.

# HOW TO IDENTIFY DARTERS

- a. Have relatively large pectoral fins compared to body size
- b. Have two dorsal fins that are approximately equal in length

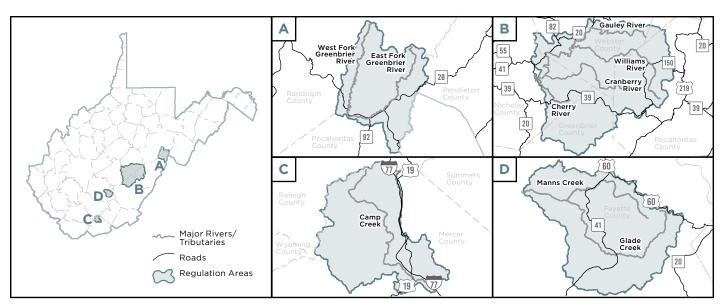
# 2. Zero possession limit of all fish species other than game fish, and no fish (including dead or packaged minnows) may be used as bait in the following waters:

- A. East and West Forks of the Greenbrier River including all tributaries.
- B. Gauley River upstream of the Route 55/20 bridge (i.e., Curtin, W.Va.) including the Cherry, Williams, Cranberry, and upper Gauley rivers and all respective tributaries.
- C. Camp Creek (Mercer County) and all tributaries.
- D. Manns Creek including Glade Creek in Babcock State Park and all tributaries.

NOTE: These areas are delineated on the maps to the below.

3. It is illegal to release any fish into public waters other than the location where it was captured.

DO NOT release unused baitfish.



NOTE: Baitfish Regulations apply to all tributaries in the light blue areas regulation areas above.

# The Candy Darter - a New Endangered Species

The new baitfish regulations have been implemented to prevent the loss of native West Virginia fishes like our newest federally endangered species, the candy darter. Candy darters are small fish found only in the New and Gauley River systems (i.e., waters upstream of Kanawha Falls in Glen Ferris, W.Va.) and are restricted to the states of West Virginia and Virginia. The candy darter was listed by the United States Fish and Wildlife Service (USFWS) primarily due to hybridization with variegate darters, which were possibly introduced by an angler bait-bucket introduction. This introduction is one example of how moving baitfish out of their resident watersheds is harmful to our state's native fishes.

For more information about the candy darter, its listing and range information, please visit the USFWS Environmental Conservation Online System (ECOS) or the USFWS fact sheet at URLs below.

- ecos.fws.gov/ecp0/profile/speciesProfile?sId=1396
- fws.gov/northeast/candydarter/PDF/Candy\_Darter\_FS.pdf

# **Other Protected Species**

# **DIAMOND DARTER**

- 1. The diamond darter is a small fish found in the perch family and is protected under the Federal Endangered Species Act.
- For more information, go to USFWS site at fws.gov/northeast/ pdf/DiamondDarter\_1010.pdf.

#### PADDLEFISH AND STURGEON

All fish must be returned to the water immediately.

# **ALL MUSSEL SPECIES**

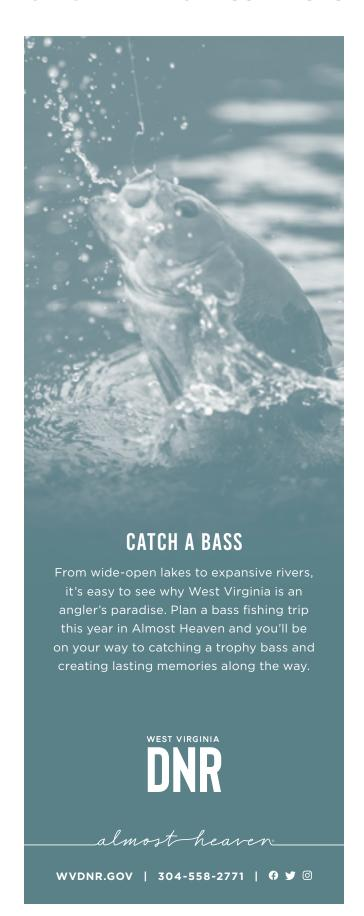
It is illegal to possess mussels or any parts thereof.

# ADA-ACCESSIBLE FISHING AREAS

For more information on developed sites contact:

West Virginia Division of Natural Resources
Wildlife Resources Section
324 4th Avenue • South Charleston, West Virginia 25303

(304) 558-2771 or WVdnr.gov



# REGULATIONS OTHER METHODS OF FISHING

Except as authorized below, it is illegal to take fish by any means other than by rod, line and hooks.

#### IT IS ILLEGAL TO:

- use a firearm, crossbow, dynamite or any like explosive, or a
  poisonous mixture placed in the water for the purpose of killing
  or taking fish, frogs, aquatic turtles or other forms of aquatic life.
- use any free-floating device (jug fishing) used to deploy a hook and line
- fish with more than two (2) lines or poles in an impoundment stocked with trout by the DNR from January 1 May 31.
- stock fish in the waters of West Virginia. Please do not release unused bait into West Virginia waters.
- sell any fish for profit
- sell or give any legally caught fish to a pay pond
- improperly dispose of, leave on a bank or in the water fish taken while bow fishing.
- fish within 200 feet of Division of Natural Resources personnel who are stocking fish in public waters.

# **Bow Fishing**

Carp may be taken by bow year-round; other nongame fish may be taken by bow during all months of the year except May and June. All anglers must have a valid fishing license in order to fish using a bow. All persons using a bow to fish must observe all applicable fishing regulations.

# IT IS ILLEGAL TO:

 use an arrow having an explosive head or shaft or an arrow dipped in or smeared with poison or other chemicals

# **Dipping**

Dipping for nongame fish is legal year-round with a valid West Virginia fishing license. A dip net may not exceed 36 square feet in overall area, and its mesh may not be smaller than one-fourth (1/4) inch.

# **Gigging, Snagging and Snaring**

Suckers, carp, fallfish and creek chubs may be taken by snaring year-round. Nongame fish, certain turtles (see Turtles, Frogs, Toads and Salamander Regulations on page 13) and eels may be taken by gigging, snagging, or snaring from January 1 – May 15 and from July 15 – December 31, except that snagging and gigging shall be prohibited within 100 feet of all U.S. Army Corps of Engineers Locks and Dams and their appurtenances. Snagging of game fish is prohibited.

# **Hand-Fishing for Catfish**

It is legal to hand-fish or "noodle" only for catfish in West Virginia public waters from June 15 to Aug. 31 with fishing permitted from sunrise to sunset. See page 5 for more details.

# **Hatchery Fish Removal**

# IT IS ILLEGAL TO:

 take fish, frogs, aquatic turtles or other aquatic life from a state fish hatchery.

# Ice Fishing

Holes cut for ice fishing must be no larger than 10 inches in diameter. This applies to public waters where ice fishing is allowed.

# Seining for Minnows/ Minnow Traps

Game fish may not be seined or trapped. A seine may be used to obtain minnows for use as bait provided the seine is not longer than eight feet nor deeper than four feet. A thrownet may be used provided the radius is no larger than 12 feet and mesh size no larger than one (1) inch. Minnow traps may be used provided the openings are not larger than one inch in diameter. A person may have in his possession no more than 50 minnows nor more than a total of 100 aquatic animal life (see Turtles, Frogs, Toads and Salamander Regulations on page 13) unless obtained from a licensed dealer and a bill of sale is provided. A valid West Virginia fishing license is needed to collect minnows and other aquatic life. Minnow traps must be tagged with a waterproof, legible tag bearing either the owner's name and address or his or her WVDNR identification number. Minnow traps must also be checked once every 24 hours.

# **Trotlines and Droplines**

Trotlines and droplines must be attached to the bank or a tree thereon, must bear an identification tag that is legible and waterproof, and must be attended every 24 hours. The tag must either bear the owner's name and address or his or her WVDNR identification number. Wire or cable lines and hooks with more than one point are prohibited.

# IT IS ILLEGAL TO:

- fish with trotlines and droplines in state-managed impoundments except Stonecoal, Hawks Nest, Mt. Storm, Cheat and U.S. Army Corps of Engineers lakes (See chart on pages 20-21 for state-managed lakes.)
- attach a trotline to public piers and docks or within 50 feet of dam appurtenances
- use droplines on the Elk River, Hughes River, Little Kanawha River, Middle Island Creek, and South Fork of Hughes River

# OTHER METHODS OF FISHING REGULATIONS

# Turtle, Frog, Toad and **Salamander Regulations**

# FROGS AND TOADS

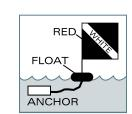
Green and American bullfrogs: See Regulation Summary, page 2. Residents and non-residents may take or possess green and American bullfrogs.

For all other turtle, frog, toad, and salamander regulations, see the Reptile and Amphibian Regulations.



# **Spearfishing and Diving**

- 1. Nongame fish may be taken by spearfishing from July 1 September 30 during daylight hours only.
- 2. Spearfishing is prohibited on the following:
  - → Elk River, from Sutton Dam downstream to the U.S. Route 19 bridge at Sutton;
  - New River, from Bluestone Dam downstream to the lower bridge at Hinton.
- 3. Spearguns may be discharged only beneath the surface of the water.
- 4. It is illegal to use a bolt having an explosive head or shaft or a bolt dipped in or smeared with poison or other chemicals.
- 5. A diver may not spearfish in such a manner as to interfere with other anglers.
- 6. A diver may not spearfish in heavily-traveled boat lanes, marked swimming areas or marked waterskiing areas.
- 7. "Diver down flag" shall be a red field of not less than 10 inches x 10 inches dimension with a white diagonal stripe not less than 1.5 inches wide running upper left to lower right. The flag shall be displayed at all times and be affixed to a separate flotation device. No such flag shall be attached to any navigational device or placed so as to obstruct boat traffic. Divers must come up within 100 feet of flag. All



- powerboats will remain a minimum distance of 100 feet away from the marker flag. The top of the flag shall be at least 3 feet above the surface of the water.
- 8. Fish taken by spearfishing may not be returned to the water or left on the bank.

# **WANTON WASTE**

It is illegal for any person to cause through carelessness, neglect or otherwise to let any edible portion of any game fish to go to waste needlessly. The edible portion is the fillet meat from the gill plate to the tail fin. Edible meat does not include bones, sinew, viscera, meat from the head or neck, meat that has been damaged or rendered inedible by method of taking, or meat that is reasonably lost as a result of boning or close trimming of bones.

Any person violating the provisions of this section is guilty of a misdemeanor and, upon convection thereof, shall be subject to a fine of not less than \$100 nor more than \$500, or confinement in jail not less than 10 days nor more than 100 days, or both fined and confined; suspension of hunting and fishing license for a period of two years; and a applicable forfeiture and replacement provisions in Chapter 20, Article 2, Section 5a of the code.

# TROUT STOCKING LAKES AND PONDS —————

Code	No. Stockings Period	Code	No. Stockings Period	Code	No. StockingsPeriod
Q	One1st week of March		Twice a monthFebruary - April	CR	VariesVaries
	OneJanuary	BW	OneMay	М	One each monthFebruary - May
W	TwoFebruary			MJ	One each monthJanuary - April
	One each weekMarch - May	BA	OneJanuary	Y	OneApril
X	After April 1 or area is open to public		OneMarch	F	One each weekweeks of October 18 and 25

Lake or Pond	County	Code
Anawalt	McDowell	М
Anderson	Kanawha	ВА
Baker	Ohio	Q
Barboursville	Cabell	ВА
Bear Rock Lakes	Ohio	BW
Berwind	McDowell	М
Big Run	Marion	Υ
Boley	Fayette	М
Brandywine	Pendleton	BW-F
Brushy Fork	Pendleton	BW
Buffalo Fork	Pocahontas	BW-F
Cacapon	Morgan	W-F
Castleman Run	Brooke, Ohio	BW
Cedar Creek	Gilmer	ВА
Chief Cornstalk	Mason	ВА
Chief Logan	Logan	MJ
Conaway Run	Tyler	MJ
Coonskin Park	Kanawha	Q
Coopers Rock	Monongalia	BW-F
Curtisville	Marion	MJ
Deegan Lake	Harrison	MJ
Dog Run	Harrison	М
Edwards Run	Hampshire	BW
Fitzpatrick	Raleigh	MJ
Ft. Ashby	Mineral	BW
French Creek	Upshur	BW
Handley	Pocahontas	Q
Hinkle Lake	Harrison	MJ
Horse Creek	Wyoming	М
Huey Run	Marion	ВА
Hurricane Water Supply	Putnam	MJ
James P. Bailey	Mercer	ВА
Jimmy Lewis	Mercer	М
Kanawha State Forest	Kanawha	Q
Kimsey Run	Hardy	BW
Krodel	Mason	ВА
Larenim	Mineral	ВА

Lake or Pond	County	Code
Laurel	Mingo	MJ
Lick Creek	Wayne	MJ
Little Beaver	Raleigh	MJ
Logan County Airport	Logan	Q
Mason Lake	Monongalia	М
Middle Wheeling Creek	Ohio	BW
Miletree	Roane	BA
Mill Creek	Barbour	М
Millers Fork	Wayne	Q
Mountwood	Wood	MJ
Newburg	Preston	М
New Creek Dam 14	Grant	BW-F
Pendleton	Tucker	MJ-F
Pennsboro W. S. Reservoir	Ritchie	ВА
Pipestem	Summers	М
Poorhouse	Berkeley	М
Raleigh County Airport	Raleigh	Q
Ridenour	Kanawha	BA
Rock Cliff	Hardy	XBW-F
Rockhouse	Logan	М
Rollins	Jackson	MJ
Seneca	Pocahontas	BW-F
South Mill Creek	Grant	BW
Spruce Knob	Randolph	W-F
Summit	Greenbrier	W-F
Teter Creek	Barbour	BW-F
Thomas Park	Tucker	MJ
Tomlinson Run	Hancock	MJ
Tracy	Ritchie	BA
Tuckahoe	Greenbrier	М
Turkey Run	Jackson	ВА
Underwood	Cabell	Q
Wallback	Clay, Roane	М
Warden	Hardy	BW
Watoga	Pocahontas	W-F
Wayne Dam	Wayne	MJ
Westover Park	Monongalia	Q

Updated daily during Trout Stocking Season: Hunting and Fishing Hotline (304) 558-3399 and online at WVdnr.gov

	1	
Stream	County	Code
Anthony Creek	Greenbrier	W-F
Back Fork of Elk River	Webster	M
Back Fork of Elk River (C & R)	Webster	CR
Beech Fork Lake (Tailwaters)  Bullskin Run	Wayne Jefferson	M W
Big Clear Creek	Greenbrier	BW-F
Big Sandy Creek	Preston	BW
Blackwater River	Tucker	W-F
Blackwater River (C & R)	Tucker	CR
Buckhannon River	Upshur	BW-F
Buffalo Creek	Brooke	BW
Buffalo Creek	Clay	М
Buffalo Creek	Logan	М
Burnsville Lake (Tailwaters)	Braxton	BW
Camp Creek	Mercer	BW
Cherry River Clear Fork	Nicholas McDowell	BW M
Clear Fork	Wyoming	BW
Clear Fork (C & R)	Wyoming	CR
Clear Fork, Oceana	Wyoming	Q
Clover Run	Tucker	M
	Nicholas,	
Cranberry River	Pocahontas, Webster	W-F
Cranberry River (C & R)	Nicholas, Pocahontas	CR
Cranberry River, Woodbine Area	Nicholas	Q
Deer Creek	Pocahontas	M
Desert Fork Dillions Run	Webster Hampshire	M BW
Dry Fork	McDowell	M
Dry Fork	Randolph, Tucker	BW
Dunloup Creek	Fayette	M
East Fork of the Greenbrier River	Pocahontas	W
East Lynn Lake (Tailwaters)	Wayne	М
East River of New River	Mercer	BW
Elk River	Randolph, Webster	W-F
Elk River (C & R)	Randolph	CR
Evitts Run	Jefferson	W-F
Gandy Creek	Randolph	W
Glade Creek (Babcock)	Fayette	BW
Glade Creek of New River Glady Fork	Raleigh	BW-F W
Greenbrier River (Cass)	Randolph Pocahontas	M
Greenbrier River	Pocahontas	BW
Greenbrier River (Marlinton Section)	Pocahontas	MJ
Hills Creek	Pocahontas	М
Hopkins Fork	Boone	М
Horseshoe Run	Tucker	BW
Howards Creek	Greenbrier	MJ
Indian Creek of New River	Summers	М
Kings Creek	Hancock	MJ
Knapps Creek	Pocahontas	W-F
Laurel Creek Laurel Creek	Fayette Greenbrier, Nicholas	M M
Laurel Fork	Randolph	W
Laurel Fork	Webster	BW
Left Fork of Buckhannon River	Upshur	M
Left Fork of Holly River	Webster	BW
Left Fork of Right Fork Buckhannon	Randolph, Upshur	BW
Little Clear Creek	Greenbrier	BW
Little Kanawha River (Headwaters)	Upshur	М
Little River (East Fork)	Pocahontas	W
Little River (West Fork)	Pocahontas	W
Lost River	Hardy	W-F
Marsh Fork	Raleigh	M DW O
Mash Fork Meadow Creek	Mercer Greenbrier	BW-Q M
Meadow Creek Meadow Creek	Summers	M M

Stream	County	Code
Middle Creek	Berkeley	W
Middle Fork	Barbour,	М
Middle Fork	Randolph, Upshur	1*1
Middle Wheeling Creek (C&R)	Ohio	CR
Mill Creek	Berkeley	W
Mill Creek	Fayette	М
Mill Creek	Hampshire	BW
Moores Run	Hardy	М
New Creek	Mineral	W
North Branch of Potomac River	Mineral	M-F
North Bend Lake (Tailwaters)	Ritchie	MJ
North Fork of Fishing Creek	Wetzel	MJ
North River	Hardy	BW
North Fork of Cherry River	Greenbrier, Nicholas	BW
North Fork of Lunice Creek	Grant	BW
North Fork of Patterson Creek	Grant	W
North Fork of South Branch	Grant, Pendleton	W-F
North Fork of South Branch (C & R)	Pendleton	CR
	Berkelev.	
Opequon Creek	Jefferson	W-F
Paint Creek	Fayette, Kanawha	BW
Paint Creek (C & R)	Fayette	CR
Panther Creek	McDowell	М
Paw Paw Creek	Marion	BW
Pinch Creek	Raleigh	Υ
Pinnacle Creek	Wyoming	BW-F
Pond Fork	Boone	BW-F
Potts Creek	Monroe	М
R.D. Bailey Lake (Tailwaters)	Mingo, Wyoming	BW-F
Red Creek	Tucker	BW
Rhine Creek	Preston	М
Rich Creek	Monroe	М
Right Fork of Buckhannon River	Upshur	М
Right Fork of Middle Fork	Upshur	М
Right Fork of Little Kanawha River	Upshur, Webster	М
Rocky Marsh Run	Jefferson	W
Second Creek (C & R)	Greenbrier, Monroe	CR
Shavers Fork (C & R)	Randolph	CR
Shavers Fork (C & R)	Randolph	CR
Shavers Fork (Lower Section)	Randolph	W-F
Shavers Fork (Upper Section)	Randolph	W-F
South Branch (Franklin Section)	Pendleton	W-F
South Branch (Smoke Hole Section)	Pendleton	W-F
South Branch (C & R)	Pendleton	CR
	Greenbrier,	
South Fork of Cherry River	Nicholas	BW
South Fork of Cranberry River	Pocahontas	MJ
South Fork of Fishing Creek	Wetzel	MJ
Spruce Laurel Fork	Boone	M
Stonewall Jackson Lake (Tailwaters)	Lewis	BW
Sugar Creek	Webster	M
Summersville Lake (Tailwaters)	Nicholas	BW-F
Sutton Lake (Tailwaters)	Braxton	BW-F
Tilhance Creek	Berkeley	BW
Tomlinson Run	Hancock	MJ
Trout Run	Hardy	W
Tuscarora Creek	Berkeley	BW
Twelvepole Creek	Wayne	MJ
Tygart Lake (Tailwaters)	Taylor	M-F
Tygart Valley River (Headwaters)	Randolph	BW-F
Waites Run	Hardy	W
West Fork of Greenbrier River	Pocahontas	W-F
West Fork of Twelvepole Creek	Wayne	М
Wheeling Creek	Marshall, Ohio	BW
Whiteday Creek	Marion,	BW
	Monongalia	טעט
Willieday Creek	_	
Williams River	Pocahontas, Webster	W-F

# FISH MANAGEMENT

The fish pictured on these pages were collected by DNR fishery biologists during routine electro-fishing and netting surveys. Appropriate data was collected on the fish, which were released unharmed back into the waters from which they were collected.









# **2020 Achievements**

- 1. Manage and regulate all sportfish populations inhabiting 127 lakes and thousands of miles of public streams across West Virginia
- 2. Conducted more than 180 fishery surveys for species, including black bass (largemouth, smallmouth and spotted), catfish (blue, flathead and channel), native brook trout, musky and native walleye
- 3. Deployed almost 1,500 fish habitat structures in waters around the state, including in-stream habitat structures, felled mature trees, Christmas trees, brush piles and catfish spawning boxes. Treated more than 530 miles of streams and 250 acres of impoundments with limestone sand to combat acid precipitation and acid runoff
- 4. Stocked more than 1.6 million warmwater fish into 58 state waters
  - a. Stocked almost 1 million catchable-sized trout
  - **b.** Stocked 1,525,000 fry, 49,671 fingerlings, and 3,895 advanced fingerling walleye into nine state waters
  - c. Stocked 100 tiger musky in both Mountwood and Big Ditch lakes
  - d. Stocked more than 41,000 blue catfish fingerlings into two state waters
  - e. Stocked almost 5,000 catchable-sized channel catfish into 41 state waters and more than 8,000 advanced-fingerling channel catfish into 11 state waters
  - f. Stocked more than 800 advanced-fingerling muskies into four state waters
  - g. Native Brook Trout culture and reintroduction













Many of West Virginia's streams offer excellent float trip fishing when water conditions are suitable. Some popular trips are listed below.

# **Cacapon River**

From	То	Miles
Wardensville	Capon Lake	8.5
Capon Lake	Yellow Springs	2.5
Yellow Springs	Yellow Springs North	5.0
Yellow Springs North	Rt. 127 Bridge	19.0
Rt. 127 Bridge	Cacapon Crossings	9.0
Cacapon Crossings	Fishers Ford Bridge	18.0
Fishers Ford Bridge*	Cacapon Power Plant	8.5
Cacapon Power Plant	Great Cacapon	2.8

<sup>\*</sup> Contains dam to be portaged.

# **Cheat River**

From	То	Miles
Hendricks	Parsons	3.2
Parsons	Holly Meadows	3.1
Holly Meadows	St. George	8.1
St. George	Hannahsville Ford	8.4
Hannahsville Ford	Riverview Lounge	12.4
Riverview Lounge	Rowlesburg	3.3

# **Greenbrier River**

From	То	Miles
Renick	Anthony Bridge	10.0
Anthony Bridge	Caldwell	12.7
Caldwell	Ronceverte	6.0
Ronceverte	Fort Spring	8.5
Fort Spring*	Alderson	6.0
Alderson	Talcott Bridge	13.0
Talcott Bridge**	Barger Springs	4.5
Barger Springs	Willow Wood Bridge	6.0

<sup>\*</sup> Contains rapids for experienced canoeists only.

# **New River\***

From	То	Miles
Shanklins Ferry	Mouth of Indian Creek	6.0
Below Sandstone Falls	Prince	12.0
Prince	Thurmond	12.0

<sup>\*</sup> Only experienced boaters should attempt to float the New River Portaging some areas will be necessary.

# **South Branch River**

From	То	Miles
Petersburg Bridge	Welton Park	3.0
Welton Park	Fisher Bridge South	5.5
Fisher Bridge South	Fisher Bridge	2.5
Fisher Bridge	Old Fields Bridge	4.5
Old Fields Bridge	South Branch WMA (McN	Neill) 5.0
South Branch WMA (McNeill)	Harmisons	7.0
Harmisons	Stony Run	1.5
Stony Run	Romney Bridge	8.75
Romney Bridge	Hanging Rock	5.0
Hanging Rock	Blues Beach Bridge	4.5
Blues Beach Bridge	Maple Landing	7.5
Maple Landing	Millesons Mill Bridge	2.0
Millesons Mill Bridge	Blue Ford South/North	4.75
Blue Ford South/North	Indian Rock	4.0
Indian Rock	Mouth of South Branch	4.5

# Walhonde Water Trail (Coal River System)

#### **BIG COAL RIVER**

From	То	Miles
Whitesville	Orgas	9.0
Orgas	John Slack Park .	11.0
John Slack Park	Dartmont	9.0
Dartmont	Lions Park	12.0

# LITTLE COAL RIVER

From	То	Miles
Madison City Park	Donald Kuhn Juv. Ctr	9.0
Donald P. Kuhn Juv. Ctr	Waterway Park	6.0
Waterway Park	Ivy Branch	3.0
Ivy Branch	Forks of Coal PAS	9.0
Forks of Coal PAS	Lions Park	2.0

# **COAL RIVER**

From	То	Miles
Meadowood Park*	Lower Falls	6.0
Lower Falls	Gateway Shopping	Ctr 5.5

<sup>\*</sup> Unimproved access below Upper Falls Dam\*\*

<sup>\*\*</sup>Contains two falls to be portaged.

<sup>\*\*</sup>Danger: No Portage around Upper Falls Dam

# WATER TRAILS FISHING



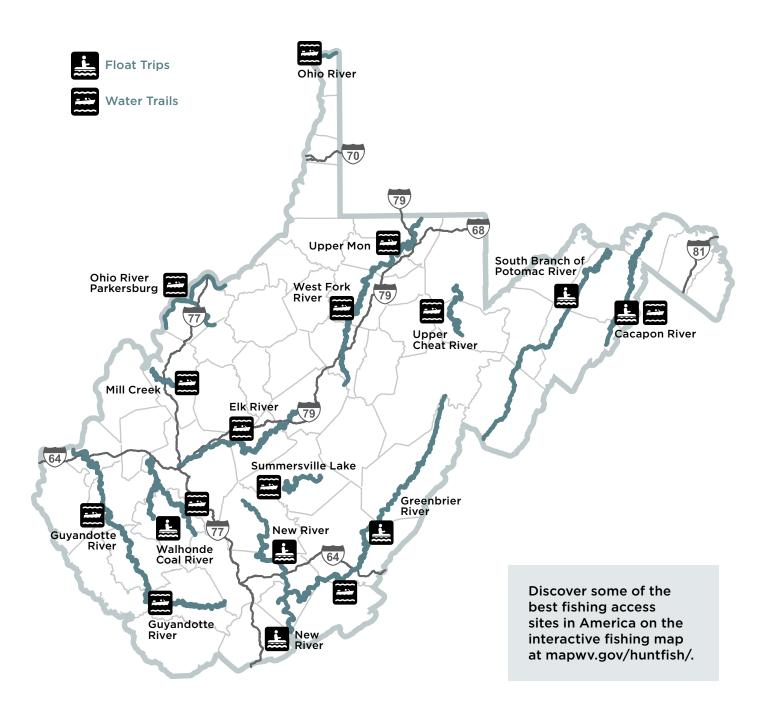
# A water trail is a route on a stream, river or lake that provides boaters with a recreational, scenic, historical and/or educational opportunity.

The West Virginia Recreational Trail Advisory Board and the West Virginia Department of Transportation recognize the increasing popularity of water sports, especially paddle sports on the lakes and streams of the state. Currently, there are 11 designated water trails in West Virginia:

- Cacapon River Water Trail
- Walhonde Water Trail (Coal River System)
- Elk River Water Trail

- Greenbrier River Water Trail
- Guyandotte River Water Trail
- Mill Creek Water Trail
- Ohio River Water Trail

- Summersville Lake Water Trail
- Upper Cheat River Water Trail
- Upper Mon Water Trail
- West Fork River Water Trail



# FISHING PUBLIC LAKES AND PONDS

# Key

• = the listed feature or activity is available or permitted.

A blank space indicates the feature or activity IS NOT available or permitted.

# LAKE OR POND

\* = National Forest Stamp required COE = U.S. Army Corps of Engineers lake



# **ACCESSIBILITY**



# **USE OF LIVE MINNOWS**



# **NIGHT FISHING**

C = registered campers only

**P** = permit required



# CAMPING

L = limited primitive

P = permit required



# **BOATING**

NV = no vessels

**NM** = no motor boats

 $\mathbf{E} = \text{electric motors only}$ 

U = unlimited h.p.

5 = 5 h.p. maximum

10 = 10 h.p. maximum (Larger motors must have props removed or motor tilted to the maximum limit.)

\* = contains no-wake zones, speed zones and/or other restricted areas

**f** = fee charged for private boats, May 30 - Labor Day

Rental Boats - check with individual facilities

A USCG approved life preserver is required for each occupant of ALL BOATS. See West Virginia Boating Regulations. All boats propelled by machinery must be licensed.

# **BECOME AN ORGAN DONOR**

West Virginia residents 18 and older may now register as an organ, eye and tissue donor when they purchase or renew a West Virginia fishing and hunting licenses online at WVfish.com.

For more information about organ donation, visit **donatelifewv.org**.

Lake or Pond	County	Ė	Acres	≅		Λ	<b>*</b>
	The second second	Î		۳		ت	NIV
Airport Pond Anawalt	Raleigh McDowell	•	7		•		NV NV
Anderson	Kanawha	•	7		•		NV
Barboursville	Cabell	•	17			Р	NV
Bear Rock Lakes	Ohio	•	16		•	•	E
Beech Fork COE	Wayne	•	720	•	•	Р	10*
Berwind	McDowell	•	20		•	Р	Е
Big Ditch	Webster	•	55		•		Е
Big Run	Marion		7	•	•		Е
Bluestone COE	Summers	•	2,040	•	•	Р	U*
Boley	Fayette	•	18		•	Р	Е
Brandywine*	Pendleton	•	6		•	Р	Е
Brushy Fork	Pendleton		18		•		E
Buffalo Fork*	Pocahontas	•	22	•	•	_	E
Burnsville COE	Braxton	•	968	-	•	Р	U* NMf
Cacapon Cameron	Morgan Marshall		6	•			NV
Camp Run*	Pendleton		8		•		E
Castleman Run	Brooke, Ohio	•	22	•	•		E
Cedar Creek	Gilmer		8	•	•	Р	
Charles Fork	Roane	•	70		•		Е
Cheat Lake	Monongalia	•	1,730	•	•	L	U*
Chief Cornstalk	Mason	•	5		•	Р	Е
Chief Logan	Logan	•	13		•		NV
Conaway Run	Tyler	•	30		•	Р	Е
Coonskin Park	Kanawha	•	2.5				NV
Coopers Rock	Monongalia	•	6		•	Р	NV
Curtisville	Marion	•	30	•	•		Е
Deegan	Harrison	•	15	•			E
Dents Run	Marion		30		•		Е
Dixon	Monongalia	•	7		•	_	NV
Doe Run	Taylor Harrison		11 15	•	•	Р	E
Dog Run Dunkard Fork	Marshall		49	•	•		E
East Lynn COE	Wayne	•	1,005	•	•	Р	U*
Edwards Run	Hampshire		1,003		•	L	NV
Elk Fork	Jackson	•	278	•	•	_	10
Elk Two Mile (Site12)	Kanawha		2				NV
Elk Two Mile (Site13)	Kanawha		3.5				NV
Elk Two Mile (Site14)	Kanawha		4				NV
Fairfax	Preston		47	•	•		Е
Fitzpatrick	Raleigh		2.5		Р	Р	NV
Flat Run	Marion		6	•	•		E
Ft. Ashby	Mineral		12	•	•		Е
French Creek	Upshur		2		_		NV
Frozencamp Left Fork	Jackson		20		•		E
Frozencamp Right Fork	Jackson	•	20		•	Р	E
Handley Pond Hawks Nest	Pocahontas Fayette		5 250	•	•	۲	E U*
Hinkle	Harrison	•	6	•			E
Horse Creek	Wyoming		12		•		E
Huey Run	Marion		8	•	•		E
Hurricane W.S. Reservoir	Putnam	•	12		•		NV
Indian Rock	Nicholas	•	5				NV
James P. Bailey	Mercer	•	28				NV
Jennings Randolph COE	Mineral		952	•	•	Р	U*
Jimmy Lewis	Mercer	•	15		•		E
Kanawha State Forest	Kanawha	•	1			Р	NV
Kee Reservoir	Mercer		70		•		Е
Kimsey Run	Hardy	•	60		•		Е
Krodel	Mason	•	22	•		Р	Ε
Larenim	Mineral	•	10	•			NM
Laurel	Mingo	•	29		•		E
Lick Creek	Wayne		5	•	•		NV

Lake or Pond	County	Ė	Acres	Ħ	<b>7</b>	Δ	<b>#</b>
Little Beaver	Raleigh	•	18		•		Ε
Logan County Airport	Logan	•	1				NV
Mason Lake	Monongalia	•	16	•	•	_	E
McClintic Ponds	Mason	•	61	•	•	Р	E
Middle Wheeling Creek Miletree	Ohio Roane		30 10		•		E
Mill Creek	Barbour	•	8				E
Millers Fork	Wavne	•	5				NV
Moncove	Monroe	•	144		•	Р	5
Mount Storm	Grant		1,200	•	•		U*
Mountain Valley	Summers		39				Е
Mountwood	Wood	•	48		•	Р	Е
Newburg Lake	Preston		5				NV
New Creek Dam 14	Grant		40		•		Е
North Bend Lake	Ritchie	•	305	•	•	Р	10
North Bend SP Pond	Ritchie		1.5		С	Р	NV
O'Brien	Jackson		217	•	•		10
Parker Hollow	Hardy		34		•	_	E
Pendleton Pennsboro W.S. Reservoir	Tucker Ritchie		14 9		•	Р	NM E
Pettigrew	Kanawha	•	8				NM
Pipestem	Summers	•	16		•	Р	E
Plum Orchard	Fayette	•	202		•	P	U*
Poorhouse Pond	Berkeley		5			-	NV
R.D. Bailey <b>COE</b>	Mingo, Wyoming		630	•	•	Р	U*
Ridenour	Kanawha	•	27		•		NM
Rock Cliff*	Hardy	•	17		С	Р	E
Rockhouse	Logan	•	14		•	-	E
Rollins	Jackson	•	41		•		Е
Salt Lick Pond 9	Braxton		15	•	•		Е
Seneca	Pocahontas	•	3		•	Р	Е
Sherwood*	Greenbrier		165		Р	Р	Е
Silcott Fork	Roane		23		•		NV
Sleepy Creek	Berkeley	•	205	•	•	Р	Е
South Mill Creek	Grant	•	48		•		Е
Spruce Knob*	Randolph	•	23		•	Р	Е
Stephens	Raleigh	•	300	•	Р	_	U*
Stonecoal	Lewis, Upshur		550 2.650	•	•	P	10*
Stonewall Jackson COE Summersville COE	Lewis		,	•	•	Р	U*
Summersville COE Summit*	Nicholas Greenbrier	•	2,700 43		•	Р	U* E
Sutton COE	Braxton	•	1,500	•	•	Р	U*
Teter Creek	Barbour	•	35		•	P	E
Thomas Park	Tucker		8	•	•	L	E
Tomlinson Run	Hancock		30	•	•	Р	Е
Tracy	Ritchie		11		•	L	Е
Trout Pond	Hardy		2		•	Р	NV
Tuckahoe	Greenbrier	•	40		•		Е
Turkey Run	Jackson	•	24	•	•		Е
Turkey Run	Marshall		15	•	•		Е
Tygart COE	Taylor	•	1,750	•	•	Р	U*
Tygart River Backwaters	Randolph	•	31	•	•		Е
Underwood Lake	Cabell	•	1				NV
Upper Cover Run	Hardy		6.5		•		E
Upper Deckers	Preston	•	16	•	•		10
Upper Mud	Lincoln	•	307				10
Warden	Clay	•	15 44		•		E
Warden Watoga	Hardy Pocahontas	•	11		•	Р	E
Westover Park	Monongalia	•	1.5			Ρ	NV
Whetstone	Marion		6	•	•		E
			23		•		
Wolf Run	Marshall						E

# Rules and Regulations Governing Public Use of West Virginia Fishing and Boating Access Sites

Article 1, Section 7, Chapter 20 of the Code of West Virginia, 1961 as amended, the following rules and regulations govern public use of all fishing and boating access sites administered by the Division of Natural Resources, Wildlife Resources Section.

# **REQUIREMENTS AND PROHIBITIONS:**

- Public boating and fishing access facilities shall be used solely for the purpose of launching and retrieving watercraft or fishing from the shore. No other use of access sites is allowed.
- After launching, vehicles shall be parked in available parking spaces.
- **3.** Any law enforcement officer acting under proper authority may prohibit an individual from launching a watercraft from any public boating and fishing access sites.
- 4. The following are prohibited at fishing and boating access sites:
  - Consumption of alcoholic beverages or possession of an open container of alcoholic beverages.
  - b. Swimming or bathing.
  - c. Camping.
  - d. Open fires.
  - e. Trash disposal except where trash receptacles are provided.
  - f. Discharge of firearms, fireworks and explosives.
  - g. Leaving unattended watercraft.
  - h. Commercial use except as authorized by the Director.
  - Parking of any vehicle or the mooring of any watercraft in such a manner as to obstruct any avenue of ingress or egress, except for the purpose of launching.

Any person violating any of these rules and regulations shall be punished in accordance with the provisions of Chapter 20 of the Code of West Virginia and such other laws as may be applicable.

It is the policy of the Division of Natural Resources to provide its facilities, accommodations, services and programs to all persons without regard to sex, race, age, religion, national origin or ancestry, disability or other protected group status. The Division of Natural Resources is an equal opportunity employer.

STATE OF West Virginia
DIVISION OF NATURAL RESOURCES

# FISHING FAVORITE WATERS

# **Bass**

# **HYBRID STRIPED BASS/STRIPED BASS**

Kanawha, Monongahela and Ohio rivers; Beech Fork, Bluestone, Mt. Storm and R.D. Bailey lakes.

#### **Favorite baits**

White jigs, silver spoons, shad imitation lures and live minnows.

#### LARGEMOUTH BASS

Beech Fork, Bluestone, Burnsville, Cheat, East Lynn, Elk Fork, O'Brien, R.D. Bailey, Stonewall Jackson and Sutton lakes; Ohio River; most farm ponds and state managed lakes.

#### **Favorite baits**

Minnows, night crawlers, crayfish, crankbaits, spinnerbaits, jigs, soft plastic and most top-water lures.

#### **SMALLMOUTH BASS**

Summersville and Tygart lakes. Cheat, Elk, Greenbrier, Guyandotte, New, South Branch of Potomac, Shenandoah, Tug Fork and Tygart rivers.

# Favorite tackle and baits

Spinning tackle of medium-light and ultra-light weight using spinners and other artificial lures resembling minnows, night crawlers, hellgrammites, crayfish, crankbaits, jigs, and numerous soft plastic and top-water baits.

#### WHITE BASS

Cheat and Tygart lakes; Ohio, Kanawha and Monongahela rivers.

#### **Favorite baits**

Jigs, crankbaits, spinners, streamers and live minnows.

# RIPARIAN AND SHORELINE HABITATS

Vegetation is an important component of habitats along West Virginia's streams and lakes. These riparian areas are crucial in the protection of aquatic habitats for fish and other organisms. Help protect West Virginia's waters by protecting riparian areas.

#### See the following links for more information:

www.dep.wv.gov/WWE/Programs/nonptsource water.epa.gov

# **Channel Catfish**

Beech Fork, Bluestone, Cheat, East Lynn, Burnsville, Stonecoal and Stonewall Jackson lakes; Kanawha, Monongahela, South Branch of the Potomac, and Ohio rivers. Most warmwater streams and state managed impoundments.

# **Favorite baits**

Minnows, night crawlers, chicken livers and other natural baits.

# **Crappie**

Bluestone, Burnsville, East Lynn, North Bend, R.D. Bailey, Stonewall Jackson, Sutton, Summersville, and Tygart lakes; Ohio River backwaters.

#### **Favorite baits**

Minnows, jigs and minnow-imitating lures.

# Musky

Burnsville, East Lynn, North Bend, Stonecoal, Stonewall Jackson and Woodrum lakes; Buckhannon, Elk (downstream of Sutton), Gauley, Hughes, Little Kanawha, Monongahela, Mud, New, Tygart and West Fork rivers; Dunkard, Middle Island, Mill and Sandy creeks.

#### Favorite tackle and baits

Bait casting reels using minnow imitating lures; glide baits and jerkbaits. Large spinners are also excellent choices.

# **Trout (Year-Round Waters)**

Blackwater, Cranberry, Elk above Webster Springs, Glade Creek of New River, South Branch of the Potomac near Franklin, North Fork of the South Branch, Shavers Fork of Cheat and Williams rivers.

# Walleye

Cheat, Jennings Randolph, Summersville, Stonecoal, and Tygart lakes; Elk, lower Gauley and New rivers; Kanawha, Monongahela and Ohio river dam tailwaters; and Stephens Lake.

#### **Favorite baits**

Live minnows, night crawlers, jigs, minnow-imitating crankbaits and spinners.

# **BOATING AND WATER SAFETY FISHING**

# **Boating Education Requirement**

Anglers using boats must obey boating laws. In West Virginia, anyone born on or after December 31, 1986, must successfully complete a NASBLA-approved Boating Education Course before operating a motorboat.

Contact a Natural Resources Police Officer for an available course near you. You can also take the online Boating Education Course available at WVdnr.gov. Click on boating under the Law Enforcement heading.

# **Personal Flotation Device (PFD)**

Most boating fatalities are the result of a boat capsizing or passenger falling overboard. Nearly 80 percent of those who died in boating accidents were NOT wearing a PFD.

If you are fishing from a vessel, West Virginia law requires that you have a PFD (life jacket) that is in good condition, properly sized and readily available for each person on board. Any child under the age of 13, including infants, must wear a PFD while the vessel is underway. Vessels 16 feet and over must have a throwable Type IV PFD ring or cushion on board that can be thrown to a person in the water in addition to the previously stated PFDs. Tygart and Stonewall Jackson lakes have a federal regulation requiring mandatory wearing of PFDs regardless of age on all vessels under 16 feet, including kayaks and paddleboards.

# **Courtesy on the Boat Ramp**

Boat ramp traffic jams can be prevented if everyone practices common courtesy at the ramp. Be sure you observe these simple courtesies.

- Prepare your vessel for launching or for the drive home well away from the ramp.
- Use at least two experienced people to launch and retrieve the vessel (one to drive the towing vehicle and one to operate the vessel).
- Never block a ramp with an unattended vessel or vehicle.
- Move the vessel away from the launch lane immediately after removing it from the trailer. Return briefly to pick up the vehicle driver once he or she has parked the vehicle and is back at the ramp.
- When retrieving, do not pull your vessel into a launch lane until
  the towing vehicle is at the ramp. The line is formed by vehicles
  with trailers, not by vessels in the water. Drop off the vehicle
  driver, and wait offshore and clear of the ramp until he or she
  arrives with the trailer.

Learn more about boating safety at www.register-ed.com or take an online course at WVdnr.gov.

# **Safe Boating Rules**

Boating accidents usually result from a collision with another boat or an object in the water such as rocks or pilings. A little boating knowledge, common sense and courtesy could prevent most accidents.

- Don't operate a boat under the influence of alcohol or drugs.
- Don't overload the boat.
- Don't sit on the edge of the boat.
- If you must stand up, do so carefully away from the sides.
- Drive at a safe speed.
- Use navigation lights at night.
- Keep a lookout for other boats and follow the rules of navigation.
- Always let someone know where you are going and when you plan to return.
- Don't fish during a thunderstorm.

Every vessel or watercraft must carry the proper safety equipment. A vessel means every description of watercraft, other than seaplane on the water, used or capable of being used as a means of transportation on water. Examples of watercraft include kayaks, canoes, inflatable pontoon boats and other vessels.

Check the weather conditions before you leave. Lightning, strong wind and high waves create hazardous conditions. If caught on a lake in a strong storm, put all fishing gear in the bottom of the boat, stay low in the boat and get off the water as soon as possible. In high waves, the best way to keep from capsizing is to steer the boat at a slight angle into the waves.

#### ALCOHOL AND DRUGS

Operating a boat under the influence of alcohol or drugs creates the same risks and carries the same penalties as DUI. Intoxication affects your balance, which is already challenged by being in a boat. It also affects your coordination, vision and thinking ability. Alcohol also causes you to lose body heat faster should you fall into the water, increasing the risk of hypothermia. A blood alcohol concentration of 0.08 or above qualifies as legally intoxicated.

# **COMMERCIAL RIVER TRAFFIC**

While boating on the major rivers of West Virginia, always be alert for large commercial vessels. Large vessels always have the right-of-way because of long stopping distances and blind spots around them. Also, turbulent water around the large vessel could capsize a small boat easily.

Stay out of danger zones and restricted areas around locks and dams.

# Person in the Water

Reach-Throw-Row-Go is a method of rescuing a person who is in trouble in water. If the person is close to you, REACH out with a long object such as an oar or tree limb to pull the person into shore or the boat.

If you can't reach the person, then THROW them a life-saving device. If possible, it should be tied to the end of a line so you can pull the person to you. An inflatable ball or foam cooler can be used if the proper device is not available.

If there is nothing to throw, ROW a boat to the person in trouble. The person should be pulled in over the stern, or back, of the boat if possible to prevent the boat from tipping over. If the boat has a motor, it must be shut off before you get to the person in the water.

GO (swim) to the person ONLY as a last resort and only if you have had life-saving training. People who are drowning often panic and injure or drown someone trying to rescue them.

# **Safety with Fishing Equipment**

Fishing hooks can be dangerous if not handled properly. Look behind you before you cast to make sure your hook will not be caught on a power line, a tree or a person. Do not leave fishing tackle lying loose on the ground. Someone can trip on it and fall or step on a hook.

# **Hypothermia**

Hypothermia is a condition in which your body loses heat faster than it can produce it. Without treatment, your life is in danger. Exposure to the cold along with wind, wetness and exhaustion causes hypothermia. A common misconception is that the air or water temperature must be below freezing before you can become hypothermic. Actually, many cases of hypothermia develop in air temperatures between 30 and 50 degrees. And because water takes away body heat 25 times faster than air of the same temperature, any water colder than 70 degrees can cause hypothermia.

Symptoms of hypothermia include uncontrollable shivering, fumbling hands, slow speech, confusion and exhaustion. To treat hypothermia, get the victim out of the cold, give warm drinks, keep the person awake, remove all wet clothing and get the victim into dry clothes.

# **Fishing in Cold Weather**

To stay warm, wear several layers of clothing. Air trapped between the layers serves as insulation. A wool hat prevents heat loss from your head. Fishing is difficult with most gloves, but lightweight rubber gloves, gloves without fingertips, and gloves that have a flap to expose your fingers allow greater manual dexterity.

# Ice fishing

West Virginia doesn't possess numerous ice fishing opportunities and in some ways, that makes the sport a little riskier. Anglers may be tempted to venture out on a frozen lake or river before checking the thickness of the ice. Ice should be at least four inches thick before it is considered safe. Due to variations in ice thickness on a waterbody, extreme caution should be exercised.

# **Wading**

There are several rules you should follow for safe wading.

- Wade with a fishing buddy.
- Wear your PFD.
- Find out whether the bottom is rocky or muddy.
- Shuffle your feet or probe with a stick along the bottom to avoid holes.
- Study how swiftly the water is moving.
- Wear appropriate footwear (considering water temperature and bottom substrate).

# **OUTDOOR FUN IN WEST VIRGINIA**

# **GET INVOLVED.**

**State Conservation Camp** – June annually wvconservationcamp.com

**Junior Conservation Camp** – June annually dep.wv.gov/environmental-advocate/YEP/Pages/YouthConservationCamp.aspx

Free Fishing Days - June 12-13, 2021

**Trout Unlimited Trout in the Classroom Program** www.tu.org/TIC

NRA Youth Shooting Events explore.nra.org/interests/youth-interests/

**Bass Federation Youth Events** bassfederation.com/tbf-youth/

Centershot Ministries centershot.org/

Species	Yr.	Length (inches)	Weight (pounds)	Location	Angler
BASS					
Largemouth	2001	25.75	9.62	Dog Run Lake	Eli Gain
Largemouth	1994	24.8	12.28	Pond - Grant Co.	David W. Heeter
Smallmouth	1976	25.5	7.5	New River	Franklin J. Elliott
	1971	24.25	9.75	South Branch	David Lindsay
Rock	1964	13.8	1.75	Big Sandy Creek	Warren Ryan
Spotted	2000	19.0	4.77	R. D. Bailey Lake	Kevin Dameron
Chuin - d	1988	19.0	3.82	R. D. Bailey Lake	Leonard Blankenship
Striped	2010	47.16	45.70	Bluestone Lake	James Brooks
Hybrid Striped	2000 1985	32.1 31.5	14.0 16.75	Kanawha River Kanawha River	Frankie Harris Robert Honaker
White	1985	20.0	4.56	New River	Louis Puskas
Wille	1986	11.7	2.75	Pond - Randolph Co.	Mark Allen Lewis
BLUEGILL	1964	13.75	2.25	Pond - Fayette Co.	Dennis Criss
	1994	32.25	7.54	Pond - Berkeley Co.	Donald E. Newcomb, III
BOWFIN	2006	28.43	9.25	Ohio River backwater	Matt Stender
BUFFALO	1976	41.0	38.0	Little Kanawha River	Hobert Null
CARP					
	1998	39.3	47.0	Farm Pond - Preston Co.	Gary Johnson
Common	1988	41.0	41.5	Stonecoal Lake	Charles J. Cook
_	2005	50.75	71.69	Warden Lake	William R. Taucher
Grass	2020	54.75	67.4	Warden Lake - Hardy Co.	John Miller
CATFISH					
-	2020	49.84	58.38	Ohio River	Justin Conner
Blue	2016	44.88	59.74	Ohio River	Mark Blauvelt
Bullhead	1977	22.75	6.1	Tygart Lake Headwaters	Gary R. Freeman
Channel	2005	40.3	33.42	Patterson Creek	Michael Sears
Flathead	1956	52.0	70.0	Little Kanawha River	L. L. McClung
CHAIN	2001	27.75	6.19	Tuckahoe Lake	Steven Demma
PICKEREL	2019	27.87	4.0	Upper Deckers Lake	Matt Born
CRAPPIE	1971	19.75	4.05	Meathouse Fork	Leonard Edgell
EEL	1983	44.25	6.27	Elk River	Steve Woods
	1977	44.0	7.25	Bunker Hill Quarry	Arlie R. Ruble
FALLFISH	1970	21.25	3.5	North Fork of So. Branch	James Blackwell
FRESHWATER	1989	35.5	27.0	South Fork of Hughes	Charles Mickel Lott
DRUM	1954	37.0	25.0	Little Kanawha River	Bill Dawkins
GAR					
	2006	52.25	16.42	Kanawha River	Shelby Searls
Longnose	2012	52.25	15.0	Ohio River	Mark A. Foster
	1993	50.5	19.08	Kanawha River	Michael Shan Casey
GOLDEYE	1983	18.5	3.0	Ohio River	Delbert McWilliams
MUSKELLUNGE	2017	53.5	34.58	Little Kanawha River	Joe Wilfong
HOURELLONGE	1997	50.37	49.75	Stonecoal Lake	Anna Marsh
NORTHERN PIKE	1989	42.6	22.06	Dog Run Lake	Boyd O. Pratt, Sr.
SAUGER	1985	23.0	4.75	Ohio River	Steve Powell
0,100211	2012	22.50	5.06	Ohio River	David L. Vance
SAUGEYE	2006	27.68	8.73	East Lynn Lake	Everett Chapman
SKIPJACK	2013	19.21	2.64	Ohio River	Zachary Hankins
TIGER MUSKY	1994	49.25	36.5	Mountwood Lake	Clyde E. Beckett
TROUT					
5 -	2004	22.25	7.64	Shavers Fork	Gary M. Chapman
Brook	1981	23.5	4.78	Lost River	Jack E. Foltz
Brown	1968	32.0	16.0	South Branch	Paul Barker
Coldon Dainh	1998	26.4	9.31	Brushy Fork Lake	Danny Crider
Golden Rainbow	1987	27.5	8.63	Stonecoal Lake	Gerald Estep
Rainbow	2014	33.11	19.40	Pond - Berkeley Co.	Eric Files, Sr.
Tiger	2011	28.7	10.65	Krodel Lake	Mike Connolly
WALLEYE	2004	30.87	18.97	Elk River	Jerry Rose
***	1976	35.0	15.0	Kanawha Falls	Fred Cline
YELLOW	2018	14.5	2.04	Summersville Lake	Clinton Mills
PERCH	2010	15.44	1.20	Summersville Lake	Craig Hollandsworth

# Reporting Procedures

A record of the largest fish of each species legally taken with rod and reel by a licensed angler in West Virginia waters is maintained by the Division of Natural Resources. Certificates of accomplishment are awarded for each record holder.

Anglers landing a potential state record fish should report the catch as soon as possible to the district fisheries biologist in the closest DNR district office. Please follow these guidelines to ensure accuracy of reporting.

- Name, address and telephone number of angler.
- Species of fish, where, when and how caught.
- Total length of fish measured from tip
  of snout to end of tail. Lay fish on top of
  ruler on a flat surface. Close the mouth
  of the fish and squeeze the tail fin
  lobes together. Do not measure along
  the curvature of the fish's body. See
  Measuring a Fish on page 30.
- Fish must be weighed on a scale certified by the West Virginia Division of Labor.
- Signatures and telephone numbers of two persons who witnessed the length and weight measurements.
- A DNR fisheries biologist must verify the species, length and weight of the fish.
- A photograph of the fish is desirable.

If a DNR biologist is not immediately available, wrap the fish in plastic wrap and freeze it. Contact the local DNR biologist as soon as possible.

# TROPHY FISH CITATION PROGRAM

The trophy fish citation program was initiated to recognize outstanding fishing achievement. The color fish illustrations on the citations are reproductions of original paintings by artist Duane Raver. Applications to register a trophy fish can be obtained from any license agent, Wildlife Resources office or WVdnr.gov.

#### REPORTING PROCEDURES

- Fish must be legally caught with rod and reel by a licensed angler in West Virginia.
- Carp legally taken by bow and meeting minimum size requirements qualify for a trophy fish citation.
- Fish must meet or exceed the minimum length.
- Fish must be measured in the presence of a witness who
  must sign the application form. If no witness is available,
  the fish must be measured and a photograph must
  accompany the application. Measure total length of fish
  to nearest 1/8 inch from tip of snout to end of tail. See
  Measuring a Fish on page 30.
- A clear side view photograph of the fish is desirable.
- Nonresidents and residents are eligible for trophy fish citations.
- Applications must be submitted within 60 days of the date of catch.
- Mail to: DNR Wildlife Resources 324 4th Avenue South Charleston, WV 25303

Minimum Sizes				
TROUT		CATFISH		
Brook	15 in.	Blue	35 in.	
Brown	21 in.	Bullhead	16 in.	
Rainbow	21 in.	Channel	25 in.	
Golden Rainbow	21 in.	Flathead	35 in.	
BASS		CRAPPIE	15 in.	
Largemouth	21 in.	SUNFISH	10 in.	
Smallmouth	20 in.	CHAIN PICKEREL	20 in.	
Spotted	14 in.	NORTHERN PIKE	32 in.	
Rock	10 in.	WALLEYE	28 in.	
Striped	30 in.	SAUGER	17 in.	
Hybrid Striped	24 in.	YELLOW PERCH	13 in.	
White	15 in.	FRESHWATER DRUM	22 in.	
MUSKELLUNGE	45 in.	FALLFISH	18 in.	
TIGER MUSKY	40 in.	COMMON CARP	31 in.	

# **Aquatic Invasive Species**

Aquatic invasive species are an ever-increasing threat to aquatic ecosystems across the country and in West Virginia waters. Species such as Asian carp, northern snakehead, rusty crayfish, zebra mussels, didymo and hydrilla have had impacts on and are threatening native fishes of not only West Virginia waters but the Great Lakes, and Ohio and Mississippi River basins. Recreational impacts and economic costs associated with invasive species can be substantial if invasive species do become a problem. Informing anglers of these threats and how they can help are our best and first line of defense to guard against invasive species.

# What anglers can do:

- **NEVER** move fish from one body of water to another.
- Drain live wells thoroughly before leaving an access area.
- Allow all equipment to dry completely before moving between waterbodies.
- Dispose of ALL unwanted bait into a trash receptacle; do not release bait into lakes or streams.
- Do not release aquarium fish into West Virginia's waters.
- Report sightings. Take a picture, note the location and report new sightings to ais@wv.gov or WVdnr.gov.

By following these simple steps, anglers can help ensure West Virginia's good fishing for future generations. For more information on aquatic invasive species, please visit: WVdnr.gov/Fishing/Invasive\_Species.shtm

Anglers are reminded that it is unlawful to release any fish or aquatic organism, alive or dead, or any part, nest or egg thereof into public waters of this State except as permitted by a stocking permit authorized by the Director of the Division of Natural Resources.

#### **ASIAN CARP**

Some species of Asian carp (bighead and silver carp) pose a particularly serious threat to West Virginia waters. Native to Asia, they were introduced to the United States in the 1970s for use in the aquaculture industry and have since escaped into the Mississippi River basin. Due to their large size, voracious appetite, and reproductive capabilities, they are regarded as highly invasive and have been expanding their range up the Mississippi and Ohio river basins at an alarming rate. Asian carp eat plankton, which puts them in direct competition with native mussels, other filter feeders such as Paddlefish and Smallmouth Buffalo and other forage fishes such as Gizzard shad and Emerald shiner. Nearly all of our native fish species feed on plankton at some point in their lifecycle, thus there is potential for adverse effects of Asian carp on all fishes. In states where they have become established, Asian carp can comprise up to 90 percent of the fish community.

# REPORT INVASIVE SPECIES SIGHTINGS

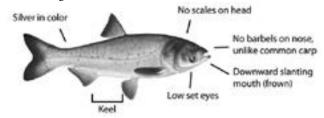
Think you've seen an Asian carp or snakehead? Please report all sightings to: ais@wv.gov or WVdnr.gov.

# **Aquatic Invasive Species**

# **ASIAN CARP CONTINUED**

# Learn to identify bighead and silver carp:

- Low set eyes, below midline of body
- Large, upturned mouth lacking barbels
- Silver in color with small scales
- Keel along the abdomen





# **NORTHERN SNAKEHEAD**

The Northern snakehead is a species of predatory fish native to southeast Asia. Snakeheads were introduced to the United States for the aquarium trade and sold to live food markets and have since been introduced to public waterways. Northern snakeheads are voracious predators preying on and competing with native fishes for forage. They are known to reduce forage availability in some waters. Snakeheads are also facultative air breathers meaning they can breathe air when oxygen levels in the water are low allowing them to survive in stressful conditions, where a native species may not. Currently, there have been no live reports of northern snakeheads in West Virginia waters, but they are present in the Potomac drainage, so it is important to continue to be vigilant and monitor their expansion.

# Learn to identify a northern snakehead:

- Body somewhat elongated with flattened head
- Dark, irregular blotches along their sides
- Long dorsal and anal fins
- Pelvic fins located beneath the pectorals
- No spot at base of tail





# PROTECT WEST VIRGINIA WATERS

**DO NOT DUMP BAIT** into the waters of West Virginia. This will further protect our streams, rivers and lakes from invasive species.

# How to Properly Disinfect Recreational Equipment

#### **DISINFECTION PROCEDURES**

Disinfect boats and personal watercraft prior to moving to another waterbody, watershed, or upstream site.

There are a number of disinfection techniques that will kill most aquatic invasive species and fish and wildlife pathogens, including whirling disease and Didymo. Solutions of bleach or dishwashing detergent product are suggested as they provide the best combination of availability, cost and effectiveness against these species. It is recommended that all disinfected equipment be rinsed on dry land, away from state waters. It is preferable to drain used solutions into treated wastewater (e.g. sinks, tubs, etc.)

#### SUGGESTED TECHNIQUES

# Non-absorbent items (boats, canoes, rubber waders, etc.)

- Dishwashing Detergent: soak and scrub for at least one minute with a 5 percent solution.
- **Bleach:** soak or spray all surfaces for a least one minute in a 2 percent solution of household bleach.
- Hot Water: soak for at least one minute in very hot water (above 140°F hotter than most tap water) or for 20 minutes in water kept at 120°F (hot tap water, uncomfortable to touch).
- Drying: Drying will kill most aquatic pathogens, but slightly
  moist environments will support some organisms for months.
   This approach should only be used for gear that can be left in the
  sun for extended periods of time.
- Freeze: Place item in freezer until solid.

# Absorbent items (felt-soled waders, clothing, wetsuits, sandals, etc.)

- These items require longer soaking times to allow thorough penetration into the materials. The thicker and denser the material, the longer it will require for adequate disinfection.
- Bleach solutions are not recommended for absorbent materials.
- **Hot Water:** Soak items for at least 40 minutes in very hot water kept above 140°F (hotter than most tap water).
- **Dishwashing Detergent and Hot Water:** soak for 30 minutes in a hot 5 percent detergent/water solution kept above 120°F.

# **Health Benefits of Eating Fish**

Fish are nutritious and good to eat. When properly prepared, fish provide numerous health benefits, especially for the heart. The American Heart Association recommends eating two to three fish meals each week.

#### THE BENEFITS OF EATING FISH INCLUDE:

- Fish offer high-quality protein with fewer calories than a similarsized portion of meat. Example: Both catfish and ground beef are about 18 percent protein. But, for an 8-ounce meal, the catfish will have only about 232 calories, while the regular ground beef will have about 640 calories.
- Fish are low in sodium and are good sources of potassium, vitamins and other minerals.
- Fish are generally low in cholesterol and saturated fats, which have been associated with high blood pressure and heart disease.
- While the benefits of fish on nutrition are still being studied, much of the current research is focused on various kinds of beneficial fats in fish, particularly a kind of omega-3 fatty acids which are in some fish and fish oils. Some studies have indicated that eating these fatty acids have favorable effects on health conditions such as reducing blood cholesterol levels and high blood pressure and hardening of the arteries.

# **Keeping and Cleaning Fresh Fish**

# **KEEPING YOUR CATCH FRESH**

The two best ways of keeping fish fresh on a fishing trip are to keep them alive or chill them. Since keeping fish alive is not always possible, a practical solution to the problem is an ice chest. Keep the drain open on the chest, because dead fish left in water will soon lose their flavor.

Although not as effective as an ice cooler, fish stringers are often used out of necessity, especially when wade fishing.

# **CLEANING**

The fresher the fish, the easier it is to clean. Do not freeze the fish whole or put the job off until the skin is dry and brittle. Scaling the fish can be done in a variety of ways. Fish scalers, which can be purchased from most tackle shops, do an adequate job.

When skinning catfish, drive a nail through the head into a board, with the fish's belly down. Cut completely through the skin around the back of the head and pull the skin off with pliers. Then, remove the head and entrails. Larger catfish are best filleted after they have been skinned and huge ones may be staked – leaving the backbone in and cutting crosswise in one-inch steaks.

For frying small panfish such as bluegill or crappie whole in a skillet, make a cut down each side of the dorsal and anal fins, then pull the fins out by the "roots." After scaling, make a diagonal cut through the fish, thus removing the head, entrails and rib cage in one operation. Leave the tails on. When fried crisp, they make delicious "crunchies."

# **Fish Consumption Advisories**

The West Virginia Fish Consumption Advisories are presented in the following pages. These recommendations are intended to allow you to receive the nutritional benefits from eating fish while keeping the level of contaminants from fish at levels in your body where health problems are not likely. Fish advisories are not intended to discourage you from eating fish, but should be used as a guide to eating fish in the proper amounts so as not to adversely impact your health. You can reduce your risks by eating fish less likely to contain contaminants, cleaning and cooking them properly, and eating portions that correspond to your body weight.

## **CONTAMINANTS IN FISH**

Some fish take in contaminants (PCBs, for example) from the water they live in and the food they eat. These contaminants build up in the fish over time. Eating contaminated fish can result in a buildup of these chemicals in your body, so it is important to keep your exposure as low as possible. The meal advisory on the following pages is intended to protect people, especially pregnant and nursing women, women who may become pregnant in the next few years, and small children from potential health problems from eating contaminants in fish.

The Statewide Consumption Advisories listed on the following pages are based on analysis of fish collected from waters across the state. Mercury levels drive the majority of the consumption advisories, with PCBs being much less widespread. Selenium has been measured from certain waters at low levels that do not require consumption restrictions beyond those in place for other contaminants.

# Which fish are less likely to contain contaminants?

Some fish such as sunfish, crappie and trout eat insects and other aquatic life and are less likely to contain contaminants at levels that might affect your health. If you eat walleye, bass, and other predatory fish, eat the smaller, younger fish that are less likely to contain contaminants. Eat fewer fish like carp and catfish, which feed on the bottom of lakes and rivers and are more likely to contain contaminants.

# How should I prepare and cook fish to reduce the amount of contaminants in the fish?

PCBs and Dioxin are contaminants that usually build up in a fish's fat deposits and just underneath the skin. By removing the skin and fat before cooking, you can reduce the levels of these chemicals. Mercury and Selenium collect in the fish's muscle and cannot be reduced by cleaning and cooking methods.

# To reduce PCBs and Dioxin contaminants:

- Fillet fish and throw away the fat, skin and internal organs (where contaminants are most likely to accumulate) before you cook them. Fat is concentrated on the belly, the middle of the back, the line along the sides, and under the skin.
- Cooking does not destroy the contaminants, but heat from cooking melts some of the fat and allows some of the contaminated fat to drain away. Broil, grill or bake the trimmed, skinned fish on a rack so the fat drips away. Throw away the fat that comes from cooking fish.

# 2021 WV STATEWIDE CONSUMPTION ADVISORIES FISH

Water Body	Species	Limit your fish meals to:	Contaminants
	White Bass	1 meal a month	
	Black Bass (largemouth, smallmouth, spotted)		Mercury PCBs (Polychlorinated Biphenyls)
	Channel Catfish greater than 17"		
ALL WATERS IN	Flathead Catfish	2 meals a month	
WEST VIRGINIA	Hybrid Striped Bass		
except where listed in the Specific Consumption Advisories	Walleye, Sauger and Saugeye		
on pages 30-31.	Rock Bass		
	Channel Catfish less than 17"	1 meal a week	
	All Suckers	Tilledi a week	
	All Other Species		
	Rainbow Trout	No Limit	

**NOTE:** Contaminant-Meal limits are determined by the chemical with an asterisk if there is more than one contaminant. Other chemicals, such as dioxin, (Hg) methyl mercury may have an advisory at a less restrictive level.

# **How to Use this Advisory**

Follow the advice presented in this brochure, noting the differences between the General Advisories for all West Virginia waters on this page and the Specific Advisories on pages 30-31. Find the meal advice for the fish you've caught. "Do Not Eat" means no one should eat those fish because of very high contamination. The other groups ("One Meal a Week," "Two Meals a Month," "One Meal a Month," and "Six Meals a Year") are advice for how often to eat a fish meal. The size of the fish meal depends on your body weight. To adjust serving sizes, follow the advice in the meal size table.

Women of childbearing age, children and people who regularly eat fish are particularly susceptible to contaminants that build up over time. If you fall into one of these categories, you should be especially careful to follow the meal sizes and space fish meals out according to the advisory tables.

Your body can get rid of some contaminants over time. Spacing the meals out helps prevent the contaminants from building up to harmful levels in the body. For example, if the fish you eat is in the "One Meal a Month Group," wait a month before eating another meal of fish from any restricted category. Occasionally eating fish in quantities slightly greater than the advisories recommend, such as during an annual fishing vacation, should not present a health hazard.

**Disclaimer:** Advisories are based on fish tissue gathered for specific fish species in specific streams or lakes. Fish move throughout the year and may travel many miles in one day. Unless there are man-made or natural barriers, fish carrying contaminants may move into upstream or downstream reaches, or into tributaries. Therefore, it is recommended to be aware of potential fish movement in the fish consumption advisories on pages 29-31.

Meal S	Sizes
A person weighing between	should eat no more than this amount per meal
POUNDS	OUNCES OF PRECOOKED FISH
20 or less	1
21-35	1.5
36-50	2
51-70	3
71-90	4
91-110	5
111-130	6
131-150	7
151 and over	8
5 1 11 17 6	1 15 1 1 1 1

Remember that 3 ounces of precooked fish is about the size of the palm of your hand or a deck of cards

Remember that 1.5 ounces of precooked fish is about one-half the size of the palm of your hand or one-half the size of a deck of cards

# FOR ADDITIONAL INFORMATION

The advisory listing was current at the time this summary went to press. Other fish consumption advisories may have been issued or lifted since that time. Notice of such actions is released to the public through press releases. For further information or the most current advice contact:

WVDHHR: (304) 558-2981

Interactive map at node2.wvdhhr.org/scales/client/index.html

WVDNR: (304) 558-2771 • WVdnr.gov

WVDEP: (304) 926-0495 • www.dep.wv.gov

USEPA: www.epa.gov/fish-tech

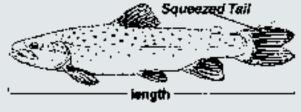
# FISH 2021 WV SPECIFIC CONSUMPTION ADVISORIES

Water Body	Species	Limit your fish meals to:	Contaminant(s)
BLUESTONE RIVER	Carp	1 meal a month	PCBs (Polychlorinated Biphenyls)
KANAWHA RIVER	Carp		_,
Downstream of I-64 bridge in Dunbar down to Winfield Lock and Dam including all backwaters,	Channel Catfish, all sizes	Do not eat	Dioxin* Mercury
Armour Creek, Heizer Creek, Manila Creek, lower two miles	Suckers		PCBs (Polychlorinated Biphenyls)
Pocatalico River, Coal River mouth to Lower Falls	All other species	1 meal a month	- Diplicityis)
LITTLE KANAWHA from mouth upstream to Wells Lock HUGHES RIVER from mouth upstream to North and South forks	Sauger	1 meal a month	Mercury
R. D. BAILEY LAKE	Channel Catfish greater than 17 inches	1 meal a month	PCBs (Polychlorinated Biphenyls)
SHENANDOAH RIVER	Carp	Do not eat	Mercury PCBs (Polychlorinated Biphenyls)*
	Smallmouth Bass	1 meal a month	Mercury
CHMMEDSVILLELAVE	Flathead Catfish, all sizes	1 meal a month	Mercury
SUMMERSVILLE LAKE	Walleye	1 meal a month	Mercury
SUTTON LAKE	Black Bass, greater than 12 inches	1 meal a month	Mercury
MOUNT STORM LAKE	Striped Bass	1 meal a month	PCBs (Polychlorinated Biphenyls)

**NOTE:** Contaminant-Meal limits are determined by the chemical with an asterisk if there is more than one contaminant. Other chemicals, such as dioxin, (Hg) methyl mercury may have an advisory at a less restrictive level.

# **MEASURING A FISH**

- 1. Lay the fish on top of a ruler on a flat surface.
- 2. Close the mouth of the fish and squeeze the tail fin lobes together.
- **3.** Measure all fish from the tip of the snout to the tip of the tail. Do not measure along the curvature of the fish's body.



# 2021 OHIO RIVER CONSUMPTION ADVISORIES FISH

The protocol used to determine Ohio River fish consumption advisories (ORFCAP) is the product of the efforts of a multi-agency workgroup consisting of representatives from the six main stem states (Illinois, Indiana, Kentucky, Ohio, Pennsylvania, West Virginia) as well as the U.S. EPA and the Ohio River Valley Water Sanitation Commission (ORSANCO) to develop consistent fish advisories along the Ohio River main stem. The online Ohio River advisory is available at: http://216.68.102.178/comm/fishconsumption/default.asp. Please refer to the website for recent updates.

Ohio River Segment	Species	Limit your fish meals to:	Contaminant(s)
	Channel Catfish 18 inches and greater	Do not eat	
	Channel Catfish less than 18 inches Common Carp Hybrid Striped Bass White Bass	6 meals a year	
PENNSYLVANIA BORDER (East Liverpool) to BELLEVILLE LOCK (Brooke, Hancock, Marshall, Ohio, Pleasants, Tyler, Wetzel and Wood counties)  Flathead Catfish Freshwater Drum Largemouth Bass Sauger Saugeye Smallmouth Bass Smallmouth Buffalo Spotted Bass All Suckers Walleye	1 meal a month	PCBs (Polychlorinated Biphenyls)	
	Channel Catfish 18 inches and greater Hybrid Striped Bass Striped Bass	6 meals a year	
BELLEVILLE LOCK to the KENTUCKY BORDER (Jackson, Mason, Cabell and Wayne counties)	Channel Catfish less than 18 inches Common Carp Flathead Catfish Freshwater Drum Largemouth Bass Smallmouth Bass Spotted Bass All Suckers White Bass	1 meal a month	PCBs (Polychlorinated Biphenyls)

**NOTE:** Contaminant-Meal limits are determined by the chemical with an asterisk if there is more than one contaminant. Other chemicals, such as dioxin, (Hg) methyl mercury may have an advisory at a less restrictive level.

Fishing and Hunting Licenses are good for the calendar year. You must purchase new licenses at the beginning of each year. All licensed anglers must carry a valid form of identification while fishing.

# **Resident Licenses**

Conservation Stamp(Class CS):
Hunting and Trapping (Class A): \$19.00
Fishing (Class B): \$19.00
Sportsman Hunting/Fishing/Trapping (Class X):\$35.00 for ages 18 through 64
NEW Sportsman Hunting/Fishing/Trapping Plus (Class XP): \$45.00 Annual license that also includes the trout stamp
NEW Sportsman Hunting/Fishing/Trapping 3-year (Class X3): \$105.00 A three-year Sportsman license
NEW Sportsman Hunting/Fishing/Trapping Plus 3-year (Class XP3): \$135.00 A three-year Sportsman license that also includes the trout stamp
Five-day Fishing (Class L): \$8.00
Junior Sportsman Hunting/Fishing/Trapping (Class XJ):\$16.00 for ages 15 through 17
Trout Fishing Stamp (Class O): \$10.00  Required of licensed anglers fishing for trout, except holders of Class XS license
Apprentice Junior Hunting/Trapping/ Fishing (Class AHJ): \$16.00 for ages 15-17, includes privileges of Class XJ

# **Nonresident Licenses**

Nome Statement Electrises	
Conservation/Law Enforcement Stamp (Class CS/LE):\$13.0 Required for all licensed anglers	)
Fishing (Class F): \$37.0	0
One Day Fishing (Class LL): \$3.0	0
Junior Sportsman Hunting/Fishing/ Trapping (Class XXJ):\$16.0 for ages 8 through 17 (not required for fishing under age 15)	0
National Forest Hunting/Trapping/Fishing (Class I):\$2.0  Required of licensed anglers except for holders of Class XXJ	)
Trout Fishing Stamp (Class OO): \$16.0 Required of licensed anglers fishing for trout	0
Apprentice Junior Hunting/Trapping/ Fishing (Class AAHJ): \$16.0 For ages 15-17, includes privileges of Class XXJ	0

# Resident and Nonresident Licenses

Special Hunting and Fishing License for Persons		
with a Life-threatening Condition (Class DT):F	REE	
Issued for ages 20 or less. Requires no additional		
licenses or stamps.		

# **Lifetime Licenses**

Resident lifetime hunting, trapping and fishing licenses serve in lieu of the equivalent annual license; applications are available at DNR offices, license agents and online at www.wvhunt.com. Seniors who previously have made a resident purchase through a license agent or at a DNR office may buy a senior lifetime license online at **WVhunt.com**. Non-resident, full-time students of any West Virginia college or university are eligible to purchase lifetime licenses.

Combination Hunting, Trapping and Fishing (Class AB-L)*:	\$805
Combination Hunting, Trapping and Fishing - Infant (Class AB-L-I)*:  Must be purchased before age 2.***	\$402
Senior Hunting, Trapping and Fishing (Class XS)*:	\$25.
Required for anglers who turn 65 on or after January 1,	, 2012.
Fishing (Class B-L)*:	\$552.
Fishing - Infant (Class B-L-I)*:	\$276.
Trout Fishing (Class O-L)**:	\$230.
<b>Trout Fishing - Infant (Class O-L-I)**:</b> Must be purchased before age 2.***	\$115.
* Concernation Stamp not required	

- \* Conservation Stamp not required.
- \*\* Valid only when accompanied by a Class B, AB-L, I, B-L, B-L-I, X, or XJ license.
- \*\*\* A West Virginia resident child under 12 years of age and who has been legally adopted is eligible for an infant lifetime license provided that the license is purchased within two years of the adoption order or decree.

# **PURCHASING A LICENSE**

# Licenses may be obtained as follows:

- At more than 160 retail agent locations throughout the state and designated county clerks offices. (\$3 issuing fee for first purchase and \$1 for subsequent purchases.)
- 2. www.wvfish.com (Official DNR Web site – \$2 fee per transaction.)
- **3.** Directly from the Hunting and Fishing License Unit by phoning (304) 558-2758. (\$2 fee per transaction.)

# For additional information please contact:

# **Hunting and Fishing License Unit**

West Virginia Division of Natural Resources 324 4th Avenue • South Charleston, West Virginia 25303 (304) 558-2758 • wvdnrcustomerservice@wv.gov

# **Trout Stamp Requirements**

Lifetime license holders who turned 65 after December 31, 2011, must purchase a trout stamp or the Senior Lifetime License which includes that privilege.

# INDIVIDUALS IN THE FOLLOWING GROUPS DO NOT NEED A TROUT STAMP:

- residents who turned 65 years of age before January 1, 2012
- resident and nonresident youth under 15 years of age
- residents who are disabled veterans receiving 100% permanent service-connected disability, or those who are former POWs

# Fishing License NOT Required for

- Residents who are totally blind. A physician's statement or certificate must be carried while fishing.
- Residents who turned 65 years of age before 1/1/12. A WV driver's license or WV photo ID card issued by the Division of Motor Vehicles shall be carried while fishing.
- Nonresidents or residents under 15 years of age.
- Residents on active duty in the U. S. armed forces while on military leave. Leave number shall be carried while fishing.
- Resident landowners or their resident children, resident parents, or bona fide resident tenants of such land may fish on their own land during open seasons in accordance with the laws and regulations applying to such fishing.
- Residents honorably discharged from the U. S. armed forces
  receiving total permanent service-connected disability benefits
  or former prisoners of war as determined by the Veterans
  Administration or resident disabled veterans who qualify under
  West Virginia Code 17A-10-8 and are exempted from payment of
  any motor vehicle registration fee by the Commissioner of Motor
  Vehicles. Such persons must carry a card issued by the DNR.
- Residents or in-patients of any state mental hospital, health
  or benevolent institution. Such persons must be under proper
  supervision and carry a written statement or certificate signed by
  the superintendent of the institution or facility.
- Developmentally disabled residents. A DDFL card issued by the DNR must be carried while fishing. A trout stamp is not needed to fish for trout.

The WVDNR has the authority under Federal Welfare Reform Legislation (Title 42 of the U.S. Code Section 666 (a) (13) to collect the Social Security Number from an applicant for a recreational license such as a fishing and hunting license. This facilitates collection of child support payments. States failing to collect a SSN could face loss of federal welfare funds. The DNR takes every precaution including encryption and masking to protect your SSN.

# **DEFINITION OF RESIDENT**

A person who has been a domiciled resident continuously in West Virginia for 30 consecutive days or more immediately prior to the date of application for a license or permit. This includes members of the U.S. armed forces stationed outside the state who were West Virginia residents at the time of entry into the service and any full-time student of a college or university of this state. Non-resident, full-time students of any West Virginia college or university are eligible to purchase lifetime licenses.

# **Violations**

# POINT SYSTEM FOR FISHING VIOLATIONS

Persons making false application for a license will have their license privileges suspended for one year.

# Points assigned for other fishing violations:

10 points for use of explosives or poison material in taking fish

6 points for taking fish by illegal method, exceeding daily creel limit, and using bait in a restricted area

4 points for all other violations

When a violator accumulates 10 or more fishing or hunting points combined, his/her license(s) will be revoked for a period of two years.

Points will be removed on their second anniversary or upon restoration of the license(s). License revocations may be made for cause, pursuant to statutory authority, or through an accumulation of points. Not all instances leading to revocation are listed herein. For more information, please see the W.Va. Code and the State Code of State Rules.

# REPORTING BOATING, FISHING AND HUNTING LAW VIOLATIONS:

In progress dial 911

Not in progress call your DNR District Law Enforcement Office

during normal operating hours or report online at WVdnr.gov/LEnforce/Poachers.shtm

- Observe and write down all of the information concerning the violation.
- Don't confront violator.
- Contact a local Natural Resources Police Officer or county communication center as soon as possible.
- Become involved in protecting your sport, be willing to testify in court.
- Report by text at 844-I-TIP-DNR (484-7367) or on Facebook.com/DNRpolice.

#### Stream Pollution or Fish Kills:

Call 1-800-642-3074.

# **Game Fish**

**Defined:** all trout (Brook, Brown, Rainbow, Golden Rainbow), black bass (Largemouth, Smallmouth, Spotted), Chain Pickerel, Muskellunge, Northern Pike, Tiger Musky, Striped Bass, White Bass, Hybrid Striped Bass, Walleye, Sauger, Rock Bass, White Crappie, Black Crappie, Bluegill, all sunfish species, Channel Catfish, Flathead Catfish, Blue Catfish and all game fish hybrids.

\*\*Paintings by Duane Raver\*\*

