2021 REGULATION INFORMATION Effective: April 1, 2021 through March 31, 2022

Inside:

Illinois

- Current fishing regulations
- Places to fish
- Current state records
- Angler Alerts!

- Aquatic nuisance species
- Illinois fish and your health
- Catchable trout program
- Free Fishing Days



Division of Fisheries 🛖 www.dnr.illinois.gov 🛖 www.ifishillinois.org

Message from the Director



Thank you for your interest in fishing in Illinois and for reviewing this 2021 edition of the *Illinois Fishing Information* guide. This booklet is an excellent resource for details on the best places to fish in Illinois, along with the rules and regulations in place for the 2021 season.

During the last year, as we all dealt with the many challenges of the coronavirus pandemic, we saw an increase in interest in spending time outdoors in Illinois, including new and renewed interest in fishing.

Our Division of Fisheries staff prepared this 2021 *Illinois Fishing Information* guide to provide an updated summary of statewide fishing regulations, as well as details on important site-specific regulations organized by the body of water or water area at which

those regulations apply. On occasion, some site-specific regulations may be changed in emergency situations through the administrative rule process. In those cases, the changes are posted at the location where the rules apply, and online at *www.ifishillinois.org*.

A reminder that the 2021 Illinois Free Fishing Days will be Friday, June 18 through Monday, June 21 – Father's Day weekend – providing families and individuals a chance to go fishing even if they have not yet purchased an Illinois fishing license. The purchases of fishing licenses and equipment help fund our fisheries programs and ensure the future of fishing in Illinois.

Once again, thank you for reviewing the *Illinois Fishing Information* guide, and please safely enjoy your time outdoors in Illinois.

Colleen Callahan Director Illinois Department of Natural Resources

IDNR OFFICES AND CONTACT INFORMATION

Springfield Offices Department of Natural Resources One Natural Resources Way Springfield, IL 62702-1271

Division of Fisheries (217) 782-6424 Division of Law Enforcement (217) 782-6431 License Replacement (217) 782-2965

Telecommunications Device for the Deaf and Hearing Impaired (TTY) (217) 782-9175

T.I.P. Target Illinois Poachers Report Violations to: 1-877-2DNRLAW(236-7529) 24 hours/day, 7 days/week

WHAT DOES YOUR ILLINOIS FISHING LICENSE PAY FOR?



The Illinois Department of Natural Resources receives Federal financial assistance from the U.S. Fish and Wildlife Service. Under Title VI of the 1964 Civil Rights Act, Section 504 of the Rehabilitation Act of 1973, Title II of the Americans with Disabilities Act of 1990, the Age Discrimination Act of 1975, and Title IX of the Education Amendments Act of 1972, and the U.S. Department of the Interior prohibits discrimination on the basis of race, color, national origin, age, sex, or disability. If you believe that you have been discriminated against in any program, activity, or facility, or if you need more information, please write to: Chief, Public Civil Rights Office of Civil Rights U.S. Department of the Interior 1849 C Street, NW Washington, D.C. 20240. This information may be provided in an alternative format if required. Contact the DNR Clearinghouse at 217/782 7498 for assistance.

Printed on Recycled Paper

Printed by the Authority of the State of Illinois • DNR-ORC-21-0020 • 300M • 12/20 • IOCI 21-0140

TABLE OF CONTENTS

2021 ILLINOIS FISHING INFORMATION Effective April 1, 2021 through March 31, 2022

IDNR OFFICES AND CONTACT INFORMATION	Inside Front Cover
FISH BIOLOGISTS BY COUNTY	
SPORT FISHING LICENSE	
WATERCRAFT REGISTRATION AND SAFETY	
Watercraft Registration	
How to Register or Renew Your Boat in Illinois	
Boating Safety Education	
SUMMARY OF FISHING REGULATIONS	
Administrative Rules.	
Aquatic Life Approved Species List	+
Bait Fishing.	4
Bowfishing (Archery/Spear Methods).	
Catch and Release Fishing	
Cleaning Fish on Waters	
Commercial Fish	
Commercial Licenses	5
Crayfish	
Culling	
Daily Harvest and Length Limits (Statewide).	
Daily Fee Fishing Area	
Dip Nets Disabled Outdoor Opportunities	0
Endangered and Threatened Species of Aquatic Life	
Fishing	6
Fish Attractors	
Fish Disposal / Wanton Waste – Aquatic Life Abandonment	
Fish Preserves	
Fishing Guides	
Free Fishing Days	6
Free Group Fishing Permits	
Frogs (Bullfrogs Only)	
Harvest	
Harvesting Fish on Private Property.	
Ice Fishing	
Injurious Species	7
Inland Trout Stamp – All Waters (except Lake Michigan).	
Minnows	
Mussels	
Pollution	
Property	
Purple Paint Law	
Relic Mussel Shell	
Sale of Aquatic Life.	
Salmon Stamp – Lake Michigan.	
Seasons	
Snagging	
Sportfish	
Sportfishing (Hook and Line Under a Sportfishing License)	
Sportfishing License	
Stocking	
Sunfish as Bait	
Tagged Fish	
Take	
Transporting Water, Fish, or Other Aquatic Life	
Trot and Trolley Lines.	
Turtles (Common Snapping Turtle only) and Amphibians (Bullfrogs only)	
Two Pole and Line Fishing Only	
Unattended Devices.	
Water of the State	
Waterfowl Blinds.	
STATEWIDE SPORTFISHING REGULATIONS	
SITE SPECIFIC SPORTFISHING REGULATIONS	
SITE SPECIFIC SPORTFISHING REGULATIONS DEFINITIONS	
COUNTY LISTING OF ILLINOIS WATERS: LOCATIONS BY COUNTY	12

TABLE OF CONTENTS

SITE SPECIFIC SPORTFISHING REGULATIONS	17
COMMON ILLINOIS SPORT FISH	60
PLACES TO FISH	62
TOURNAMENT FISHING PERMIT	
ILLINOIS SPORT FISHING AWARDS PROGRAMS (Hook and Line or Bowfishing)	65
CURRENT STATE RECORD SPEAR/BOW FISH SPECIES.	65
ILLINOIS AND NORTH AMERICAN HOOK AND LINE RECORD FISH	66
FISH KILLS IN ILLINOIS LAKES AND PONDS / Angler Alert - Know your sturgeon.	67
CATCHABLE TROUT PROGRAM / FEDERAL AID IN SPORT FISH RESTORATION ACT	68
AQUATIC NUISANCE SPECIES	69
COMMUNITY OUTREACH AND RESOURCES ENHANCEMENT URBAN FISHING PROGRAM	
ILLINOIS FISH AND YOUR HEALTH.	71
POINT SYSTEM FOR REVOCATIONS/SUSPENSIONS	72
BOUNDARY RIVERS SPORT FISHING / I FISH ILLINOIS WEBSITE	.74
ILLINOIS PUBLIC WATERS	75
VHS REGULATIONS / LEAD TACKLE ADVISORY / MONOFILAMENT ADVISORY	76

Fish Biologists by County

Adams	Alexander	Bond	Boone	Brown	Bureau	Calhoun
Blake Ruebush	Nick Abell	Fred Cronin	Brennan Caputo	Blake Ruebush	David Wyffels	Blake Ruebush
(217) 622-7219	(618) 967-0952	(618) 931-4217	(630) 360-4181	(217) 622-7219	(630) 360-4185	(217) 622-7219
Carroll	Cass	Champaign	Christian	Clark	Clay	Clinton
Brennan Caputo	Tad Locher	Mike Garthaus	Tad Locher	Jim Garavaglia	Boone LaHood	Fred Cronin
(630) 360-4181	(217) 720-0235	(217) 784-4730	(217) 720-0235	(217) 720-6665	(618) 393-6732	(618) 931-4217
Coles	Cook	Crawford	Cumberland	DeKalb	DeWitt	Douglas
Jim Garavaglia	Frank Jakubicek	Boone LaHood	Jim Garavaglia	David Wyffels	Mike Garthaus	Jim Garavaglia
(217) 720-6665	(815) 675-2386 ext. 213	(618) 393-6732	(217) 720-6665	(630) 360-4185	(217) 784-4730	(217) 720-6665
DuPage	Edgar	Edwards	Effingham	Fayette	Ford	Franklin
Andy Plauck	Jim Garavaglia	Kurt Daine	Boone LaHood	Boone LaHood	Mike Garthaus	Luke Nelson
(815) 675-2386 ext. 214	(217) 720-6665	(618) 949-3432	(618) 393-6732	(618) 393-6732	(217) 784-4730	(618) 985-1112
Fulton	Gallatin	Greene	Grundy	Hamilton	Hancock	Hardin
Rob Hilsabeck	Kurt Daine	Blake Ruebush	Seth Love	Kurt Daine	Blake Ruebush	Kurt Daine
(309) 446-9143	(618) 949-3432	(217) 622-7219	(630) 553-6680	(618) 949-3432	(217) 622-7219	(618) 949-3432
Henderson	Henry	Iroquois	Jackson	Jasper	Jefferson	Jersey
Rob Hilsabeck	David Wyffels	Mike Garthaus	Shawn Hirst	Boone LaHood	Luke Nelson	Blake Ruebush
(309) 446-9143	(630) 360-4185	(217) 784-4730	618-559-5009	(618) 393-6732	(618) 985-1112	(217) 622-7219
JoDaviess	Johnson	Kane	Kankakee	Kendall	Knox	Lake
Brennan Caputo	Luke Nelson	Andy Plauck	Seth Love	Seth Love	Rob Hilsabeck	Frank Jakubicek
(630) 360-4181	(618) 985-1112	(815) 675-2386 ext. 214	(630) 553-6680	(630) 553-6680	(309) 446-9143	(815) 675-2386 ext. 213
LaSalle	Lawrence	Lee	Livingston	Logan	Macon	Macoupin
David Wyffels	Boone LaHood	David Wyffels	Mike Garthaus	Tad Locher	Jim Garavaglia	Eric Ratcliff
(630) 360-4185	(618) 393-6732	(630) 360-4185	(217) 784-4730	(217) 720-0235	(217) 720-6665	(618) 931-4217
Madison	Marion	Marshall	Mason	Massac	McDonough	McHenry
Fred Cronin	Boone LaHood	Blake Bushman	Tad Locher	Luke Nelson	Rob Hilsabeck	Andy Plauck
(618) 931-4217	(618) 393-6732	(309)435-1010	(217) 720-0235	(618) 985-1112	(309) 446-9143	(815) 675-2386 ext. 214
McLean	Menard	Mercer	Monroe	Montgomery	Morgan	Moultrie
Mike Garthaus	Tad Locher	Rob Hilsabeck	Eric Ratcliff	Tad Locher	Blake Ruebush	Jim Garavaglia
(217) 784-4730	(217) 720-0235	(309) 446-9143	(618) 931-4217	(217) 720-0235	(217) 622-7219	(217) 720-6665
Ogle	Peoria	Perry	Piatt	Pike	Pope	Pulaski
Brennan Caputo	Rob Hilsabeck	Nick Abell	Mike Garthaus	Blake Ruebush	Kurt Daine	Nick Abell
(630) 360-4181	(309) 446-9143	(618) 967-0952	(217) 784-4730	(217) 622-7219	(618) 949-3432	(618) 967-0952
Putnam	Randolph	Richland	Rock Island	Saline	Sangamon	Schuyler
Blake Bushman	Eric Ratcliff	Boone LaHood	David Wyffels	Kurt Daine	Tad Locher	Blake Ruebush
(309) 435-1010	(618) 931-4217	(618) 393-6732	(630) 360-4185	(618) 949-3432	(217) 720-0235	(217) 622-7219
Scott	Shelby	St. Clair	Stark	Stephenson	Tazewell	Union
Blake Ruebush	Jim Garavaglia	Eric Ratcliff	Rob Hilsabeck	Brennan Caputo	Blake Bushman	Nick Abell
(217) 622-7219	(217) 720-6665	(618) 931-4217	(309) 446-9143	(630) 360-4181	(309) 435-1010	(618) 967-0952
Vermilion	Wabash	Warren	Washington	Wayne	White	Whiteside
Mike Garthaus	Kurt Daine	Rob Hilsabeck	Eric Ratcliff	Luke Nelson	Kurt Daine	David Wyffels
(217) 784-4730	(618) 949-3432	(309) 446-9143	(618) 931-4217	(618) 985-1112	(618) 949-3432	(815) 454-2759
Will	Williamson	Winnebago	Woodford	Shelbyville Lake	Carlyle Lake	Rend Lake
Seth Love	Luke Nelson	Brennan Caputo	Blake Bushman	Mike Mounce	Fred Cronin	Shawn Hirst
(630) 553-6680	(618) 985-1112	(630) 360-4181	(309) 435-1010	(217) 345-2420	(618) 931-4217	(618) 559-5009
Ohio-Wabash Jana Hirst (618) 985-1112	Mississippi River	Pool 24-Open River Butch Atwood (618) 462-0362	Pools 18-22 Matt O'Hara (309) 543-3316 x229	Pools 12-17 Rebekah Anderson (630) 538-5624	Illinois River Nerissa McClelland (309) 357-0387	Lake Michigan Vic Santucci (847) 294-4134
Lake Michigan	Lake Michigan	NW IL Rivers	NE IL Rivers	East Central IL Rivers	West Central IL Rivers	SW IL Rivers
Dan Makauskas	Rebecca Redman	Rob Hilsbeck	Tristan Widloe	Trent Thomas	Ben J. Lubinski	Ben J. Lubinski
(847) 294-4134	(847) 294-4134	(309) 446-9143	(630) 360-4184	(217) 784-4730 ext. 230	(618) 462-0362	(618) 462-0362
SE IL Rivers Jana Hirst (618) 985-1112	County Biologist assig	NLY Shawnee National nments may change as sin Springfield at 217-7	s necessary throughout	t the year. For more up-	to-date information,	· · · ·

SPORT FISHING LICENSE

ILLINOIS RESIDENTS:

A resident sport fishing license may be obtained by anyone who has been a resident of Illinois 30 days prior to purchase. Sport fishermen under 16 years of age, and persons declared legally disabled or blind, may fish without a license. Owners or tenants (if they reside on the land) may fish in waters on or flowing over their lands without a license. This exemption does not apply to club and organizational lakes or lake developments.

Persons on active duty in the Armed Forces are considered residents. A person on active duty in the Armed Forces, who entered the service from Illinois and is an Illinois resident, may fish without a license while on leave.

** Half-priced sport fishing and sportsman's licenses will be available to resident veterans of the U.S. Armed Forces after returning from service abroad, or mobilization by the President of the United States. Veterans must contact the Springfield office to obtain a half-priced license. Please call 217-782-6302.

NON-RESIDENTS:

Non-residents of Illinois may purchase sport fishing licenses to fish waters of the state. Non-resident sport fishermen under 16 years of age may fish without a license. All other non-resident sport fishermen must purchase sport fishing licenses before fishing in Illinois (except in licensed fee fishing areas or on boundary rivers).

Resident or non-resident sport fishermen who fish at fee fishing areas licensed by the Department of Natural Resources are not required to have a license.

Non-residents holding licenses from states bordering Illinois are not required to have an Illinois license to fish on the Illinois side of rivers adjoining the licensing state (see page 75 BOUNDARY RIVERS). Sport fishermen should have their license in possession at all times while fishing. Licenses expire on March 31 each year.

CURRENT FEES (Fees subject to change) (INCLUDES AGENT'S FEES)

(INCLUDES AGENT'S FEES):
Resident sport fishing; annual\$15.00*
Resident sport fishing;
65 years old and over \$7.75
75 years old and over \$1.50
Resident and non-resident sport fishing;
under 16 years of age NONE NEEDED
Resident sport fishing;
disabled, blind NONE NEEDED
Resident sport fishing 24-hour license \$5.50
(does not include salmon or trout fishing privileges)
Non-resident sport fishing 24-hour license \$10.50
(does not include salmon or trout fishing privileges)
Non-resident sport fishing (3 days) \$15.50
Non-resident sport fishing (annual)\$31.50
Resident Sportsmen's License
(combined hunting and fishing licenses) \$26.25*
Resident Senior Sportsmen's License
(combined hunting and fishing licenses;
65 years old and over)
Lake Michigan Salmon Stamp
(Licensed sport fishermen only) \$6.50
Resident; 75 years and over \$0.50
Inland Trout Stamp (all waters except Lake Michigan)
(Licensed sport fishermen only) \$6.50
Resident; 75 years and over \$0.50
Resident lifetime sport fishing \$435.00
Resident lifetime combined
(hunting and fishing) \$765.00
*Half-priced license for qualifying resident veterans.

LOST, STOLEN, DESTROYED LICENSE REPLACEMENT:

1. Licenses purchased via the Internet can be reprinted at no charge by visiting www.dnr.

illinois.gov/LPR. Vendor transactions will incur a fee.

- 2. Replacement licenses, permits and stamps are available for \$3 from the Chicago office and the Springfield Public Service area.
- 3. Vendors can issue replacement licenses with a DNR Direct terminal. There is a \$3 replacement fee per item plus a small transaction fee.

DISABLED OR BLIND PERSONS:

In order for disabled or blind persons who are Illinois residents to fish without a license, the person must be able to show proof of disability in the form of one of the following:

1. A State disabled person I.D. card (available from the Secretary of State through the driver's license examining station) showing a Class 2 or Class 2A disability. Applies to Illinois residents only.

2. Veterans disability card - (available from the Illinois Department of Veterans' Affairs Office) Veterans who are at least 10% disabled with service-related disabilities or in receipt of total disability pensions may fish with sport fishing devices during any open season without being required to have a license, on the condition that their respective disabilities do not prevent them from fishing in a manner which is safe to themselves and others. Applies to both Illinois residents and non-residents.

INTERNET PURCHASES AND CURRENT FEES:

To purchase fishing and hunting licenses and stamps over the Internet, please visit the Department's Home Page at: http://www.dnr.illinois.gov

Boat renewals may also be done at this site.

License sales for the year begin on March 1 and expire on March 31 of the following year. (e.g. Licenses bought on or after March 1, 2020 expire on March 31, 2021).

WATERCRAFT REGISTRATION AND SAFETY

WATERCRAFT REGISTRATION

All watercraft operated on the waters within the jurisdiction of this State shall be registered and titled except for unpowered vessels, including canoes, kayaks and paddleboards. Illinois Boat Registration and Safety Act Information can be found at: https://www2.illinois.gov/dnr/boating/Documents/ BoatDigest.pdf#search=watercraft%20digest

HOW TO REGISTER OR RENEW YOUR BOAT IN ILLINOIS

To register your boat, you must submit a boat application; required documents; and the appropriate fee (see registration application requirements). Applications are available from Department of Natural Resources offices, boat dealers, or on-line at http://www.dnr. illinois.gov. If you have any questions regarding registration and titling please call 217-557-0180 or 1-800-382-1696. To renew your registration by phone please call 1-866-867-3542.

BOATING SAFETY EDUCATION

Boat safety education is a positive move toward a safe and enjoyable boating future. **Beginning on January 1, 2016**, no person born on or after January 1, 1998 shall operate a motorboat with over 10 horse power unless that person has a valid Boating Safety Certificate issued by the Department of Natural Resources or an entity or organization recognized and approved by the Department. Enroll in a Boat Safety Course now. For information on class locations call: 1-800-832-2599, or visit: http://www. dnr.illinois.gov/safety/Pages/BoatingSafety.aspx.

RIVER CLOSURES

Illinois Department of Natural Resources routinely monitors river conditions throughout the state to ensure that river conditions are safe for recreational and commercial boat traffic. For information on river closures in Illinois please visit the following websites:

Illinois Department of Natural Resources: https://www2.illinois.gov/dnr/closures/Pages/ RiverClosures.aspx

United States Coast Guard: https://www.uscg.mil/home/

SUMMARY OF FISHING REGULATIONS

ADMINISTRATIVE RULES

The fisheries of Illinois are administered to assure conservation and enhancement of the fishery resource and the equity of the fishing public, while providing for maximum enjoyment. Statutes provide the framework by which fishing opportunities are administered. These opportunities, however, are sometimes subject to a variety of regulations, depending on local site conditions and situations unique to a particular fishery. These detailed regulations are set forth in administrative rules. Such administrative rules are enforced in the same manner as are provisions of the statutes, and are subject to the same penalties. See TITLE 17: CONSERVATION for more details:

http://www.ilga.gov/commission/jcar/admincode/01 7/017parts.html.

AQUATIC LIFE

Aquatic life is statutorily defined as all fish, reptiles, amphibians, mollusks, crustaceans, algae, aquatic plants, aquatic invertebrates, and any other aquatic animals or plants that the Department identifies in Administrative Rules.

AQUATIC LIFE APPROVED SPECIES LIST

The Aquatic Life Approved Species List is created and maintained by the Department and is comprised of specific species of aquatic life, within the categories of fish, crustaceans, gastropods, mollusks, and plants. The following aquatic life categories will be considered approved for aquaculture, transportation, stocking, importation and/or possession in the State of Illinois. A complete list of Aquatic Life Approved Species can be found at: https://www.uscg.mil/home/

BAIT FISHING

The following fish species may be taken by anglers with a valid sportfishing license with a legal size cast net or shad scoop and used for live or dead bait on the body of water where they are collected: mooneye (Hiodon tergisus), goldeye (Hiodon alosoides), skipjack herring (Alosa chrysochloris), carp (other than bighead carp (Hypophthalmichthys nobilis), black carp (Mylopharyngodon piceus), grass carp (Ctenopharyngodon Idella), and silver carp (Hypophthalmichthys molotrix)). The following fish species may be taken by anglers with a valid sportfishing license with a cast net or shad scoop and used for dead bait on the body of water where they are collected: bighead carp (Hypophthalmichthys nobilis), black carp (Mylopharyngodon piceus), grass carp (Ctenopharyngodon idella), and silver carp (ahypophthalmichthys molotrix).

All cast nets shall be not larger than 24 feet in diameter or of a mesh size not larger than 1 inch bar measurement. All shad scoops shall be not larger than 30 inches in diameter or of a mesh size not larger than 1/2 inch bar measurement or longer than 4 feet in length.

Minnows (any fish in the family Cyprinidae except Asian carp (bighead carp (Hypophthalmichthys nobilis), black carp (Mylopharyngodon piceus), grass carp (Ctenopharyngodon Idella), and silver carp (Hypophthalmichthys molotrix) and crayfish may be taken by anglers with a valid sportfishing license and used as live or dead bait on the body of water where they are collected using traps of metal screen or hardware cloth, plastic, or nylon mesh or netting or minnow seines. Such traps may not be more than 24 inches in width or diameter or more than 36 inches in length nor use a mesh of more than 1/2 inch bar measurement. Each entrance aperture may not exceed 1.5 inches in diameter. If unattended, such devices must be tagged with the name, mailing address and phone number of the person operating the device. Minnow seines shall not be longer than 20 feet, deeper than 6 feet or contain mesh size larger than 1/2 inch bar measurement. Minnows and crayfish collected in such devices may only be taken for personal use and may not be sold or bartered.

Aquatic life protected under 17 Ill. Adm. Code 1010 - Illinois List of Endangered and Threatened Fauna may not be taken for any purpose including bait fishing.

Injurious Species: The use of live injurious species (as described in 17 III. Adm. Code 805) as bait is prohibited. Possession of live specimens, progeny thereof, viable eggs, or gametes is prohibited.

Collected LIVE bait fish may NOT be transported between water bodies

BOWFISHING (ARCHERY/SPEAR METHODS)

a) Legal Methods of Taking

- Aquatic life as listed by species in part b below may be taken by means of a pitchfork, underwater spear gun, bow and arrow or bow and arrow device, spear or gig. A valid sport fishing license is required for taking aquatic life under this rule. Aquatic life taken by these means shall not be sold or bartered. No other aquatic life (e.g. fish, amphibian, or reptile species) may be taken in this State by these means. It is unlawful to dis-charge any gun or bow and arrow device along, upon, across or from any public right-of-way or highway in this State. [520 ILCS 5/2.33(r)]
- b) Species
- Species Only fish, amphibian, and reptile species listed may be taken by bowfishing and other legal methods and in accordance with harvest limits identified for each. Fish, amphibian, and reptile species permitted to be taken by bowfishing and other archery/spear fishing legal methods in Illi-nois waters include: nois waters include:
- 1) Order Petromyzontiformes

Family Petromyzontidae: Sea lamprey – Petromyzon marinus (Linnaeus)

- 2) Order Lepisosteiformes
- Family Lepisosteidae:
 - Spotted gar Lepisosteus oculatus (Winchell) native Longnose gar Lepisosteus osseus (Linnaeus) native Shortnose gar – Lepisosteus platostomus (Rafinesque) native

Alligator Gar - Atractosteus spatula (Lacepède) native

3) Order Amiiformes

Family Amiidae:

Bowfin - Amia calva (Linnaeus) native 4) Order Clupeiformes

Family Clupeidae:

- Gizzard shad Dorosoma cepedianum (Lesueur) native
- 5) Order Cypriniformes

Family Cyprinidae:

- Grass carp Ctenopharyngodon idella (Valenciennes) non-native Common carp - Cyprinus carpio (Linnaeus)
- non-native Silver carp - Hypophthalmichthys molitrix
- (Valenciennes) non-native Bighead carp - Hypophthalmichthys nobilis
- (Richardson) non-native
- Black carp Mylopharyngodon piceus (Richardson) non-native
- Goldfish Carassius auratus (Linnaeus) non-native
- Family Cobitidae:
- Oriental weatherfish Misgurnus
- anguillicaudatus (Cantor) non-native Family Catostomidae:
- River carpsucker Carpiodes carpio (Rafinesque) native
- Quillback carpsucker Carpiodes cyprinus (Lesueur) native
- Highfin carpsucker Carpiodes velifer (Rafinesque) native
- White sucker Catostomus commersoni (Lacepede) native
- Blue sucker Cycleptus elongates (Lesueur) native
- Smallmouth buffalo Ictiobus bubalus (Rafinesque) native
- Bigmouth buffalo Ictiobus cyprinellus (Valenciennes) native
- Black buffalo Ictiobus niger (Rafinesque) native
- Spotted sucker Minytrema melanops (Rafinesque) native Silver redhorse – Moxostoma anisurum
- (Rafinesque) native Black redhorse – Moxostoma duquesnei
- (Lesueur) native
- Golden redhorse Moxostoma erythrurum (Rafinesque) native Shorthead redhorse – Moxostoma
- macrolepidotum (Lesueur) native 6) Order Characiformes
 - Family Serrasalmidae:
- Pacu Callisoma spp. (Eigenmann and Kennedy) non-native
- 7) Order Siluriformes
- Family Ictaluridae:
 - Channel catfish Ictalurus punctatus (Rafinesque) native
 - Blue catfish Ictalurus furcatus (Lesueur) native
 - Flathead catfish Pylodictis olivaris (Rafinesque) native
 - Yellow bullhead Ameiurus natalis (Lesueur) native
 - Brown bullhead Ameiurus nebulosus (Lesueur) native
 - Black Bullhead Ameiurus melas (Rafinesque) native
 - White catfish Ameiurus catus (Linnaeus) non-native
- 8) Order Perciformes
- Family Sciaenidae: Freshwater drum – Aplodinotus grunniens
- (Rafinesque) native 9) Order Cichliformes
- Family Cichlidae:
- Tilapia Tilapia spp. (Smith) non-native 10) Order Gobiiformes
 - Family Gobiidae:
 - Round goby Neogobius malanistomus (Pallas) non-native
- 11) Order Anabantiformes
 - Family Channidae :
 - Northern snakehead Channa argus (Cantor) non-native
- 12) Order Anura
 - Family Ranidae: American Bullfrog – Lithobates cates-beianus (Shaw) native
- 13) Order Testudines
- Family Chelydridae:
 - Common Snapping Turtle Chelydra serpentine (Linnaeus) native
- c) Asian Carp (non-native). No live possession of Asian carp species is permitted
- d) Waters Open to Bowfishing and Other Legal Archery and Spear Fishing Methods (see Illinois Public Waters map on Pg. 75)

5

- 1) Illinois waters open to bowfishing and other legal methods include all public rivers and streams as noted in 17 III. Adm. Code 3704. Appendix A, as noted in subsections (d)(3) through (15).
- 2) All public site specific waters as noted in this digest.
- 3) Catfish species may only be taken in rivers and connected public (wholly accessible by boat) backwaters as listed in 810.15 as noted in subsections (d)(4) through (15).
- 4) Mississippi River and connected public (wholly accessible by boat) backwaters, including that portion of the Kaskaskia River below the navigation lock and dam, except: A) Quincy Bay, including Quincy Bay Water
 - fowl Management Area B) Spring Lake in the Upper Mississippi River
 - Wildlife and Fish Refuge C) Mark Twain U.S. Fish and Wildlife Service
 - National Wildlife Refuge Waters (except by special permit).
- Illinois River and connected public (wholly accessible by boat) backwaters except for:
 A) U.S. Fish and Wildlife National Wildlife **Refuge Waters**

 - B) Meredosia Lake in Cass and Morgan Counties during the central zone duck season
 C) Clear Lake in Mason County 7 days prior to and during the central zone duck season
- 6) Wabash River
- 7) Embarras River
- 8) Sangamon River, downstream of Belt Route 48 southwest of Decatur to mouth in Cass County
- 9) Kaskaskia River south of Route U.S. 50 Bridge to mouth in Randolph County
- 10) Little Wabash River
- 11) Big Muddy River
- 12) Skillet Fork
- 13) Cache River from Route 51 downstream to the Mississippi River via Cache Diversion Channel, but not including that portion of the Cache River between the Cache Diversion Channel Levee and the Ohio River
- 14) Saline River in Gallatin and Saline Counties
- 15) Ohio River, except for: A) Lock and Dam 52 downstream to a line perpendicular with the end of the longest lock wall, including the circular cell portion B) Lock and Dam 53 downstream to a line
 - perpendicular with the end of the longest lock wall, including the circular cell portion
 - C) Smithland Dam downstream to a line per-
 - pendicular to the end of the outer lock wall D) Within 50 yards of the mouth of any tributary or stream

CATCH AND RELEASE FISHING

CLEANING FISH ON WATERS

COMMERCIAL FISH

Fishing with no harvest of target fish species permitted. Caught fish must be returned to the same water immediately.

No fish entrails or carcass may be disposed of into

the waters of Illinois after cleaning. No fish species

may be dressed (filleted or head and tail removed)

on any waters to which length limits are applicable.

The minimum size limit on channel catfish, flathead

catfish, blue catfish and white catfish taken by com-

mercial fishermen is 15 inches, except in the Wabash

and Ohio Rivers. No channel catfish, blue catfish or

and Ohio Rivers. No channel caffish, blue caffish or flathead caffish less than 13 inches in total length may be taken from the Wabash and Ohio Rivers. Only one channel caffish per day equal to or greater than 28 inches may be harvested from the Wabash and Ohio Rivers. Only one blue catfish and one flathead catfish per day equal to or greater than 35 inches may be harvested from the Wabash or Ohio Rivers. No paddlefish less than 28 inches in length may be taken by commercial fisherman from the Illi-nois or Mississippi Rivers. No paddlefish less than 32 inches may be taken by com- mercial fishermen from the Ohio River. No shovelnose sturgeon

under 24 inches or over 32 inches in length may be taken by commercial fishermen from the Mississippi River or the Ohio River. No shovelnose sturgeon under 25 inches in length may be taken by commercial fishermen from the Wabash River. There is no size limit on carp, drum, bullhead, buffalo, sucker, shortnose gar, longnose gar, spotted gar, bowfin, yellow perch, chub, mooneye, goldeye, carpsucker and smelt. All other species may not be taken commercially, but if caught incidentally mu st be returned immediately to waters where taken. Additional information can be found at https:// www.ifishillinois.org/programs/commercialfish.html

COMMERCIAL LICENSES

A commercial fishing license and sportfishing license is required for any person who uses a commercial device to harvest fish (including minnows) or crayfish. Any person assisting a licensed commercial fisherman in taking fish (including minnows) or crayfish must have a sportfishing license. A resident commercial fishing license can be issued only to persons who have resided in Illinois for at least a year. The commercial fishing license expires March 31 annually. In addition, the holder of this license must obtain a license for each commercial device fished. All commercial fishermen shall procure a commercial roe harvest permit in addition to their commercial fishing and sportfishing license before taking roe-bearing species (bowfin, paddlefish, and shovelnose sturgeon).

A commercial musseling license is required for any person who commercially harvests mussels. Any person assisting a licensed commercial musselor in taking mussels must have a commercial musseling license. Commercial licenses and information are available at the Department of Natural Resources. Commercial Permits Office, One Natural Resources Way, Springfield, IL 62702. 217-785-3423 and https:// www.ifishillinois.org/programs/commercialfish.html

CRAYFISH

It is a violation of state law to import, possess, sell or use as bait LIVE Rusty Crayfish. The Rusty Crayfish may be distinguished by a dark rusty spot on both sides of the carapace (body) and a rustyred band followed by a dark stripe on the large pin-cers (claws). Rusty Crayfish destroy aquatic vegetation and eat the eggs of various fishes which negatively affects fish reproduction. DEAD Rusty Crayfish may be used as bait.

Endangered or threatened species may NOT be taken for use as bait, LIVE or DEAD.

The following crayfish species are listed on the Illinois Aquatic Life Approved Species List and shall be allowed for use as LIVE bait in Illinois: White River Crayfish Procambarus acutus, Papershell Crayfish Órconectes immunis, Northern Crayfish Orconectes virilis, Devil Crayfish Cambarus diogenes. These approved crayfish may be captured using legal angling methods in Illinois including legal traps (see below) and cast nets, shad scoops, and minnow seines with a sportfishing license.

Those wild caught approved species (above) can be collected by any approved method may only be used as bait on the waters where collected. Crayfish taken with a sportfishing license may only be taken for personal use, and may not be sold or bartered. DEAD crayfish of any species, excluding endangered or threatened species, may be used as bait.

Crayfish traps: traps of metal screen or hardware cloth, plastic, or nylon mesh or netting may be used to capture approved crayfish. Such traps may not be more than 24 inches in width or diameter or more than 36 inches in length nor use a mesh of more than 1/2 inch bar measurement. Each entrance aperture may not exceed 1 1/2 inches in di-ameter. If unattended, such devices must be tagged with the name, mailing address and phone number of the person operating the device. Cray-fish collected in such devices may only be used on the waters where collected, may only be taken for personal use, and may not be sold or bartered.

Only persons possessing a valid commercial fishing license may harvest and sell crayfish from designated waters. Additional information can be found at https://www.ifishillinois.org/programs/commercialfish.html

CULLING

It is illegal to replace a smaller fish held in possession with a larger fish unless: the smaller fish is counted toward the daily limit or released within the confines of a IDNR Permitted catch-and-release fishing tournament which requires the participants to have a boat live well with a pump constantly adding fresh or recirculating water.

DAILY HARVEST AND LENGTH LIMITS (STATEWIDE)

1. Length is measured from the tip of the snout to the end of the tail with the fish laid flat on a ruler, with the mouth of the fish closed and the tail lobes pressed together.

2. No fish species may be dressed (filleted or head and tail removed) on any waters to which length limits are applicable. Regardless of where taken, no fish less than the specified minimum length or more than the daily harvest shall be possessed while taking from, or on the waters to which length limits and/or daily harvest limits apply.

DAILY FEE FISHING AREA A sport fishing license and "Inland Trout Stamp" are not required to fish in a Department of Natural Re-sources licensed daily fee fishing area. Daily Fee Fishing Areas by administrative rule are defined as any privately owned water area that is controlled, operated or managed for fishing and utilized by operated or managed for fishing and utilized by persons who pay a daily fee, either directly or indi-rectly; water bodies that are controlled, operated or managed as private club lakes, organizational lakes or lake developments are not eligible to re-ceive a daily fee fishing area license.

DIP NETS

A sport fishing license allows the holder to harvest smelt in Lake Michigan with a dip net not exceeding 12 feet in diameter and having a mesh size not less than 1 inch diagonal stretch. In other waters carp, carpsucker, buffalo and gizzard shad may be taken with a dip net up to 15 feet in diameter and with a mesh size no less than 1 1/2 inches bar measure. Such equipment may not be used within 100 feet of a dam or to harvest game fish.

DISABLED OUTDOOR OPPORTUNITIES

The Illinois Department of Natural Resources is committed to providing greater access and more programs for persons with disabilities. We want to make it easier for disabled individuals to hunt, fish, and pursue other outdoor activities. DNR's intention is to expand these opportunities so more individuals may take part. For more information, contact IDNR at 618-435-8138 ext. 130.

ENDANGERED AND THREATENED SPECIES **OF AQUATIC LIFE**

There are more than 80 species of aquatic life in Illinois currently on the State Endangered and Threatened Species (E&T) List which may not be taken for any purpose. For more information or to obtain a listing of these species of aquatic life, please go to https:// www2.illinois.gov/dnr/ESPB/Pages/ReportOccurrence OfEndangeredOrThreatenedSpecies.aspx and click on the link List of Endangered Species in Illinois.

Species on the E&T list most likely taken by sport fishing include the River Redhorse, Greater Red-horse, Lake Sturgeon, and Mudpuppy. Accidental catches of E&T Species should be released immediately.

FISHING

Fishing shall be defined as taking or attempting to harvest aquatic life in any waters of the State, by any method, and all other acts such as placing, setting, drawing or using any device commonly used for the taking of aquatic life, whether resulting in taking or not. This also applies to the removal of dead and decaying aquatic life. MAY 1, 2013 17 ILL. ADM. CODE CH. I, SEC. 810.

FISH ATTRACTORS

Sport fishermen may wish to add habitat or 'fish attractors' to their favorite fishing location, however fish attractors can only be put in public lakes with permis-sion from your IDNR County Fish Biologist. Fish attractors may be put in private ponds and lakes.

FISH DISPOSAL / WANTON WASTE - AQUATIC LIFE ABANDONMENT

Except as provided in this Section, it is unlawful for any person at any time to take or possess any fish, reptiles, amphibians, mollusks and crustaceans authorized by this Part in Illinois waters by sportfishing methods and then intentionally leave or abandon such aquatic life or portions thereof resulting in wanton or needless waste.

"Wanton or needless waste" means to place, leave, dump or abandon any aquatic life or aquatic life parts protected by this Part along or upon any public right-of-way or highway, waterway or stream, or on any public or private property without the permission of the owner or tenant. No disposal of aquatic life or aquatic life portions shall be allowed on State owned or leased properties except at designated fish cleaning stations, where available.

This section shall not apply to fish or fish parts used for the purposes of bait or other lawful pur-poses or to injurious species of fish that acciden-tally jump into a watercraft and are immediately returned to the water.

FISH PRESERVES

All waters under state jurisdiction are statutorily fish preserves, open only to sport fishing. However, cer-tain waters are open to commercial fishing by administrative rule. Contact the Department of Natural Resources for more information.

FISHING GUIDES

Fishing guides are required to possess a passenger for hire license. More information can be found by visiting the IDNR website at: https://www.dnr. illinois.gov/boating/Pages/PassengerRentalBoat License.aspx

FREE FISHING DAYS

During the period of June 18, 19, 20 and 21, 2021, it shall be legal for any person to fish in waters wholly or in part within the jurisdiction of the State, including the Illinois portion of Lake Michigan, without possessing a sport fishing license, salmon stamp or inland trout stamp.

FREE GROUP FISHING PERMITS

The Illinois Department of Natural Resources may issue at no cost group fishing permits for hospital patients, nursing home residents, or handicapped people in connection with supervised fishing for therapy. The IDNR reserves the right to determine if the group falls within the definitions listed above. For more information or an application form, write to the Illinois Department of Natural Resources.

FROGS (Bullfrogs Only) Methods of Taking and Capture

A sport fishing license is required to harvest bullfrogs. Bullfrogs may be taken by hook and line, gig, pitchfork, spear, bow and arrow, hand, or landing net.

No person shall harvest bullfrogs or any other reptile or amphibian by commercial fishing devices, including, hoop nets, traps or seines or by the use of firearms, air guns or gas guns or during bowfishing tournaments.

All other species of unprotected reptiles and ambiblians (excluding common snapping turtles and bullfrogs) may only be taken by hand. This shall not restrict the use of legally taken reptiles or amphibians as bait by sport fishermen.

Any captured reptiles or amphibians which are not to be retained in the possession of the captor shall be immediately released at the site of capture, unless taken with a lethal method (such as bow and arrow, gig, spear, pitchfork) which does not permit "release with no harm". All such taken common snapping turtles and bullfrogs must be kept and counted in the daily harvest. No culling of such taken species is permitted. No person shall harvest or possess any species of reptile or amphibian listed as endangered or threatened in Illinois (17 Ill. Adm. Code 1010 except as provided by 17 III. Adm. Code 1070).

Bullfrogs may be taken only between June 15 and October 15, both dates inclusive.

Daily Harvest and Possession Limits The daily Harvest limit for bullfrogs is 8 with a possession limit of 16.

For indigenous amphibian and reptile taxon, which may only be taken by hand, (excluding common snapping turtles and bullfrogs) the possession limit is 8 collectively with no more . than 4 per taxa.

HARVEST

Any aquatic life taken into possession from any waters of the State by any method. Harvested fish from more than one angler may be kept on the same stringer or in the same basket or livewell, assuming all harvest and length limits are followed.

HARVESTING FISH ON PRIVATE PROPERTY

State wide daily creel and length limits do not apply to a person fishing in waters wholly within his or her private property.

ICE FISHING

A sport fishing license is required for ice fishing. The ice angler may use a maximum of three poles or tip-ups with no more than two hooks on each or tip-ups with no more than two hooks on each line. Sites with a two pole and line fishing only re-striction may use a maximum of two poles or tip-ups. Holes cut in the ice are limited to 12-inch diameter or less. Shelter structures are limited to portable construction of metal or wood framework, covered with canvas, paper, plastic material or sim-ilar fabric. Each shelter shall have the name and address of the owner attached, and after March 1 he shelter must be removed when not in use. and the shelter must be removed when not in use, and not left unattended at any time. All poles and tipups shall be constantly attended and kept under observation by the angler.

ILLEGAL DEVICES

Use of the following devices in the taking of aquatic life is prohibited: electricity or electrical devices, except lights; lime; acid; medical, chemical or mechanical compounds; dope; drugs; fishberry; dynamite; nitroglycerine or other explosive; snare; treated grain; firearms; air gun; gas gun; wire basket; wire seine; wire net; wire trotline or limb lines of any kind.

INJURIOUS SPECIES

To prevent the introduction and spread of aquatic nuisance species, Illinois has implemented an Injurious Species regulation (Administrative Code 805) Of special note to sport fishermen, this rule prohibits the possession of LIVE species deemed to be harmful to our lakes and rivers, and to the fish and wildlife that inhabit them. These harmful species include, but are not limited to:

Bighead Carp	Black Carp	Eurasian Ruffe
Rudd	Round Goby	Rusty Crayfish
Silver Carp	Snakehead	Tubenose Goby
Walking Catfish	Zebra Mussel	Brazilian elodea
Hydrilla	Eurasian watermilfoil	Quagga Mussel

The injurious aquatic life species listed above may be immediately returned unharmed from where they were taken. In example, a Round Goby caught on pole and line can be immediately returned to the waters where taken. An Asian carp that jumps into a boat can be immediately returned to the waters where taken.

To view the complete list of regulated species and full text of Administrative Code 805, please visit http://www.ilga.gov/commission/jcar/admin-code/017/01700805sections.html.

For more information on aquatic nuisance species, log on to https://www.ilga.gov/commission/ jcar/admincode/017/01700805sections.html or contact the IDNR Aquatic Nuisance Species Pro-gram by phone at 217-785-8772 or by email at dnr.ans@illinois.gov.

INLAND TROUT STAMP - ALL WATERS (except Lake Michigan)

Sport fishermen are required to purchase an "Inland Trout Stamp" prior to taking of trout from all waters except Lake Michigan. Fees are (including agent's fees):

Resident and non-resident	
under 16 years of age	NONE
Resident; disabled, blind N	NONE

The 24-hour license does not include trout fishing privileges

MINNOWS

A minnow is statutorily defined as any fish in the minnow family (Cyprinidae) except carp and goldfish.

Persons possessing a valid sport fishing license may harvest minnows with cast nets (not larger than 24 feet in diameter and having a mesh size not larger than 1 inch bar measurement), shad scoops (not larger than 30 inches in diameter or longer than 4 feet in length and having a bar mesh size not larger than 1/2 inch), or a minnow seine (no longer than 20 feet in length, deeper than 6 feet or having a mesh size larger than 1/2 inch bar measurement), or a trap not more than 36 inches in length, 24 inches in width, and with mesh no larger than 1/2 inch bar measurement.

Collected minnows may NOT be transported between water bodies LIVE or DEAD.

MUSSELS

MUSSELS Only persons possessing a valid commercial mus-selor license may harvest and sell mussels from designated waters. Persons possessing a sportfish-ing license may possess up to 50 relic mussel shells for personal collection. Additional information can be found at https://www.ifishillinois.org/ programs/commercialfish.html

POLLUTION

The Department of Natural Resources cooperates with the Environmental Protection Agency in con-ducting pollution investigations. Sport fishermen are often the first to observe water pollution, and their assistance is invited in reporting these in-stances to District and Regional Fisheries Biologists (Pg 3), to a Conservation Police Officer or to the Division of Fisheries in Springfield.

It is unlawful for waste or sewage to be discharged into waters so as to kill aquatic life. It is also unlawful to abandon or deposit wire, cans, bottles, glass, paper, trash, rubbish, cardboard, wood cartons, boxes, trees, brush or other insoluble materials into the water or on the ice, or at any place on the bank where such debris is liable to be washed into the water. Strict penalties are provided for violation of this section of the statute.

PROPERTY

Consideration for others is a philosophy of the sportsman. Consent of the landowner or occupant of the premises shall be obtained before fishing or attempting to harvest aquatic life on another's property or within waters other than public waters of the state. Care should be taken not to cause damage to the property.

PURPLE PAINT LAW

The State of Illinois has implemented the Purple Paint Law providing landowners or lessees the option to use purple paint in conjunction with no trespassing signs to mark property boundaries.

RELIC MUSSEL SHELL

A relic (dead) mussel shell is defined as one which apparently died of natural causes within the water apparently died of natural causes within the water and contains no meat or soft parts; it readily exhibits noticeable sediment, vegetation, algal or mineral stains, discolorations, soiling, weathering or other visual evidence on its interior surface which clearly and unambiguously shows the mussel shell has not been cooked-out or freshly cleaned.

SALE OF AQUATIC LIFE

No fish, amphibians, reptiles, crayfish, or parts thereof (including eggs or resulting offspring) taken by sport fishing license methods (including snagging) may be bought, sold or bartered.

SALMON STAMP - LAKE MICHIGAN

Sport fishermen are required to purchase a "Lake Michigan Salmon Stamp" prior to taking of salmon and trout from Lake Michigan. Fees are (including agent's fee):

Resident and non-resident; annual \$6.50 Resident; 65 years old and over \$6.50

Resident; 75 years old and over	\$0.50
Resident and non-resident	
under 16 years of ageN	IONE
Resident; disabled, blindN	IONE

The 24-hour license does not include salmonid fishing privileges in Lake Michigan.

SEASONS

Sport fishing is open year-round (except as noted in the Site Specific Regulations section and for turtle and frog season).

SMELT

The sport fishing season for smelt is from March 1 through April 30 (check local seasonal regulations for smelt fishing from Chicago Park District properties). A sport fishing license entitles the angler to harvest smelt. Waters of Lake Michigan comprise Illinois' smelt fishery. Smelt may be taken with a seine or gill net not more than 12 feet long, 6 feet deep and with net not more than 12 feet long, 6 feet deep and with mesh size not more than 1 inch diagonal stretch, or by dip net not more than 12 feet in diameter with mesh size not less than 1 inch diagonal stretch. Trol-ley or power lines may also be used by sport fisher-men in taking smelt (see Trot and Trolley Line section). No person shall operate more than one smelt net device at any one time. All fish taken other than smelt must be released immediately.

SNAGGING

- a) Sport fishermen are permitted only one pole and line device to which can be attached no more than two hooks. On the Mississippi River between Illinois and Iowa, the maximum treble hook size is 5/0; gaffs may not be used to land paddlefish.
- b) Species of Fish and Snagging Harvest Limit.
 - 1) Only the following species of fish and harvest limit may be taken by snagging: Asian Carp (no live possession) – no harvest limit Common Carp - no harvest limit Buffalo – no harvest limit Freshwater Drum - no harvest limit
 - Salmon (coho and chinook only) five fish, in the aggregate, daily harvest limit
 - Paddlefish two per day; the maximum length limit for paddlefish taken from the Mississippi River between Illinois and Iowa is 33-inch eye-fork length (EFL) (all paddlefish greater than or equal to 33-inch EFL must be immediately released back to the Mississippi River); the minimum length limit for paddlefish taken from the Mississippi River between Illinois and Missouri is 24-inch EFL(all paddlefish less than or equal to 24-inch EFL must be immedi-ately released back to the Mississippi River). Bowfin – no harvest limit
 - Gizzard shad no harvest limit Carpsuckers no harvest limit Longnose gar no harvest limit Shortnose gar no harvest limit Suckers no harvest limit
 - No sorting (i.e., catching more fish than is al-lowed and putting back some in order to keep 2) larger ones) of snagged salmon and paddlefish is permitted, except for paddlefish taken from the Mississippi River between Illinois and Missouri where sorting is permitted. Every paddle-fish snagged must be included in the daily harvest limit. Every salmon 10 inches in total length or longer snagged must be taken into immediate possession and included in the daily harvest limit. Once the daily limit of salmon or paddlefish has been reached, snagging must . cease

c) Waters Open to Snagging and Snagging Season.

- 1) Snagging for fish is permitted from September 15 through December 15 and from March 15 through May 15 within a 300 yard downstream limit below all locks and dams of the Illinois River, except for the area below the Peoria Lock and Dam where snagging is permitted year round
- 2) Snagging for fish is permitted from September 15 through December 15 and from March 15 through May 15 within a 300 yard downstream limit below all locks and dams of the Mississippi River between Illinois and Missouri, except for the Chain of Rocks low water dam at

Chouteau Island - Madison County, also known as Dam 27 at the Chain of Rocks -Madison County where no snagging is permitted. Snagging is permitted from 1/2 hour before sunrise to 1/2 hour after sunset daily, March 1 through April 15 within a 500 yard downstream limit below locks and dams on the Mississippi River between Illinois and Iowa.

- 3) Snagging for fish is permitted year-round within a 100 yard limit upstream or downstream of the dam at Horseshoe Lake in Alexander County.
- Snagging for chinook and coho salmon only is permitted from the following Lake Michigan shoreline areas from October 1 through December 31; however, no snagging is allowed at any time within 200 feet of a moored watercraft or as posted: A) Lincoln Park Lagoon from the Fullerton Av
 - enue Bridge to the southern end of the La-
 - goon. B) Waukegan Harbor (in North Harbor basin only). C) Winnetka Power Plant discharge area.

 - D) Jackson Harbor (Inner and Outer Harbors).
- d) Disposition of Snagged Salmon and Paddlefish. All snagged salmon and paddlefish must be removed from the area from which they are taken and disposed of properly, in accordance with Article 5, Section 5-5 of the Fish and Aquatic Life Code. (Source: Amended at 35 III. Reg. 4011, effective February 22, 2011)

SPORTFISH

Principal sport fish are the muskellunge, tiger muskie, northern pike, walleye, sauger, saugeye, largemouth bass, smallmouth bass, spotted bass, striped bass, hybrid striped bass, white bass, yel-low bass, bluegill, redear sunfish, rock bass, white crappie, black crappie, trout and salmon. These may be taken only with sport fishing devices by sport fishermen having sport fishing licenses. Other species such as paddlefish, catfish, yellow perch, freshwater drum and carp are considered both sport and commercial fish, and the means of taking and purposes for which they are taken prescribe the type of license required. Still other species are considered commercial fish, though when taken on sport fishing devices an angler must have a sport ishing license. A fourth category is endangered and threatened aquatic life. (See Endangered and Threatened Aquatic Life).

SPORTFISHING (HOOK AND LINE METHODS **UNDER A SPORTFISHING LICENSE)**

Length is measured from the tip of the snout to the end of the tail with the fish laid flat on a ruler, with the mouth of the fish closed and the tail lobes pressed together.

No fish species may be dressed (filleted or head and tail removed) on any waters to which length or bag limits are applicable. Regardless of where taken, no fish less than the specified minimum length or more than the daily harvest shall be possessed while taking from, or on, any waters to which length or bag limits and/or daily harvest limits apply. While taking from areas designated as Catch and Release Only", all catch and release species must be immediately released back into the waters from which taken.

SPORTFISHING LICENSE

A sport fishing license entitles an angler to harvest fish, crayfish, turtles or bullfrogs within limits denoted in the Statewide Harvest and Size Limits Table, except for endangered and threatened aquatic life. It is unlawful to sell any aquatic life, or parts thereof, taken by a sport fishing license. Aquatic life may be taken by hand or other legal devices permitted by the sport fishing license which includes: pole and line, bank pole and line, dip net throw line, trot line, buoyed device (jug fishing), or other legal devices not exceeding 50 hooks in total (except as noted under "Ice Fishing" section). Also permitted are legal-sized cast nets, shad scoops and minnow seines (see Baitfishing section). Smelt may be taken in Lake Michigan with legal size dip nets, gill nets and seines. Two untagged sport fishing devices are allowed; each device in excess of two must be tagged with the angler's name and address. If attached to a tree, the device must be attached only to the main trunk below the water line. All unattended devices must be marked with the angler's name, address and phone number.

Special fishing regulations at certain water areas prohibit the use of some devices or numbers of devices; please check the Site Specific Regulations which are contained in this document and are posted at various locations at the sites (boat ramps and site offices) where applicable.

STOCKING

Fish may be released into the waters from which they were taken, but permission from the Department of Natural Resources must be secured before releasing fish in other waters, except for private water owners. An owner of a body of water may release aquatic life found on the Aquatic Life Approved Species List into waters wholly upon his or her property so long as the aquatic life is purchased from a licensed Aquatic Life Dealer or Illinois Aquaculturist. Transporting aquatic life or natural water from a public water to private waters is prohibited. It is illegal to import, stock, or possess live diploid grass carp, silver carp, bighead carp or hybrid grass carp or any species not found on the Aquatic Life Approved Species List. A Restricted Species Transportation Permit must be secured from the Department of Natural Resources before importing or stocking triploid grass carp.

SUNFISH AS BAIT

There is nothing in the Illinois Fish Code which pro-hibits the use of legally taken sunfish as bait for an-other species of fish, but sunfish can only be used in the body of water from which they were taken. The sunfish must have been taken by a properly licensed sport fisherman using legal sportfishing devices. You must also observe all length limits and daily harvest limits both where the sunfish were taken and where they are being used as bait. Also, it is illegal to cut up or dress or be in possession of cut up or dressed fish on any body of water where there is a size limit for that particular species of fish. Examples of sunfish species legal for use as bait include bluegill, redear sunfish, green sunfish, longear sunfish, pumpkinseed sunfish, warmouth and their hybrids.

TAGGED FISH

Fisheries biologists attach tags to many fish for research purposes. Please report all tags found. If the fish is kept, return the tag to the address printed on the tag or the local fisheries office in your area. If a tagged fish is released, the tag should be reported but left in the fish in good condition. Information regarding the species of fish caught, the length and the weight of the fish, location captured, and the tag number, if present, should also be reported.

Sport fishermen are strongly advised to not tag or fin clip fish caught on state and/or public waters

In addition to tags, many trout and salmon stocked into Lake Michigan are marked by clipping off one or two fins. Sport fishermen harvesting any trout or salmon with only the adipose fin removed are asked to save the head which contains important information. The adipose fin is the small, fleshy fin found on the backs of trout and salmon between the dorsal fin and the tail. Please record the length and weight of the fish as well as the date and location where caught.

TAKE

To lure, kill, destroy, capture, gig or spear, trap or ensnare, or attempt to do so.

TRANSPORTING WATER, FISH, OR OTHER AQUATIC LIFE

It shall be unlawful to: 1) import or move live aquatic life without securing permission from the Department (bait purchased from a licensed bait shop may be transported); 2) remove natural water from waters of the State via bait bucket, livewell, baitwell, bilge, etc. 3) remove any watercraft, boat, boat trailer or other equipment from waters of the State without emptying and draining any bait bucket, livewell, baitwell, bilge, etc., or any other compartment capable of holding natural waters; and

4) use wild-trapped fishes as bait within the State of Illinois, other than in the waters where they were legally taken.

Private pond and lake owners may stock any aquatic life found on the Aquatic Life Approved Species List, so long as the aquatic life is purchased from a licensed Aquatic Life Dealer or Illinois Aquaculturist.

TROLLING

Trolling is permissible, provided the angler has not more than three poles and lines with not more than two hooks or lures on each, except in waters where there is a 2 pole and line only designation.

TROT AND TROLLEY LINES

Hooks on trot lines, throw lines and similar devices shall be spaced not less than 24 inches apart, except on trolley or power lines used in Lake Michigan. Trot, throw lines and similar devices are unlawful on "two pole and line fishing only" areas unless specifically authorized in the Site Specific Regulations section of this booklet. Fish taken by these methods must not exceed the statewide regulations (harvest limits and length limits). Trotlines and other legal hook and line devices shall not have more than 50 hooks and must be checked at least every 24 hours. Trotlines and other sportfishing devices left unattended must be tagged with the name, mailing address, and phone number of the operator. All required tags shall be in a position to be at all times exposed to public view.

TURTLES (Common Snapping Turtle only) and AMPHIBIANS (Bullfrogs only) Methods of Taking and Capture

Common snapping turtles (Chelydra serpentina) may be taken only by hand, hook and line, or bow and arrow except in the following Illinois counties where bowfishing for common snapping turtles is not permitted: Randolph, Perry, Franklin, Hamilton, White, Gallatin, Saline, Williamson, Jackson, Union, Johnson, Pope, Hardin, Massac, Pulaski, and Alexander,

The alligator snapping turtle (Macrochelys temminckii) is protected and may not be taken by any sport fishing method.

No person shall harvest common snapping turtles or any other reptile or amphibian by commercial fishing devices, including, hoop nets, traps or seines or by the use of firearms, air guns or gas guns.

All other species of unprotected reptiles and amphibians (excluding common snapping turtles and bullfrogs) may only be taken by hand. This shall not restrict the use of legally taken reptiles or amphibians as bait by sport fishermen

Any captured reptiles or amphibians which are not to be retained in the possession of the captor shall be immediately released at the site of capture, unless taken with a lethal method (such as bow and arrow, gig, spear, pitchfork) which does not permit "release with no harm". All such taken common snapping turtles and bullfrogs must be kept and counted in the daily harvest limit. No culling of such taken species is permitted.

No person shall harvest or possess any species of reptile or amphibian listed as endangered or threatened in Illinois (17 III. Adm. Code 1010 except as provided by 17 III. Adm. Code 1070).

Season

Common snapping turtles may be taken only between June 15 and October 15, both dates inclusive. Common snapping turtles and bullfrogs may not be taken by bowfishing tournament participants.

Daily Harvest and Possession Limits

The daily harvest limit for common snapping turtles is 2 with a possession limit of 4. The daily harvest limit for bullfrogs is 8 with a possession limit of 16.

For indigenous amphibian and reptile taxon, which may only be taken by hand, (excluding common snapping turtles and bullfrogs) the possession limit is 8 collectively with no more than 4 per taxa.

TWO POLE AND LINE FISHING ONLY

Refers to fishing with hook and line methods only excluding multiple hooks gear such as trot lines, bankpoles, or jugs. Commercial and bowfishing methods are permitted on public waters except as described in this digest and in Commercial Fishing Administrative Rule 830.

STATEWIDE SPORTFISHING REGULATIONS

AQUATIC LIFE	STATEWIDE CREEL AND SIZE LIMITS*
LARGEMOUTH BASS, SMALLMOUTH BASS, SPOTTED BASS	Daily harvest limit is 6 bass, either singly or in the aggregate, except as specified under Site Specific Regulations. In streams and rivers (excluding the main-stem of the Mississippi, Ohio, including the Golconda Marina and Wabash Rivers) the daily harvest can contain no more than 3 smallmouth bass. In rivers and streams and their tributaries statewide, except for the Mississippi, Ohio (including the Golconda Marina), Wabash and Illinois Rivers, Calumet River, Lake Calumet Connecting Channel, Calumet Sag Channel and navigable portions of the Grand Calumet River and Little Calumet River, all smallmouth bass must be immediately released between April 1 and June 15.
MUSKELLUNGE, NORTHERN PIKE AND THEIR HYBRIDS	All muskellunge and muskellunge hybrids (tiger muskie) taken must be 36 [°] in total length or longer, except as specified under Site Specific Regulations. No more than 1 muskellunge or muskellunge hybrid (tiger muskie) may be taken per day, except as specified under Site Specific Regulations. All northern pike taken must be 24 [°] in total length or longer, except in the Mississippi River and Ohio River where there is no size limit. No more than 3 northern pike may be taken per day, except as specified under Site Specific Regulations.
CRAPPIE (WHITE, BLACK OR HYBRID CRAPPIE)	There are no harvest or size limits except in those waters listed under Site Specific Regulations.
BLUEGILL, REDEAR SUNFISH, OTHER SUNFISH	There are no harvest or size limits except in those waters listed under Site Specific Regulations.
PADDLEFISH	Daily harvest limit is 2 paddlefish. Please refer to Site Specific Regulations for the Mississippi River between Illinois and Iowa and the Mississippi River between Illinois and Missouri.
ALLIGATOR GAR	Harvest limit is 1 alligator gar per 24 hours.
STRIPED BASS (OCEAN ROCKFISH), WHITE BASS, YELLOW BASS AND HYBRIDS	There are no daily harvest limits or minimum size limits for striped bass (ocean rockfish), white bass, yellow bass and their hybrids, which are less than 17" in total length, except in those waters listed under Site Specific Regulations. For these fish 17" in total length or longer, the daily limit is 3 fish, either singly or in the aggregate, except in the Mississippi River between Illinois and Missouri where there is a 30 fish daily harvest limit for all striped, white, yellow or hybrid striped bass. In the Mississippi River between Illinois and Iowa, there is a 25 fish daily harvest on striped bass, white bass, yellow bass and their hybrids, either singly or in the aggregate.
TROUT AND SALMON	Daily harvest limit is 5 trout or salmon, either singly or in the aggregate.
WALLEYE, SAUGER OR THEIR HYBRID	All walleye, sauger, or their hybrid (saugeye) taken must be 14 [°] in total length or longer, except in the Mississippi River, Wabash River, or as specified under Site Specific Regulations. Daily harvest limit is 6 walleye, sauger or their hybrid, either singly or in the aggregate, except in those waters listed under Site Specific Regulations.
LAKE STURGEON	Protected; No possession.
INJURIOUS SPECIES	For injurious species, as described in 17 Ill. Adm. Code 805, there are no harvest or size limits. Possession of live specimens, progeny thereof, viable eggs, or gametes is prohibited.
COMMON SNAPPING TURTLES AND BULLFROGS	Season: June 15 to October 15, both dates inclusive. The daily harvest limit for common snapping turtles is 2 with a possession limit of 4. The daily harvest limit for bullfrogs is 8 with a possession limit of 16. Indigenous Amphibian and Reptile taxa (excluding common snapping turtles and bullfrogs) possession limit is 8 collectively with no more than 4 per taxa.

*The above are statewide sportfish regulations. Specific water areas may have sportfish regulations which differ and are more restrictive. Please check the Site Specific Sportfish Regulations which follow and are posted (at boat launches and at site offices) at each water area where applicable. State Endangered and Threatened Species may not be taken for any purpose.

SITE SPECIFIC SPORTFISHING REGULATIONS

Fishing regulations, including species of fish, amphibian (bullfrog), or reptile (common snapping turtle), fishing methods and daily harvest limits are listed for each water area. The numbers in parentheses refer to the corresponding numbered definitions appearing on pages 10 and 11. If a water area is not listed, or if a specific species is not listed, then statewide restrictions apply. Check the bulletin boards at the specific site for any emergency changes to regulations.

The Department of Natural Resources prefers not to limit fishing opportunities unless it's needed to sustain quality fishing or protect the fisheries resources found in a particular water body. Increasing numbers of people participating in fishing, coupled with more sophisticated electronids and angling methods, place enourmous pressure on existing fisheries resources in Illinois.

In order to offset intense fishing pressure on Illinois waters, fisheries managers study both fish populations and angler harvest characteristics to identify potential overharvest issues. If determined necessary, a special regulation to restrict angler harvest may be implemented to improve the structure and abundance of the fish population, potential overharvest issues

Various special regulations are used by fisheries managers to restrict angler harvest. A **MINIMUM LENGTH LIMIT** means that fish below a designated length must be released immediately. A **PROTECTED SLOT LENGTH LIMIT** means that fish within a designated length range must be released immediately. A **DAILY HARVEST LIMIT** means that no more than a maximum number fish may be taken daily. If a daily harvest limit covers more than one fish species, the number of fish permitted to be taken includes all fish species covered by the regulation added together (in the aggregate). A **TWO POLE AND LINE FISHING ONLY** regulation permits the angler to harvest fish with no more than two poles with no more than two hooks or lures per line. Also permitted (unless otherwise noted) are legal-sized cast nets, shad scoops and minnow seines to collect shad, minnows, and crayfish to use as bait. Bullfrogs may be taken by hand, gig, pitchfork, spear, landing net, and hook and line during bullfrog season.

ON WATERS WITHOUT THE TWO POLES AND LINES FISHING ONLY

restriction, up to 50 hooks in total may be used legally on devices permitted under a sport fishing license. Legal devices include: bank poles and lines, dip nets, throw lines, trot lines, buoyed devices (jug fishing), gigs, spears, bow and arrow, and bow and arrow devices. No more than two untagged sport fishing devices (no more than 50 hooks total) under the angler's immediate control are allowed. Each legal device more than two, up to 50 hooks total, must be tagged with the angler's name and address. If attached to a tree, the device must be attached to the main trunk below the water line.

A **CLOSED SEASON** means that fish may not be taken between the specified dates. Waters receiving catchable rainbow trout have closed seasons (spring and/or fall). A closed season prohibiting harvest of rainbow trout is necessary in order for the State to have the trout stocked and permit all sport fishermen to have an equal opportunity to harvest fish on "opening day."

SITE SPECIFIC REGULATIONS are listed by water area affected. The coverage of the regulation is dictated by the extent of the water area listed and not by the county. In some cases, regulations for a given water area or site may extend beyond the counties listed. The counties listed refer to the location of the dam or outfall for impoundments or mouths of small streams. Since large rivers or streams usually flow through many counties, the term "Multiple" is used rather than listing all counties where the large stream or river flows.

10

SITE SPECIFIC SPORTFISHING REGULATIONS DEFINITIONS

SITE SPECIFIC REGULATION CODES IN PARENTHESES - The subsections listed below are referred to by number in the Site Specific Regulations listed. Water areas listed in that section may have numbers in parenthesis which refer to definitions listed below.

SECTION 810.37 DEFINITIONS FOR SITE SPECIFIC SPORTFISHING REGULATIONS

- a) Site Specific Regulations are listed by water area affected. The coverage of the regulation is dictated by the extent of the water area listed and not by the county. In some cases, regulations for a given water area or site may extend beyond the counties listed. The counties listed refer to the location of the dam or outfall for impoundments or mouths of small streams. Since large rivers or streams usually flow through many counties, the term "Multiple" is used rather than listing all counties where the large stream or river flows.
- b) The following subsections are referred to by number in Section 810.45. Each water area listed in Section 810.45 has numbers in parentheses that explain all of the restrictions or special provisions in this Section that apply to that water area.
- 1) Sport fishermen must not use more than two poles and each pole must not have more than two hooks or lures attached while fishing, except that legal size cast nets, (in accordance with subsection 810.50(a)(1)) shad scoops, and minnow seines may be used to obtain shad, minnows, and crayfish to use as bait, provided that they are not sold, and except that bullfrogs may be taken by hand, gig, pitchfork, spear, landing net, and hook and line during bullfrog season. Bowfishing is prohibited unless otherwise noted in this digest.
- 2) All jugs set in a body of water shall be under the immediate supervision of the fisherman. Immediate supervision shall be defined as the fisherman being on the water where the jugs are set and readily available to identify jugs to law enforcement officers.
- 3) All largemouth and smallmouth bass taken must be less than 12 inches in total length or greater than or equal to 15 inches in total length.
- 4) Sport fishermen shall be allowed to use trotlines, jugs, and by hand, except that sport fishermen may not submerge any pole or similar object to take or locate any fish and the use and aid of underwater breathing devices is prohibited. West of Wolf Creek Road, fishing from boats is permitted all year. Trotlines/jugs must be removed from sunrise until sunset from Memorial Day through Labor Day. East of Wolf Creek Road, fishing from boats is permitted all year only at the Wolf Creek and Route 148 causeways. On the entire lake, jugs and trotlines must be checked daily and must be removed on the last day they are used. It is illegal to use stakes to anchor any trotlines; they must be anchored only with portable weights and must be removed on the last day they are used. The taking of carp, carpsuckers, shad, drum, buffalo, gar, bowfin and suckers with spear, gig, bow and arrow or archery device is permissible.
- Sport fishermen may harvest carp, carpsuckers, buffalo, gar, bowfin and suckers by pitchfork, gigs, bow and arrow or bow and arrow devices.
- Sport fishing is allowed in the Fox River south of the Illinois-Wisconsin line to the Algonquin Dam and the Nippersink Creek upstream to the Wilmot Road Bridge.
- Sport fishermen may harvest carp, buffalo, suckers and gar by bow and arrow or bow and arrow devices, gigs or spears during May and June.
- Daily harvest limit includes striped bass, white bass, yellow bass and hybrid striped bass either singly or in the aggregate.
- Catch and Release Fishing Only means that fish (all or identified species) caught must be immediately released alive and in good condition back into the water from which they came.
- 10) It shall be illegal to possess trout during the period of October 1 to 5 a.m. on the third Saturday in October (both dates inclusive) that were caught during that period.
- 11) It shall be illegal to possess trout during the period of March 15 to 5 a.m. on the first Saturday in April (both dates inclusive) that were caught during that period.
- 12) Daily harvest limit for largemouth and smallmouth bass, either singly or in the aggregate, shall not exceed six fish, no more than one of which may be greater than or equal to 15 inches in total length and five may be less than 12 inches.



- 13) Jug fishing is permitted from the hours of sunset to sunrise and carp and buffalo may be taken by bow and arrow devices from May 1 through September 30. All jugs must have owner's/user's name and complete address affixed.
- 14) Daily harvest limit includes all fish species (either singly or in the aggregate) caught within each of the following fish groupings.
 - A) Largemouth or smallmouth bass
 - B) Walleye, sauger, or their hybrid
 - C) Bluegill, redear sunfish, or pumpkinseed, or hybrid sunfish
 - D) Channel or blue catfish
- Daily harvest limit includes white, black or hybrid crappie either singly or in the aggregate.
- 16) Daily harvest limit includes striped bass, white bass and hybrid striped bass either singly or in the aggregate.
- 17) Daily harvest limit shall not exceed 10 fish, no more than three of which may be greater than or equal to 17 inches in total length.
- 18) Clinton Lake Sport fishermen shall be allowed to use trotlines, jugs and bank poles in the portions of the lake that lie north of the Route 54 Railroad Bridge and northeast of the Route 48 Bridge. Sport fishermen may harvest carp, carpsuckers and buffalo by bow and arrow, bow and arrow devices, gigs and spears on the entire lake, but not within 150 feet of any boat ramp, dock, beach or other developed recreation areas. All jugs and trotlines set in a body of water shall be under the immediate supervision of the angler.
- 19) It shall be unlawful to enter upon a designated duck hunting area between sunset of the Sunday immediately preceding opening day of regular duck season through the day before regular duck season and Canada goose season as posted at the site, or to fish on such areas during the regular duck season except in areas posted as open to fishing. It shall be unlawful to enter upon areas designated as waterfowl rest areas or refuges from two weeks prior to the start of the regular duck season through the end of duck and Canada goose season.
- 20) Carlyle Lake (including its tributary streams and those portions of the Kaskaskia River and Hurricane Creek up to the U.S. Army Corps of Engineers Carlyle Lake Project boundaries), U.S. Army Corps of Engineers, Bond, Clinton and Fayette Counties. Does not include the tailwaters. Sport fishermen may not use a minnow seine, cast net or shad scoop for bait collecting between U.S. Route 50 and the Carlyle Lake dam and spillway.
- 21) Lake Shelbyville (including its tributary streams and those portions of the West Okaw and Kaskaskia Rivers to the extent of the Lake Shelbyville Project boundaries – including parts of the Lake Shelbyville State Fish and Wildlife Area, except ponds), U.S. Army Corps of Engineers, Shelby and Moultrie Counties. Does not include the tailwater, except for the 48 inches total length and live bait rig requirement for muskellunge (see subsections (b)(40) and (43)).
- 22) Rend Lake (including its tributary streams and those portions of the Big Muddy and Casey Fork Rivers up to the Rend Lake Project boundaries), Rend Lake Project Ponds, U.S. Army Corps of Engineers, Franklin and Jefferson Counties. Does not include tailwaters. Sport fishermen may not use a minnow seine, cast net, or shad scoop for bait collecting within 1,000 yards downstream of the Rend Lake Dam and Spillway.

SITE SPECIFIC SPORTFISHING REGULATIONS DEFINITIONS

- 23) Daily harvest limit for black, white or hybrid crappies, singly or in the aggregate, shall not exceed 20 fish, no more than 10 of which may be less than 10 inches in total length and no more than 10 of which may be greater than or equal to10 inches in total length.
- 24) 15 inch minimum length limit for walleye with no possession of walleye greater than or equal to 20 inches and less than 27 inches in total length – protected slot length limit.
- 25) Daily harvest limit for largemouth or smallmouth bass, singly or in the aggregate, shall not exceed three fish per day, no more than one of which may greater than or equal to 15 inches in total length and no more than two of which may be less than 15 inches in total length.
- Lake Vermilion Trotline and jug fishing allowed north of Boiling Springs Road.
- 27) Bank fishing is prohibited. Boat fishing is permitted May 1 through August 31 during the hours of 2:00 p.m. to 8:00 p.m. See site for additional regulations and exact opening and closing dates.
- 28) Trotlines may be set within 300 feet from shore.
- 29) Carp, buffalo, suckers and carpsuckers may be taken by means of pitchfork and gigs (no bow and arrow devices).
- 30) Fishing is permitted from March 15 through September 30, both dates inclusive, from sunrise to sunset. Fishing during all other times of the year is illegal and not permitted.
- 31) Daily harvest limit for largemouth or smallmouth bass, singly or in the aggregate, shall not exceed three fish daily, no more than one of which may be greater than or equal to 15 inches in total length and no more than two of which may be less than 12 inches in total length.
- 32) Daily harvest limit of striped bass, white bass, yellow bass and hybrid striped bass, singly or in the aggregate, shall not exceed four fish per day, which must be greater than or equal to 15 inches in total length.
- 33) It shall be unlawful to trespass upon a designated waterfowl hunting area during the seven days prior to the regular duck season, or to fish on such areas during the regular duck and Canada goose season except in areas posted as open to fishing. It shall be unlawful to trespass upon areas designated as waterfowl rest areas or refuges from two weeks prior to the start of the regular duck season through the end of duck and Canada goose season.
- 34) Sport fishermen may harvest carp, buffalo, suckers and gar by bow and arrow or bow and arrow devices, gigs or spears from May 1 through August 31.
- 35) 14 inch minimum length limit for walleye, sauger or hybrid walleye, either singly or in the aggregate, with no possession of fish greater than or equal to 18 inches and less than 24 inches in total length. There is a four fish daily harvest limit of which only one can be greater than or equal to 24 inches in total length.
- 36) Sport fishermen may not use a minnow seine, minnow trap, cast net or shad scoop for bait collecting in the following water areas:

Charleston Lower Channel Lake tailwaters from that portion of the Embarras River from the Charleston Lower Channel Lake Dam downstream to the Route 130 Bridge.

Clinton Lake tailwaters from that portion of Salt Creek from the Clinton Dam downstream to the Route 10 Bridge.

Cook County Forest Preserve District Waters (except in the Des Plaines River).

Lake Decatur tailwaters from that portion of the Sangamon River from the Lake Decatur Dam downstream to the Route 48 Bridge.

- 37) Daily harvest limit for smallmouth bass shall not exceed three fish, no more than one of which may be greater than or equal to 18 inches in total length and two may be less than 12 inches in total length.
- 38) Daily harvest limit for largemouth and smallmouth bass, either singly or in the aggregate, shall not exceed six fish, no more than one of which may be greater than or equal to 18 inches in total length and five may be less than 14 inches.
- 39) Powerton Lake shall be closed to boat traffic, except for legal waterfowl hunters, from one week prior to regular waterfowl season to February 15, and closed to all unauthorized entry during the regular goose and duck season.

40) The 48 inch total length limit on pure muskellunge applies to that body of water listed as well as any tailwaters as defined below:

Evergreen Lake (McLean County) – including the portion of Six Mile Creek below the Evergreen Lake Dam downstream to its confluence with the Mackinaw River.

Fox Chain O'Lakes (Lake/McHenry Counties) – including the Fox River south of the Wisconsin-Illinois boundary to the McHenry Dam and the Nippersink Creek upstream to the Wilmot Road Bridge.

Kinkaid Lake (Jackson County) – including the portion of Kinkaid Creek below the Kinkaid Lake Dam downstream to the Route 149 Bridge.

Lake Shelbyville (Moultrie/Shelby Counties) – including the portion of the Kaskaskia River below the Lake Shelbyville Dam downstream to the State Route 128 Road Bridge near Cowden.

Otter Lake (Macoupin County) – including the portion of Otter Creek below Otter Lake Dam downstream to its confluence with East Otter Creek.

Pierce Lake (Winnebago County) – including the portion of Willow Creek below the Pierce Lake Dam downstream to Forest Hills Road.

- 41) It shall be unlawful to enter upon areas designated as waterfowl hunting areas during the 10 days prior to the start of the regular duck season, or to fish on such areas during the regular duck season except in areas posted as open to fishing. It shall be unlawful to enter upon areas designated as waterfowl rest areas or refuges from 10 days prior to the start of the regular duck season through the end of duck and Canada goose season.
- 42) During duck season, walk-in only access for fishing from the bank is permitted after 1:00 p.m.
- 43) When using live bait, all live bait in excess of 8 inches in total length shall be rigged with a quick set rig. The hook shall be immediately set upon the strike. A quick set rig is defined as follows: a live bait rig with up to two treble hooks attached anywhere on the live bait; single hooks are prohibited. This subsection (b)(43) does not apply to trotlines, jug lines, etc., if allowed on the lake.
- 44) Sport fishermen may harvest carp from boat by bow and arrow and bow and arrow devices, but not within 150 feet of any developed recreation areas.
- 45) Sport fishermen may harvest carp, buffalo, suckers and gar by bow and arrow devices, gigs or spears (except during waterfowl season) but not within 200 yards of any developed recreational areas.
- 46) Daily harvest limit for largemouth and smallmouth bass, either singly or in the aggregate, shall not exceed three fish, no more than one of which may be greater than or equal to 18 inches in total length and two may be less than 12 inches.
- 47) 14 inch minimum length limit for walleye, sauger or hybrid walleye, either singly or in the aggregate with no possession of fish greater than or equal to18 inches or less than 26 inches in total length. There is a three fish daily harvest limit of which only one fish can be greater than or equal to 26 inches in total length.
- 48) Sport fishermen may harvest carp, buffalo, suckers and gar by bow and arrow or bow and arrow devices, gigs or spears, except when closed under site regulations (17 III. Adm. Code 110) and posted on site.
- 49) Length limit regulation exemptions for fishing tournaments may be allowed for any fish species found in water body.
- 50) Daily harvest limit for largemouth or smallmouth bass, singly or in the aggregate, shall not exceed 3 fish daily, no more than one of which may be greater than or equal to 18 inches in total length and no more than 2 of which may be less than 14 inches in total length.
- 51) Lake Decatur, (including all boundaries within the City of Decatur) from the dam to the Sangamon River at Macon County Highway 25 (North Oakley Road) and the area west of Baltimore Ave. Does not include the tailwater.
- 52) Daily harvest for muskellunge shall not exceed 1 fish greater than or equal to 36 inches, but less than 42 inches, or 1 fish greater than or equal to 48 inches in total length.
- 53) The daily harvest limit for yellow perch shall not exceed 15 fish in the combined waters of Lake Michigan, Calumet River and Chicago River, including its North Branch, South Branch and the North Shore Channel.

COUNTY	WATER AREA	COUNTY	WATER AREA
Adams	Arrowhead Heights Lake		Germantown Lake
	Siloam Springs Lake		Homer Guthrie Pond – Eldon Hazlet State Park
Alexander	Horseshoe Lake – Alexander Co.	Clinton/Bond/ Fayette	Carlyle Lake
Bond	Governor Bond Lake		
	Patriot's Park Lake	Coles	Campus Pond – Eastern Illinois University
	Pocahontas Park Ponds		Charleston Lower Channel Lake
Boone	Belvidere Ponds		Charleston Side Channel Lake
	Blue Pond		Coles County Airport Lake
	Little Casters Pond		Fox Ridge State Park (see also Hurricane Pond, Wilderness Pond and Ridge Lake)
	Island Pond		Hurricane Pond
	Mill Race Ponds		
Brown	Mill Race Fonds		Lake Mattoon
biowii	C C		Lake Paradise
	Siloam Springs State Park Buckhorn Unit Waters		Lincoln Log Cabin Pond
Bureau	Donnelley State Wildlife Area		Oakland City Lake
	Hormel Pond		Ridge Lake
	Mautino Fish and Wildlife Area		Wilderness Pond
Calhoun	Batchtown Wildlife Management Area	Cook	Auburn Park Lagoon
	Calhoun Point Wildlife Management Area		Axehead Lake
	Fuller Lake		Beck Lake
	Godar-Diamond/Hurricane Island Wildlife		Belleau Lake
	Management Area		Bullfrog Lake
	Helmbold Slough		Busse Lake
	Red's Landing Wildlife Management Area		Calumet River
	Riprap Landing		Cermack Quarry
Cass	Jim Edgar/Panther Creek Fish and Wildlife Area – Drake Lake		Chicago River (including its North Branch, South Branc and the North Shore Channel)
	Jim Edgar/Panther Creek Fish and Wildlife Area, Prairie		Columbus Park Lagoon
	Lake and all Ponds		Commissioners Park Pond
	Jim Edgar/Panther Creek Fish and Wildlife Area, Gridley Road Lake		Cook Co. Forest Preserve District Lakes
	Meredosia Lake – Cass County Portion		Des Plaines River Basin (Hoffman Dam to 47 Street Bridge, including tributaries)
	Meredosia Lake – Cass County Portion Only (meandered waters only)		Douglas Park Lagoon
Champaign	Champaign Park District Lakes (Kaufman Lake, Heritage		Flatfoot Lake
	Lake, and Mattis Lake)		Garfield Park Lagoon
	Crystal Lake		Gompers Park Lagoon
	Homer Lake		Heritage Quarries
	Lake of the Woods & Elk's Pond		Horsetail Lake
	Middle Fork Forest Preserve Pond		Humbolt Park Lagoon
	River Bend Forest Preserve Lakes (Sunset Lake and Shadow Lake)		Jackson Park (Columbia Basin) Lagoon Lake Opeka
Christian	Kincaid City Reservoir		Lake Owen
	Lake Taylorville		Lake Shermerville
	Taylorville Park District Pond		Lincoln Park North Lagoon
Christian/Sangamo			Lincoln Park South Lagoon
Clark	Casey Park Pond		Maple Lake
	Lincoln Trail Lake		Marquette Park Lagoon
	Mill Creek Lake		McKinley Park Lagoon
Clay			
Clinton	Charlie Brown Lake & Pond		Palmissano Pond (Stern's Park Quarry)
Similon	Breese JC's Park Pond		Riis Park Lagoon
	Eldon Hazlet State Park (See Also Carlyle Lake)		Sag Quarry East
			Schiller Pond Sherman Park Lagoon

COUNTY	WATER AREA	COUNTY	WATER AREA
	Skokie Lagoons		Fulton County Camping and Recreation Area Waters
	Tampier Lake		Rice Lake Fish and Wildlife Area
	Wampum Lake	Gallatin	Omaha City Reservoir
	Washington Park Lagoon		Omaha Township Reservoir
	William W. Powers Conservation Area		Shawnee National Forest – Pounds Hollow Lake
	Wolf Lake, William W. Powers Conservation Area	Greene	Roodhouse Park Lake
rawford	Crawford Co. State Fish and Wildlife Area – Picnic Pond		Greenfield City Lake
	Crawford Co. State Fish and Wildlife Area Ponds		White Hall City Lake
	Oblong Lake	Grundy	Heidecke Lake (41)
umberland	Lake Mattoon	Grundy/Kankakee/	
	Montrose Lake	Will	Mazonia Lakes & Ponds (excluding Ponderosa Lake)
	Toledo Reservoir	Grundy/LaSalle/	
eKalb	Shabbona Lake	Will	Illinois & Michigan Canal
ertaib	Storm Lake	Hamilton	Dolan Lake
eWitt	Clinton Lake		McLeansboro City Lakes
evvill		Hamilton/Jefferson	Ten Mile Creek Lakes
	Weldon Springs Lake	Hancock	Carthage Lake
ouglas	Tuscola City Lake		Horton Lake
	Villa Grove East Lake	Hardin	Shawnee National Forest – Tecumseh Lake
	Villa Grove West Lake		Shawnee National Forest – Whoopie Cat Lake
	Walnut Point Lake	Henderson	Gladstone Lake
uPage	DuPage River – West Branch (between the dams located in the McDowell Grove Forest Preserve and		Henderson Creek State Fish and Wildlife Area
	the Warrenville Grove Forest Preserve)	Henry	Andover Lake
	Elliott Lake		Johnson Sauk Trail Lake & Pond
	Forest Preserve District of Dupage County Lakes and Ponds	Iroquois	Watseka City Ponds (Clements Pond, Kapers Pond an
	Fox Valley Park District Lakes and Ponds		Municipal Center Pond)
	Mallard Lake	Jackson and Union	Giant City Park Ponds
	Silver Lake	Jackson	Burning Star State Fish and Wildlife Area
dgar	Paris East & West Lakes		Campbell Pond Wildlife Management Area
dwards	West Salem Reservoir		Campus Lake – Southern Illinois University
ffingham	Altamont Reservoir		Carbondale City Reservoir
	Dieterich Park Pond		Cedar Lake and Little Cedar Lake
	Lake Sara		Kinkaid Lake
ayette	Lake Vellie		Lake Murphysboro
ayelle	Ramsey Lake		Shawnee National Forest – Little Cedar Lake
	-		Shawnee National Forest – Turkey Bayou
	Ramsey Lake State Park Ponds	Jasper	Newton Lake
	Tower Lake (St. Elmo South Lake)		Sam Parr Lake
	Vandalia Lake	Jefferson	Mt. Vernon City Park Lake
ranklin and efferson	Rend Lake		Mt. Vernon Game Farm Pond
cherson	Rend Lake Project Ponds – Jackie Branch Pond, Ina N.	Jersey	Crull Impoundment Wildlife Management Area
	Borrow Pit, Green Heron Pond, North Marcum	oersey	Glades – 12 Mile Island Wildlife Management Area
	Campground Pond		Stump Lake Wildlife Management Area
ranklin	Buckner City Reservoir	Jo Daviess	Apple River (within Apple River Canyon State Park and
	Christopher Old City Lake	00 001635	Satellite Boundaries)
	Sesser City Lake		Apple River and tributaries
	West Frankfort New City Lake		Hanover Lake – Apple River Canyon State Park
	West Frankfort Old City Lake	Johnson	Ferne Clyffe Lake
ulton	Anderson Lake Fish and Wildlife Area		Shawnee National Forest – Dutchman Lake
	Canton Lake		Shawnee National Forest – Little Cache #1
	Double "T" State Fish and Wildlife Area	Johnson/Pulaski	
	Emiquon Preserve – Thompson Lake	Johnson/Pulaski	Cypress Creek National Wildlife Refuge – Cache River from Rt. 37 to Rt. 51 in Ullin

COUNTY	WATER AREA	COUNTY	WATER AREA
Johnson/Pulaski/		Logan	Ed Madigan State Park Pond
Union	Cypress Creek National Wildlife Refuge - All Ponds	Logun	Mt. Pulaski Park District Lake
Kane	Forest Preserve District of Kane County lakes and Ponds	Macon	Decatur Park Dist. Ponds
	Fox Valley Park District Lakes and Ponds	Macon	Fairview Park – Dreamland Pond
Kankakee	Bird Park Quarry		Fletcher Park Pond
	Eagle Lake		Lake Decatur
	Heiland Lakes		
	Monster Lake		Macon County Conservation District Ponds (see also Roc Springs Pond and Rock Springs Bike Trail Pond)
	Perry Farm Pond		Rock Springs Bike Trail Pond
	Rock Creek		Rock Springs Pond
	Ponderosa Lake		Sportsman's Club Pond
	Wilderness Area	Macoupin	Beaver Dam Lake
Kendall	Foli Park Pond	maooupin	Bunker Hill Lake
Condum	Kendall Co. Lake #1		Carlinville Lake #1
	Silver Springs S.P. (Big Lake) & Ponds		Carlinville Lake #2
۲nox			
Anox .	Buffalo Prairie Pheasant Habitat Area Lakes and Ponds (Buffalo Lake South, Buffalo Lake North, Buffalo Pond		Gillespie New City Lake
	Northwest, Buffalo Wetland)		Gillespie Old City Lake
	Lake Storey		Mt. Olive City Lakes (Old and New)
	Snakeden Hollow State Fish and Wildlife Area – McMaster		Otter Lake
	Lake & Other Site Waters		Palmyra – Modesto Water Commission Lake
ake and McHenry	Fox Chain O'Lakes (including the Fox River south of	Madison	Staunton City Lake
	the Wisconsin-Illinois boundary to the Algonquin Dam and the Nippersink Creek upstream to the Wilmot		Belk Park Pond
	Road Bridge) (6) (Applies to Grass Lake and		Gordon F. More Park Lake
	Nippersink Lake State Managed Blind Areas Only)		Highland Old City Lake
.ake	Banana Lake		Horseshoe Lake – Madison County
	Bevier Lagoon		Marine Heritage Lake
	Diamond Lake		Silver Lake
	Fox River Marina		Tri-Township Park Pond
	Gages Lake	Madison/Jersey	Piasa
	Grayslake Park District (Grayslake and Park Ponds)	Marion	Boston Pond
	Illinois Beach State Park Ponds		Centralia Foundation Park Catfish Pond
	Lake Co. Forest Preserve District Lakes (except Independence Grove Lake)		Centralia Lake
	Mundelein Park District Ponds Sand Lake		Forbes State Lake (including Forbes State Lake tailwaters and that portion of Lost Fork Creek within Stephen A. Forbes State Park)
			Forbes State Park Ponds
	Sterling Lake		Kinmundy Reservoir
	Turner Lake		Old Kinmundy Reservoir
aka/Caal-	Valley Lake		Raccoon Lake
.ake/Cook	Lake Michigan (Illinois Portion)		Salem Reservoir
₋aSalle	Bakers Lake	Marshall	Marshall County Conservation Area – Sparland Unit
	Coal Miner's Park Pond	inal Stiall	Marshall County Conservation Area – Spanand Onic Marshall County Conservation Area (Fishing Ditch)
	Illinois River – Starved Rock Pool	Magan	, , ,
	Lake Kakusha	Mason	Chautauqua Lake North and South Pools
	Lake Mendota	Mason/Cass/ Schuyler/Menard	Sanganois Conservation Area (33) (42)
	LaSalle Lake	Massac	Fairgrounds Pond – Fort Massac State Park
	Matthiessen Lake	massac	Mermet State Lake
	Starved Rock State Park	MaDanaush	
awrence	Embarras River Bottoms State Habitat Area	McDonough	Argyle Lake
	Red Hills Lake		Spring Lake
Lee	Franklin Creek (within the boundaries of Franklin Creek	McHenry	Defiance Lake
	State Natural Area) Franklin Creek Mill Pond – Franklin Creek State Park		Fox River (at Moraine Hills State Park and Dam and on Bolger Lock and Dam Properties)

COUNTY	WATER AREA	COUNTY	WATER AREA
	Lake Atwood		Shawnee National Forest Lakes and Ponds less than 10 acres
	McCullom Lake	Ogle	Lake Sule
	McHenry County Conservation District Lakes and Ponds	ogic	Pine Creek
	Piscasaw Creek Three Oaks South Lake		Pine Creek (within the boundaries of White Pines Forest
McLean	Bloomington Park District Lakes (Anglers Lake, Holiday		State Park)
	Lake, Miller Park Lake, Tipton Lake and White	-	Spring Pond
	Oaks Lake)	Peoria	Charter Oak North – Peoria Park District Lake
	Boyd-Wesley Park Pond		Charter Oak South – Peoria Park District Pond
	Chenoa City Lake		Glen Oak Park Lagoon
	Dawson Lake & Park Ponds		Jubilee College State Park Pond
	Evergreen Lake	Peoria/Fulton	Banner Marsh Lake & Ponds
	Heyworth Centennial Lake	Perry	DuQuoin City Lake
	Lake Bloomington		DuQuoin State Fair Grounds – All Lakes and Ponds
	Miller Park Lake		Pinckneyville Lake
Monroe	Valmeyer Lake		Pyramid State Park – Blue Wing Lake, Green Wing
Montgomery	Coffeen Lake		Lake, Goldeneye Lake and Mallard Lake
	Coffeen Upland Management Pond		Pyramid State Park – Captain, Denmark, Galum and East Conant Areas – All Lakes and Ponds except Blue
	Glen Shoals Lake		Wing Lake, Green Wing Lake, Goldeneye Lake and
	Hillsboro Old City Lake		Mallard Lake
	Litchfield City Lake		Pyramid State Park Lakes & Ponds (excluding Captain,
	Lou Yeager Lake		Denmark, Galum and East Conant Areas)
	Walton Park Lake	Pike	Pittsfield City Lake
Morgan	Ashland City Old Reservoir		King Park Lagoon
-	Ashland City Reservoir	Pope	Shawnee National Forest – Bay Creek Lake #5 and #8 (Sugar Creek Lake)
	Lake Jacksonville		Shawnee National Forest – Lake Glendale
	Mauvaise Terre/Morgan Lake		Shawnee National Forest – One Horse Gap Lake
	Waverly Lake	Pulaski/Johnson	Cache River State Natural Area
Moultrie	Woods Lake	Putnam	Hennepin-Hopper Lakes
	Wyman Lake	Randolph	Baldwin Lake
Moultrie/Shelby	Lake Shelbyville (21)	Kandolph	Coulterville City Lake
	Lake Shelbyville – U.S. Army Corps of Engineers		Randolph County Lake
	Project Ponds and Lake Shelbyville State Fish and Wildlife Management Area Ponds		Route 154 Day Use Pond
Multiple	Fox River, Algonquin Dam to confluence with the		Sparta "T" Lake
maniple	Illinois River, including tributaries		•
	Hennepin Canal – Mainline & Feeder		Sparta City Lakes
	Illinois River		Sparta City Reservoir (South)
	Iroquois & Kankakee Rivers and their Tributaries		Sparta World Shooting and Recreational Complex – Derby Lake
	Kankakee River (from the Kankakee Dam to the mouth		Sparta World Shooting and Recreational Complex Lakes
	of the Kankakee River, including tributaries)		Turkey Bluff Ponds
	Kankakee-Iroquois Rivers and their Tributaries	Richland	Borah Lake
	Kishwaukee River and South Branch of Kishwaukee River and Tributaries		East Fork Lake
	Mississippi River (between IL & IA)		Vernor Lake
	Mississippi River (between IL & MO)	Rock Island	Lake George
	Mississippi River Pools 16, 17, 18, 21, 22, 24		Prospect Pond
	Mississippi River Pools 25 and 26		Riverside Park Lagoon
	Ohio River – Smithland Pool Tributary Streams (in Pope/ Hardin/Gallatin Counties, excluding Wabash River and		Rock River, from the Sears and Steel Dam downstream to confluence of the Mississippi River
	Saline River Above Route 1 Bridge)	Saline	Harrisburg New City Reservoir
	Ohio River (between Illinois & Kentucky)		Jones Lake Trout Pond
	Rock River, Wisconsin State Line downstream to confluence of the Mississippi River, including tributaries		Jones State Lake Sahara Woods Fish and Wildlife Area

COUNTY	WATER AREA	COUNTY	WATER AREA
Sangamon	Conservation World Ponds	Washington	Nashville City Lake
-	Illinois Department of Transportation Lake		Washington County Lake
	Lake Springfield	Wayne	Sam Dale Lake
	Lake Williamsville		Sam Dale Trout Pond
	Loami Reservoir	White	Burrells Wood Park Pond
	Mechanicsburg Park Pond		Norris City Reservoir
	Rochester Park Pond	Whiteside	Carlton Silt Basin
	Southwind Park Pond		Centennial Park Pond
	Washington Park Pond		Lake Carlton
chuyler	Schuy-Rush Lake		Lake Sinnissippi
onayion	Weinberg-King Pond	Will	Braidwood Lake, Braidwood State Fish and Wildlife
helby and			Area (41)
hristian	Pana Lake		Indian Boundary South Pond
helby	Forest Park Lagoon		Lake Chaminwood
	Hidden Springs State Forest Pond		Lake Milliken
	Lake Mattoon		Lake Strini
st. Clair	Peabody River King, Pit #3 Lakes and Ponds (see also Willow Lake for additional regulations)		Monee Reservoir
	Frank Holten Lakes		Route 6 Quarries (East and West)
	Jones Park Lake		Turtle Lake (East Lake Renwick)
	Marissa City Lake		Vanhorn Woods Pond
	Mansa ony Lake Mascoutah Reservoir		Whalon Lake
	Willow Lake		Woodlawn Pond
	Kaskaskia River Fish and Wildlife Area – Doza Creek Wildlife Management Area	Williamson	Arrowhead Lake Crab Orchard National Wildlife Refuge – Crab
tephenson	Lake Le-Aqua-Na		Orchard Lake Crab Orchard National Wildlife Refuge – Devil's
•	Lake Le-Aqua-Na Kids Only Fishing Pond		Kitchen Lake
	Waddams Creek		Crab Orchard National Wildlife Refuge – Little Grassy Lake
	Yellow Creek		Crab Orchard National Wildlife Refuge – Visitors Ponc
azewell	Bowen Lake		Crab Orchard National Wildlife Refuge Restricted Use
	Brock Lake		Area Ponds (30), except Visitor Pond, and Crab
	Mackinaw SFWA Ponds 1 and 2		Orchard National Wildlife Refuge - All Other Ponds
	Mineral Springs Park Lagoon		Herrin Lake #1
	Powerton Lake	<u></u>	Herrin Lake #2
	Spring Lakes (North & South)	Winnebago	Baumann Park Lake
nion	Anna City Lake		Four Lakes
	Dongola City Lake		Kent Creek
	Union County Fish and Wildlife Area – All lakes and ponds		Lake Victoria
ermilion	Clear Lake		Levings Lake
	Kickapoo State Park Lakes & Pond		Olson Lake
	Lake Mingo & Kennekuk Cove Park Ponds		Pierce Lake
	Lake Vermilion	Winnebago/	Pecatonica River and Tributaries
	Middle Fork of the Vermilion River	Stephenson Woodford	
	Tilton City Lake	wooatora	Lake Eureka
Vabash	Beall Woods Lake		Woodford County Conservation Area (Fishing Ditch)
Varren	Citizen's Lake		

Statewide Sportfishing Regulations are enforced in addition to each area's Site Specific Regulations

etatomiae e	porthoning Regulat		in addition to each area's Sit	e opeomo regulationo
WATER AREA	OWNERSHIP	COUNTY	FISH SPECIES	REGULATION / HARVEST LIMIT
Altamont Reservoir	City of Altamont	Effingham	Large or Smallmouth Bass (14) Large or Smallmouth Bass	. 1 Fish Daily Harvest Limit . 15 inch Minimum Length Limit
Anderson Lake Fish and Wildlife Area	State of Illinois	Fulton	Recreational Use Restrictions (33) Large or Smallmouth Bass Large or Smallmouth Bass	. 12 inch Minimum Length limit
Andover Lake	City of Andover	Henry	All Fish Channel Catfish	. 2 Pole and Line Fishing Only (1) . 6 Fish Daily Harvest Limit
Anna City Lake	City of Anna	Union	All Fish . Bluegill or Redear Sunfish Bluegill or Redear Sunfish (14) Channel Catfish Large or Smallmouth Bass Large or Smallmouth Bass (14)	. 8 inch Minimum Length Limit . 10 Fish Daily Harvest Limit . 6 Fish Daily Harvest Limit . 15 inch Minimum Length Limit
Apple River (within Apple River Canyon State Park and Satellite Boundaries)	State of Illinois	Jo Daviess	Trout	. 2 Pole and Line Fishing Only (1) . Catch and Release Fishing Only (9) . Spring Closed Season; Catch and Release Fishing is permitted (9) (11) . Fall Closed Season; Catch and Release Fishing is permitted (9) (10)
Argyle Lake	Argyle Lake State Park	McDonough	Pure Muskellunge Recreational Use Restrictions Trout White, Black, or Hybrid	 25 Fish Daily Harvest Limit 6 Fish Daily Harvest Limit 3 Fish Daily Harvest Limit 3 Fish Daily Harvest Limit 9 Frotected Slot Length Limit; 14-18 inches 42 inch Minimum Length Limit All live bait greater than 8 inch must be rigged with a quick set rig (43)
Arrowhead Heights Lake	Village of Camp Point	Adams	Large or Smallmouth Bass (14) All Fish	. 2 Pole and Line Fishing Only (1) . 6 Fish Daily Harvest Limit
Arrowhead Lake	City of Johnston City	Williamson	Large or Smallmouth Bass (14) All Fish	. 6 Fish Daily Harvest Limit
Ashland City Old Reservoir	City of Ashland	Morgan	All Fish	
Ashland City Reservoir	City of Ashland	Morgan	All Fish	
Auburn Park Lagoon	Chicago Park District	Cook	All Fish	. 2 Pole and Line Fishing Only (1) . 4 Fish Daily Harvest Limit
Axehead Lake	Cook County Forest Preserve	Cook	All Fish . Bluegill, Redear, or Pumpkinseed Sunfish (14) . Large or Smallmouth Bass . Trout . Trout . White, Black, or Hybrid Crappie (15) .	. 14 inch Minimum Length Limit . Fall Closed Season (10) . Spring Closed Season (11)

Statewide Sportfishing Regulations are enforced in addition to each area's Site Specific Regulations

WATER AREA	OWNERSHIP	COUNTY	FISH SPECIES	REGULATION / CREEL LIMIT
Bakers Lake	City of Peru	LaSalle	Large or Smallmouth Bass (14) All Fish	. 2 Pole and Line Fishing Only (1) . 6 Fish Daily Harvest Limit
Baldwin Lake	Baldwin Lake Conservation Area	Randolph	Large or Smallmouth Bass Large or Smallmouth Bass (14) All Fish	 . 3 Fish Daily Harvest Limit . 2 Pole and Line Fishing Only (1) (5) . 17 inch Minimum Length Limit . 3 Fish Daily Harvest Limit . 9 inch Minimum Length Limit
Banana Lake	Lake County Forest Preserve District	Lake	Large or Smallmouth Bass (14) All Fish	. 2 Pole and Line Fishing Only (1) . 3 Fish Daily Harvest Limit . 15 inch Minimum Length Limit . Fall Closed Season (10)
Banner Marsh Lake & Ponds	Banner Marsh State Fish and Wildlife Area (33)	Peoria/Fulton	Large or Smallmouth Bass (14) Channel Catfish Pure Muskellunge Recreational Use Restriction Recreational Use Restrictions White, Black, or Hybrid Crappie	. 6 Fish Daily Harvest Limit
Batchtown Wildlife Management Area	State of Illinois	Calhoun	Recreational Use Restriction	. Waterfowl Refuge or Hunting Area (19)
Baumann Park Lake	City of Cherry Valley	Winnebago	Large or Smallmouth Bass (14) All Fish	. 2 Pole and Line Fishing Only (1) . 6 Fish Daily Harvest Limit . 14 inch Minimum Length Limit . Fall Closed Season (10)
Beall Woods Lake	Beall Woods Conservation Area	Wabash	All Fish	. 6 Fish Daily Harvest Limit . 15 inch Minimum Length Limit . Fall Closed Season (10)
Beaver Dam Lake	Beaver Dam State Park	Macoupin	Large or Smallmouth Bass (14) All Fish	. 2 Pole and Line Fishing Only (1) . 25 Fish Daily Harvest Limit . 6 Fish Daily Harvest Limit . 15 inch Minimum Length Limit . Fall Closed Season (10) . 9 inch Minimum Length Limit
Beck Lake	Cook County Forest Preserve District	Cook	All Fish Bluegill, Redear, or Pumpkinseed Sunfish (14) Channel Catfish Large or Smallmouth Bass Walleye, Sauger, or Hybrid Walleye White, Black, or Hybrid Crappie (15)	. 6 Fish Daily Harvest Limit . 14 inch Minimum Length Limit . 18 inch Minimum Length Limit

Statewide Sportfishing Regulations are enforced in addition to each area's Site Specific Regulations

WATER AREA	OWNERSHIP	COUNTY	FISH SPECIES	REGULATION / CREEL LIMIT
Belk Park Pond	City of Wood River	Madison	All Fish	. 6 Fish Daily Harvest Limit . 25 Fish Daily Harvest Limit . Fall Closed Season (10)
Belleau Lake	Cook County Forest Preserve District	Cook	All Fish Bluegill, Redear, or Pumpkinseed Sunfish (14) Large or Smallmouth Bass Trout	. 14 inch Minimum Length Limit . Fall Closed Season (10) . Spring Closed Season (11)
Belvidere Ponds	City of Belvidere	Boone	Large or Smallmouth Bass (14) Large or Smallmouth Bass	. 1 Fish Daily Harvest Limit . 14 inch Minimum Length Limit
Bevier Lagoon	Waukegan Park District	Lake	All Fish	. 2 Pole and Line Fishing Only (1) . 6 Fish Daily Harvest Limit
Bird Park Quarry	City of Kankakee	Kankakee	Trout Trout	
Blandinsville North and South Ponds	Village of Blandinsville	McDonough	All Fish	. 1 Fish greater than or equal to 15 inches and/or 2 Fish less than 12 inches (31) 3 Fish Daily Harvest Limit
Bloomington Park District Lakes (Anglers Lake, Holiday Lake, Miller Park Lake, Tipton Lake and White Oaks Lake)	City of Bloomington	McLean	Large or Smallmouth Bass (14) All Fish	. 2 Pole and Line Fishing Only (1) . 3 Fish Daily Harvest Limit
Blue Pond	Boone County Conservation District	Boone	Large or Smallmouth Bass (14) All Fish	. 2 Pole and Line Fishing Only (1) . 6 Fish Daily Harvest Limit
Borah Lake	City of Olney	Richland	All Fish Bluegill or Redear Sunfish (14) Channel Catfish	. 25 Fish Daily Harvest Limit . 6 Fish Daily Harvest Limit
Boston Pond	Stephen A. Forbes State Park	Marion	Trout Trout	
Bowen Lake	City of Washington	Tazewell	Large or Smallmouth Bass Large or Smallmouth Bass (14) All Fish	. 2 Pole and Line Fishing Only (1)
Boyd-Wesley Park Pond	Village of Towanda	McLean	Large or Smallmouth Bass (14) All Fish	. 2 Pole and Line Fishing Only (1) . 10 Fish Daily Harvest Limit . 3 Fish Daily Harvest Limit
Braidwood Lake, Braidwood State Fish and Wildlife Area (41)	State of Illinois	Will	Large or Smallmouth Bass Large or Smallmouth Bass (14) All Fish Recreational Use Restrictions	. 3 Fish Daily Harvest Limit

WATER AREA	OWNERSHIP	COUNTY	FISH SPECIES	REGULATION / CREEL LIMIT
			Striped, White or Hybrid Striped Bass (16)	close of the Canada goose and regular duck season. . 10 Fish Daily Harvest with no more than 3 fish greater than or equal to 17 inches (17)
Breese JC's Park Pond	City of Breese	Clinton	Large or Smallmouth Bass (14) All Fish	. 2 Pole and Line Fishing Only (1) . 6 Fish Daily Harvest Limit
Brock Lake	City of Mackinaw	Tazwell	Bluegill or Redear Sunfish (14) Channel Catfish Large or Smallmouth Bass (14) Large or Smallmouth Bass (14)	3 Fish Daily Harvest Limit Protected Slot Length Limit with only 1 Fish greater than or equal to 15 inches and/or 2 Fish less than 12 inches (31)
Buckner City Reservoir	City of Buckner	Franklin	All Fish	. 6 Fish Daily Harvest Limit
Buffalo Prairie Pheasant Habitat Area Lakes and Ponds (Buffalo Lake South, Buffalo Lake North, Buffalo Pond Northwest, Buffalo Wetland)	State of Illinois	Knox	Large or Smallmouth Bass (14) All Fish	 2 Pole and Line Fishing Only (1) 25 Fish Daily Harvest Limit 25 Fish Daily Harvest Limit with no more than10 Fish greater than or equal to 10 inches 6 Fish Daily Harvest Limit Harvestable Slot Length Limit; 36-42 inches. or 48 inch Minimum
Bullfrog Lake	Cook County Forest Preserve District	Cook	All Fish Bluegill, Redear, or Pumpkinseed Sunfish (14) Large or Smallmouth Bass White, Black, or Hybrid Crappie (15)	. 14 inch Minimum Length Limit
Bunker Hill Lake	City of Bunker Hill	Macoupin	All Fish	. 2 Pole and Line Fishing Only (1) (36) . 6 Fish Daily Harvest Limit
Burning Star State Fish and Wildlife Area, All lakes and ponds	State of Illinois	Jackson	Channel Catfish Large or Smallmouth Bass (14) Bluegill or Redear Sunfish (14) White, Black, or Hybrid Crappie (15)	 Protected Slot Length Limit with 1 Fish greater than or equal to 18 inches and 5 Fish less than 14 inches (38) 25 Fish Daily Harvest Limit
Burrells Wood Park Pond	State of Illinois	White	Channel Catfish	. 6 Fish Daily Harvest Limit
Busse Lake (including Busse Lake Spillway and Salt Creek downstream to Arlington Heights Road)	Cook County Forest Preserve	Cook	Bluegill, Redear, or Pumpkinseed Sunfish (14) Channel Catfish Large or Smallmouth Bass	 6 Fish Daily Harvest Limit 14 inch Minimum Length Limit All live bait greater than 8 inches must be rigged with a quick set rig (43) 18 inch Minimum Length Limit 15 Fish Daily Harvest Limit 42 inch Minimum Length Limit

Statewide Sportfishing Regulations are enforced in addition to each area's Site Specific Regulations

WATER AREA	OWNERSHIP	COUNTY	FISH SPECIES	REGULATION / CREEL LIMIT
Cache River State Natural Area	State of Illinois	Pulaski/Johnson	All Fish	. 2 Pole and Line Fishing Only (1) (5) . No Seines . Waterfowl Refuge or Hunting Area; no fishing in Nature Preserves – Section 8 Woods, Heron Pond/Little Black Slough
Calhoun Point Wildlife Management Area	State of Illinois	Calhoun	Recreational Use Restriction	. Waterfowl Refuge or Hunting Area (19)
Calumet River	State of Illinois	Cook	Yellow Perch (53) Yellow Perch	
Campbell Pond Wildlife Management Area	State of Illinois	Jackson	Recreational Use Restriction	. Waterfowl Refuge or Hunting Area (19)
Campus Lake – Southern Illinois University	State of Illinois	Jackson	All Fish	. 2 Pole and Line Fishing Only (1) . 6 Fish Daily Harvest Limit
Campus Pond – Eastern Illinois University	State of Illinois	Coles	All Fish	. 6 Fish Daily Harvest Limit . Fall Closed Season (10)
Canton Lake	City of Canton	Fulton	Large or Smallmouth Bass (14) All Fish	. 2 Pole and Line Fishing Only (1) . 6 Fish Daily Harvest Limit . 15 inch Minimum Length Limit
Carbondale City Reservoir	City of Carbondale	Jackson	All Fish	. 3 Fish Daily Harvest Limit
Carlinville Lake #1	City of Carlinville	Macoupin	All Fish	
Carlinville Lake #2	City of Carlinville	Macoupin	All Fish	. 2 Pole and Line Fishing Only (1) . 6 Fish Daily Harvest Limit
Carlyle Lake	U.S. Army Corps of Engineers	Clinton/Bond/ Fayette	Large or Smallmouth Bass Recreational Use Restriction White, Black, or Hybrid Crappie White, Black, or Hybrid Crappie (15)	. Waterfowl Refuge or Hunting Area (20) (33) . 10 inch Minimum Length Limit
Carthage Lake	City of Carthage	Hancock	All Fish	. 2 Pole and Line Fishing Only (1) . 6 Fish Daily Harvest Limit
Casey Park Pond	City of Casey	Clark	Large or Smallmouth Bass Large or Smallmouth Bass (14) All Fish	 1 Fish Daily Harvest Limit 2 Pole and Line Fishing Only (1) 15 Fish Daily Harvest Limit of which only 5 fish may be greater than or equal to 8 inches 6 Fish Daily Harvest Limit Fall Closed Season (10)
Cedar Lake and Little Cedar Lake	U.S. Forest Service and City of Carbondale	Jackson	All Fish Striped, White, or Hybrid Striped	

Statewide Sportfishing Regulations are enforced in addition to each area's Site Specific Regulations

	pertiening regulat			e epeeme regulatione
WATER AREA	OWNERSHIP	COUNTY	FISH SPECIES	REGULATION / CREEL LIMIT
Centennial Park Pond	Coloma Township Park District	Whiteside	Trout	
Centralia Foundation Park Catfish Pond	Centralia Park Foundation	Marion	All Fish	. 2 Pole and Line Fishing Only (1) . 6 Fish Daily Harvest Limit
Centralia Lake	City of Centralia	Marion	Channel Catfish Large or Smallmouth Bass	
Cermack Quarry	Cook County Forest Preserve District	Cook	All Fish Bluegill, Redear, or Pumpkinseed Sunfish (14) Channel Catfish Large or Smallmouth Bass White, Black, or Hybrid Crappie (15) Trout	. 6 Fish Daily Harvest Limit . 14 inch Minimum Length Limit . 15 Fish Daily Harvest Limit
Champaign Park District Lakes (Kaufman Lake, Heritage Lake, Mattis Lake and Porter Lake)	Champaign Park District	Champaign	Large or Smallmouth Bass (14) All Fish Bluegill or Redear Sunfish (14) Channel Catfish	. 2 Pole and Line Fishing Only (1) . 15 Fish Daily Harvest Limit . 3 Fish Daily Harvest Limit . 15 inch Minimum Length Limit . Fall Closed Season (10)
Charleston Lower Channel Lake	City of Charleston	Coles	All Fish	. 2 Pole and Line Fishing Only (1) (5) (36)
Charleston Side Channel Lake	City of Charleston	Coles	Channel Catfish Large or Smallmouth Bass Striped, White, or Hybrid Striped Bass Striped, White, or Hybrid Striped Bass (16) White, Black, or Hybrid	. 14 inch Minimum Length Limit . 17 inch Minimum Length Limit
Charlie Brown Lake & Pond	City of Flora	Clay	All Fish	. 6 Fish Daily Harvest Limit
Charter Oak North – Peoria Park District Lake	Peoria Park District	Peoria	Large or Smallmouth Bass (14) All Fish	. 2 Pole and Line Fishing Only (1) . 6 Fish Daily Harvest Limit
Charter Oak South – Peoria Park District Pond	Peoria Park District	Peoria	Large or Smallmouth Bass (14) All Fish	. 2 Pole and Line Fishing Only (1) . 6 Fish Daily Harvest Limit
Chautauqua Lake North and South Pools	U.S. Fish and Wildlife Service	Mason	Largemouth Bass Recreational Use Restrictions	. 12 inch Minimum Length Limit Lake Chautauqua North and South Pools will be closed to boat fishing from October 6 through January 31. Bank fishing will be allowed in selected areas only. Ice fishing will be allowed following the February 1 reopening.
Chenoa City Lake	City of Chenoa	McLean	All Fish	

BUY ILLINOIS FISHING LICENSES

Statewide Sportfishing Regulations are enforced in addition to each area's Site Specific Regulations

	per mennig regulat			e epeenne neganatione
WATER AREA	OWNERSHIP	COUNTY	FISH SPECIES	REGULATION / CREEL LIMIT
Chicago River (including its North Branch, South Branch, and the North Shore Channel)	State of Illinois	Cook	Yellow Perch (53) Yellow Perch	
Chillicothe Park District	City of Chillicothe	Peoria	All Fish	. 18 inch Minimum Length Limit 1 Fish Daily Harvest Limit . 25 Fish Daily Harvest Limit
Christopher Old City Lake	City of Christopher	Franklin	Large or Smallmouth Bass (14) All Fish	. 2 Pole and Line Fishing Only (1) . 6 Fish Daily Harvest Limit
Citizen's Lake	City of Monmouth	Warren	Large or Smallmouth Bass (14) All Fish	. 10 Fish Daily Harvest Limit . 6 Fish Daily Harvest Limit
Clear Lake	Kickapoo State Park	Vermilion	All Fish . Bluegill or Redear Sunfish (14) Channel Catfish . Large or Smallmouth Bass (14) Trout . Trout .	 10 Fish Daily Harvest Limit 6 Fish Daily Harvest Limit 1 Fish greater than or equal to 15 inches and/or 2 Fish less than 15 inches 3 Fish Daily Harvest Limit (25) Fall Closed Season (10)
Clinton Lake	Clinton Lake State Recreation Area	DeWitt	Striped, White, or Hybrid Striped Bass (16) White, Black, or Hybrid Crappie White, Black, or Hybrid Crappie (15) Walleye.	 .3 Fish Daily Harvest Limit .2 Pole and Line Fishing Only (1) (2) (18) (36) .10 Fish Daily Harvest Limit, with no more than 3 Fish greater than or equal to 17 inches (17) .9 inch Minimum Length Limit .15 Fish Daily Harvest Limit .3 Fish Daily Harvest Limit
Coal Miner's Park Pond	City of Spring Valley	LaSalle	Large or Smallmouth Bass	. 15 inch Minimum Length Limit 1 Fish Daily Harvest Limit
Coffeen Lake	Coffeen Lake State Fish and Wildlife Area	Montgomery	Large or Smallmouth Bass Large or Smallmouth Bass (14) Channel Catfish	. 3 Fish Daily Harvest Limit . All jugs must be attended at all times while fishing (2) . 10 inch Minimum Length Limit
Coffeen Upland Management Pond	Coffeen Lake State Fish and Wildlife Area	Montgomery	All Fish Bluegill or Redear Sunfish Large or Smallmouth Bass Large or Smallmouth Bass Channel Catfish	. 10 Fish Daily Harvest Limit (14) . 1 Fish Daily Harvest Limit . 18″ Minimum Length Limit

Statewide Sportfishing Regulations are enforced in addition to each area's Site Specific Regulations

WATER AREA	OWNERSHIP	COUNTY	FISH SPECIES	REGULATION / CREEL LIMIT
Coles County Airport Lake	Coles County Airport	Coles	Large or Smallmouth Bass	 Protected Slot Length Limit with only 1 Fish greater than or equal to 18 inches and 2 Fish less than 14 inches 3 Fish Daily Harvest Limit (50) 2 Pole and Line Fishing Only (1) 6 Fish Daily Harvest Limit
Columbus Park Lagoon	Chicago Park District	Cook	All Fish	. 2 Pole and Line Fishing Only (1) . 4 Fish Daily Harvest Limit
Commissioners Park Pond	Alsip Park District	Cook	All Fish	. 2 Pole and Line Fishing Only (1) . 6 Fish Daily Harvest Limit
Conservation World Ponds	Illinois State Fairgrounds	Sangamon	guests of the Director. Apply for pe	enior groups, children's groups or group rmit by writing to: Department of Natural One Natural Resources Way, Springfield
Cook Co. Forest Preserve District Lakes	Cook County Forest Preserve District	Cook	All Fish Bluegill, Redear, or Pumpkinseed Sunfish (14) Large or Smallmouth Bass Walleye, Sauger, or Hybrid Walleye White, Black, or Hybrid Crappie (15)	. 14 inch Minimum Length Limit . 18 inch Minimum Length Limit
Coulterville City Lake	City of Coulterville	Randolph	All Fish	. 6 Fish Daily Harvest Limit . 15 inch Minimum Length Limit
Crab Orchard National Wildlife Refuge – Crab Orchard Lake	U.S. Fish and Wildlife Service	Williamson	Large or Smallmouth Bass Large or Smallmouth Bass (14) All Fish	. 16 inch Minimum Length Limit . 3 Fish Daily Harvest Limit . 2 Pole and Line Fishing Only (1) (4)
Crab Orchard National Wildlife Refuge – Devil's Kitchen Lake	U.S. Fish and Wildlife Service	Williamson	All Fish	. 25 Fish Daily Harvest Limit
Crab Orchard National Wildlife Refuge – Little Grassy Lake	U.S. Fish and Wildlife Service	Williamson	Channel Catfish	. Protected Slot Length Limit; 12-15 inches (3)
Crab Orchard National Wildlife Refuge – Visitors Pond	U.S. Fish and Wildlife Service	Williamson	Large or Smallmouth Bass Large or Smallmouth Bass (14) All Fish Channel Catfish	. 1 Fish Daily Harvest Limit . 2 Pole and Line Fishing Only (1)
Crab Orchard National Wildlife Refuge Restricted Use Area Ponds (30), except Visitor Pond, and Crab Orchard National Wildlife Refuge – All Other Ponds	U.S. Fish and Wildlife Service	Williamson	Large or Smallmouth Bass Large or Smallmouth Bass (14) All Fish	. 3 Fish Daily Harvest Limit . 2 Pole and Line Fishing Only (1)
Crawford County State Fish and Wildlife Area – Picnic Pond	Crawford County State Fish and Wildlife Area	Crawford	All Fish	. 6 Fish Daily Harvest Limit . 15 inch Minimum Length Limit
Crawford County State Fish and Wildlife Area Ponds	Crawford County State Fish and Wildlife Area	Crawford	All Fish	. 6 Fish Daily Harvest Limit
Crull Impoundment Wildlife Management Area	State of Illinois	Jersey	Recreational Use Restriction	. Waterfowl Refuge or Hunting Area (33)

Statewide Sportfishing Regulations are enforced in addition to each area's Site Specific Regulations

	portiloillig rogulat			e epeenne negalatione
WATER AREA	OWNERSHIP	COUNTY	FISH SPECIES	REGULATION / CREEL LIMIT
Crystal Lake	Urbana Park District	Champaign	All Fish Bluegill or Redear Sunfish (14) Channel Catfish	. 10 Fish Daily Harvest Limit . 3 Fish Daily Harvest Limit
Cypress Creek National Wildlife Refuge – All Ponds	U.S. Fish and Wildlife Service	Johnson/Pulaski/ Union	All Fish Channel Catfish Large or Smallmouth Bass	. 6 Fish Daily Harvest Limit
Cypress Creek National Wildlife Refuge – Cache River from Rt. 37 to Rt. 51 in Ullin	U.S. Fish and Wildlife Service	Johnson/Pulaski/ Union	All Fish	. 2 Pole and Line Fishing Only (1) . No Seines
Dawson Lake & Park Ponds	Moraine View State Park	McLean	Large or Smallmouth Bass All Fish Bluegill or Redear Sunfish (14) Channel Catfish White, Black, or Hybrid Crappie (15) Walleye, Sauger, or Hybrid	 2 Pole and Line Fishing Only (1) (44) 20 Fish Daily Harvest Limit, singly or in the aggregate, with no more than 5 Fish greater than or equal to 8 inches 6 Fish Daily Harvest Limit
Decatur Park District Ponds (see Fairview Park and Sportsman's Club Pond)	Decatur Park District	Macon	All Fish	. 1 Fish Daily Harvest Limit . 6 Fish Daily Harvest Limit (except for Fairview Park – Dreamland Pond, which has a 3 Fish Daily Harvest Limit)
Defiance Lake	Moraine Hills State Park	McHenry	Large or Smallmouth Bass (14) All Fish	. 2 Pole and Line Fishing Only (1) . 6 Fish Daily Harvest Limit
Des Plaines River Basin (former Hoffman Dam site to 47th Street Bridge, including tributaries)	State of Illinois	Cook	Large or Smallmouth Bass Channel Catfish Channel Catfish Northern Pike Walleye, Sauger, or Hybrid Walleye, Sauger, or Hybrid Walleye, Sauger, or Hybrid Walleye (14) White, Black, or Hybrid Crappie (15)	 6 Fish Daily Harvest Limit 15 inch Minimum Length Limit 1 Fish Daily Harvest Limit 30 inch Minimum Length Limit 18 inch Minimum Length Limit 1 Fish Daily Harvest Limit
Diamond Lake	City of Mundelein	Lake	Large or Smallmouth Bass (14) All Fish	. 2 Pole and Line Fishing Only (1) . 6 Fish Daily Harvest Limit
Dieterich Park Pond	City of Dieterich	Effingham	Large or Smallmouth Bass (14) All Fish	. 2 Pole and Line Fishing Only (1) . 6 Fish Daily Harvest Limit
Dolan Lake	Hamilton County Conservation Area	Hamilton	Large or Smallmouth Bass Large or Smallmouth Bass (14) All Fish Bluegill or Redear Sunfish (14) Channel Catfish White, Black, or Hybrid Crappie (15)	. 1 Fish Daily Harvest Limit . 2 Pole and Line Fishing Only (1) . 25 Fish Daily Harvest Limit

Statewide Sportfishing Regulations are enforced in addition to each area's Site Specific Regulations

WATER AREA	OWNERSHIP	COUNTY	FISH SPECIES	REGULATION / CREEL LIMIT
Dongola City Lake	City of Dongola	Union	Largemouth Bass	
Donnelley State Wildlife Area	State of Illinois	Bureau	Recreational Use Restriction	. Waterfowl Refuge or Hunting Area (33)
Double "T" State Fish and Wildlife Area	State of Illinois	Fulton	Large or Smallmouth Bass Large or Smallmouth Bass (14) All Fish Bluegill or Redear Sunfish (14) Channel or Blue Catfish Pure Muskellunge Recreational Use Restrictions White, Black, or Hybrid Crappie White, Black, or Hybrid Crappie (15)	 1 Fish Daily Harvest Limit 2 Pole and Line Fishing Only (1) 25 Fish Daily Harvest Limit 6 Fish Daily Harvest Limit 42 inch Minimum Length Limit Waterfowl Refuge or Hunting Area (all use other than waterfowl hunting is prohibited from October 1 through the end of the central zone Canada goose season) All live bait greater than 8 inches must be rigged with a quick set rig (43) 10 inch Minimum Length Limit
Douglas Park Lagoon	Chicago Park District	Cook	All Fish	
DuPage County Forest Preserve District Lakes and Ponds	Forest Preserve District of DuPage County	DuPage	All Fish . Channel Catfish . Channel Catfish . Large or Smallmouth Bass (14) . Pure Muskellunge. Walleye, Sauger, or Hybrid Walleye, Sauger, or Hybrid Walleye, Sauger, or Hybrid Walleye, Sauger, or Hybrid Walleye (14) . White, Black, or Hybrid Crappie (15) . Bluegill or Redear Sunfish (14) . Yellow Perch. Yellow Perch.	 12 inch Minimum Length Limit 6 Fish Daily Harvest Limit Protected Slot Length Limit with 1 Fish greater than or equal to 18 inches and 3 Fish less than 14 inches 4 Fish Daily Harvest Limit 48 inch Minimum Length Limit 16 inch Minimum Length Limit 3 Fish Daily Harvest Limit 15 Fish Daily Harvest Limit 25 Fish Daily Harvest Limit 9 inch Minimum Length Limit
DuPage River – West Branch (between the former dam sites located in the McDowell Grove Forest Preserve and the Warrenville Grove Forest Preserve)	DuPage County Forest Preserve District	DuPage	Large or Smallmouth Bass	. Catch and Release Fishing Only (9)
DuQuoin City Lake	City of DuQuoin	Perry	Large or Smallmouth Bass (14) Bluegill or Redear Sunfish (14) Channel Catfish White, Black, or Hybrid Crappie (15)	. 6 Fish Daily Harvest Limit
DuQuoin State Fair Grounds – All Lakes and Ponds	State of Illinois	Perry	All Fish Bluegill or Redear Sunfish (14) Channel Catfish	. 25 Fish Daily Harvest Limit . 6 Fish Daily Harvest Limit . 3 Fish Daily Harvest Limit
East Fork Lake	City of Olney	Richland	All Fish Bluegill or Redear Sunfish (14) Channel Catfish Large or Smallmouth Bass White, Black, or Hybrid Crappie (15)	. 25 Fish Daily Harvest Limit . 6 Fish Daily Harvest Limit . 15 inch Minimum Length Limit

WATER AREA	OWNERSHIP	COUNTY	FISH SPECIES	REGULATION / CREEL LIMIT
Ed Madigan State Park Pond	State of Illinois	Logan	All Fish Bluegill or Redear Sunfish (14) Channel Catfish Large or Smallmouth Bass Large or Smallmouth Bass (14)	. 25 Fish Daily Harvest Limit . 3 Fish Daily Harvest Limit . 18 inch Minimum Length Limit
Eldon Hazlet State Park (See Also Carlyle Lake)	State of Illinois	Clinton	Recreational Use Restriction	. Waterfowl Refuge or Hunting Area
Elliott Lake	Wheaton Park District	DuPage	All Fish	. 3 Fish Daily Harvest Limit
Embarras River Bottoms State Habitat Area	State of Illinois	Lawrence	All Fish	. 2 Pole and Line Fishing Only (1) (5)
Emiquon Preserve – Thompson Lake	The Nature Conservancy	Fulton	Large or Smallmouth Bass Large or Smallmouth Bass (14) All Fish Black, White, or Hybrid Crappie Black, White, or Hybrid Crappie (15) Bluegill, Redear, Pumpkinseed, Green, or Orangespotted Sunfish and Hybrid Sunfish (14) Channel Catfish Walleye, Sauger, or Hybrid Walleye Walleye, Sauger, or Hybrid Walleye (14)	 1 Fish Daily Harvest Limit 2 Pole and Line Fishing Only (1) 9 inch Minimum Length Limit 25 Fish Daily Harvest Limit 25 Fish Daily Harvest Limit 6 Fish Daily Harvest Limit 14 inch Minimum Length Limit
Evergreen Lake	City of Bloomington	McLean	Large or Smallmouth Bass Pure Muskellunge Recreational Use Restrictions White, Black, or Hybrid	 3 Fish Daily Harvest Limit 48 inch Minimum Length Limit (40) All live bait greater than 8 inches must be rigged with a quick set rig (43) 15 Fish Daily Harvest Limit with no more than 5 Fish greater than or equal to 10 inches 18 inch Minimum Length Limit
Fairgrounds Pond – Fort Massac State Park	State of Illinois	Massac	Large or Smallmouth Bass Large or Smallmouth Bass (14) Trout Trout	. 1 Fish Daily Harvest Limit . Fall Closed Season (10)
Fairview Park – Dreamland Pond	Decatur Park District	Macon	All Fish	. 3 Fish Daily Harvest Limit . 14 inches Minimum Length Limit
Ferne Clyffe Lake	Ferne Clyffe State Park	Johnson	All Fish	. 6 Fish Daily Harvest Limit . Fall Closed Season (10)
Flatfoot Lake	Cook County Forest Preserve District	Cook	All Fish . Bluegill, Redear, or Pumpkinseed Sunfish (14) Channel Catfish Large or Smallmouth Bass White, Black, or Hybrid Crappie (15)	. 6 Fish Daily Harvest Limit . 14 inch Minimum Length Limit
Fletcher Park Pond	City of Mt. Zion	Macon	Large or Smallmouth Bass Large or Smallmouth Bass (14) All Fish Bluegill or Redear Sunfish (14) Channel Catfish	. 1 Fish Daily Harvest Limit . 2 Pole and Line Fishing Only (1) . 5 Fish Daily Harvest Limit

Statewide Sportfishing Regulations are enforced in addition to each area's Site Specific Regulations

WATER AREA	OWNERSHIP	COUNTY	FISH SPECIES	REGULATION / CREEL LIMIT
Foli Park Pond	Village of Plano	Kendall	All Fish Channel Catfish	. 2 Pole and Line Fishing Only (1) . 6 Fish Daily Harvest Limit
Forbes State Lake (including Forbes State Lake tailwaters and that portion of Lost Fork Creek within Stephen A. Forbes State Park)	Stephen A. Forbes State Park	Marion	Large or Smallmouth Bass (14) White, Black, or Hybrid Crappie (15))	No Daily Harvest Limit with no more tha 10 Fish greater than or equal to 8 inches . 6 Fish Daily Harvest Limit . 17 inch Minimum Length Limit
Forbes State Park Ponds	Stephen A. Forbes State Park	Marion	All Fish	. 2 Pole and Line Fishing Only (1) (5) . 6 Fish Daily Harvest Limit . 14 inch Minimum Length Limit
Forest Park Lagoon	City of Shelbyville	Shelby	All Fish	. Fall Closed Season (10)
Forest Preserve District of Kane County All Lakes and Ponds	Forest Preserve District of Kane County	Kane	Largemouth Bass	no more than 1 Fish greater than or equal to 18 inches and 3 Fish less than 14 inches 4 Fish Daily Harvest Limit . 10 Fish Daily Harvest Limit . 10 Fish Daily Harvest Limit . Catch and Release Fishing Only . 24 inch Minimum Length Limit 1 Fish Daily Harvest Limit
Four Lakes	Winnebago County Forest Preserve	Winnebago	Large or Smallmouth Bass (14) All Fish Channel Catfish Large or Smallmouth Bass Trout	. 2 Pole and Line Fishing Only (1) . 6 Fish Daily Harvest Limit . 14 inch Minimum Length Limit . Fall Closed Season (10)
Fox Chain O'Lakes (including the Fox River south of the Wisconsin- Illinois boundary to the Algonquin Dam and the Nippersink Creek upstream to the Wilmot Road Bridge) (6) (Applies to Grass Lake and Nippersink Lake State Managed Blind Areas Only)	State of Illinois	Lake and McHenry	All Fish	 6 Fish Daily Harvest Limit of which no more than 3 can be Smallmouth Bass 2 Pole and Line Fishing Only (1) only on State Park property bordering the Fox River and Grass Lake 14 inch Minimum Length Limit (6) 48 inch Minimum Length Limit (40) All live bait greater than 8 inches must be rigged with a quick set rig (43) All fish must be immediately released between April 1 and June 15 14 inch Minimum Length Limit with an 18-24 inch Protected Slot Length Limit (no possession) (6) 4 Fish Daily Harvest Limit of which only 1 can be greater than 0 equal to 28 inches and /or 2 Fish less than 28 Inches 3 Fish Daily Harvest Limit
Fox Ridge State Park (see also Hurricane Pond, Wilderness Pond and Ridge Lake)	State of Illinois	Coles		. Waterfowl Refuge or Hunting Area

Ridge Lake)

Statewide Sportfishing Regulations are enforced in addition to each area's Site Specific Regulations

				, ,
WATER AREA	OWNERSHIP	COUNTY	FISH SPECIES	REGULATION / CREEL LIMIT
Fox River, Algonquin Dam to confluence with the Illinois River, including tributaries	State of Illinois	Multiple		. 1 Fish greater than or equal to 28 inches and/or 2 Fish less than 28 inches 3 Fish Daily Harvest Limit . 1 Fish greater than or equal to 12 inches and 2 Fish less than 12 inches 3 Fish Daily Harvest Limit
Fox River (at Moraine Hills State Park and Dam and on Bolger Lock and Dam Properties)	State of Illinois	McHenry	All Fish	. 2 Pole and Line Fishing Only (1) on Moraine Hills State Park and Dam property and on property at the Bolger Lock and Dam along the Fox River
Fox River Marina	Lake County Forest Preserve	Lake	All Fish	. 2 Pole and Line Fishing Only; Bank Fishing Only (in areas designated by Lake County Forest Preserve District)
Fox Valley Park District Lakes and Ponds (except Jericho Lake and Lake Gregory)	Fox Valley Park District	Kane and DuPage	Large or Smallmouth Bass (14) All Fish	. 2 Pole and Line Fishing Only (1) . 6 Fish Daily Harvest Limit
Frank Holten Lakes	Frank Holten State Park	St. Clair	All Fish Channel Catfish Large or Smallmouth Bass Trout Trout .	. 14 inch Minimum Length Limit . Fall Closed Season (10)
Franklin Creek (within the boundaries of Franklin Creek State Natural Area)	State of Illinois	Lee	All Fish	. 2 Pole and Line Fishing Only (1)
Franklin Creek Mill Pond, Franklin Creek State Park	State of Illinois	Lee	Large or Smallmouth Bass (14) All Fish	. 2 Pole and Line Fishing Only (1)
Fuller Lake	State of Illinois	Calhoun	Recreational Use Restrictions	. Waterfowl Refuge or Hunting Area (19)
Fulton County Camping and Recreation Area Waters	Fulton County Board	Fulton		 25 Fish Daily Harvest Limit 6 Fish Daily Harvest Limit All live bait greater than 8 inches must be rigged with a quick set rig (43) Protected Slot Length Limit with no possession of fish less than 15 inches and greater than or equal to 12 inches (3) 3 Fish Daily Harvest Limit
Gages Lake	Wildwood Park District	Lake	Large or Smallmouth Bass (14) Large or Smallmouth Bass Walleye, Sauger, or Hybrid Walleye	. 15 inch Minimum Length Limit . 16 inch Minimum Length Limit
Garfield Park Lagoon	Chicago Park District	Cook	All Fish	. 2 Pole and Line Fishing Only (1) . 4 Fish Daily Harvest Limit
Germantown Lake	City of Germantown	Clinton	All Fish Bluegill or Redear Sunfish (14) Channel Catfish Large or Smallmouth Bass (14) Large or Smallmouth Bass	. 15 Fish Daily Harvest Limit . 6 Fish Daily Harvest Limit . 1 Fish Daily Harvest Limit
Giant City Park Ponds	Giant City State Park	Jackson and Union	All Fish	. 6 Fish Daily Harvest Limit

Statewide Sportfishing Regulations are enforced in addition to each area's Site Specific Regulations

WATER AREA	OWNERSHIP	COUNTY	FISH SPECIES	REGULATION / CREEL LIMIT
Gillespie New City Lake	City of Gillespie	Macoupin	Large or Smallmouth Bass (14) Large or Smallmouth Bass (14) All Fish	. 2 Pole and Line Fishing Only (1)
Gillespie Old City Lake	City of Gillespie	Macoupin	Large or Smallmouth Bass (14) All Fish	. 2 Pole and Line Fishing Only (1) . 6 Fish Daily Harvest Limit
Glades – 12 Mile Island Wildlife Management Area	State of Illinois	Jersey	Recreational Use Restriction	. Waterfowl Refuge or Hunting Area (19)
Gladstone Lake	Henderson County Conservation Area	Henderson	Large or Smallmouth Bass (14) All Fish	. 10 Fish Daily Harvest Limit . 6 Fish Daily Harvest Limit . 48 inch Minimum Length Limit
Glen O Jones Lake Trout Pond Conservation Area	Saline County	Saline	Trout	. Fall Closed Season (10)
Glen O Jones State Lake	Saline County Conservation Area	Saline	Large or Smallmouth Bass (14) All Fish	
Glen Oak Park Lagoon	Peoria Park District	Peoria	All Fish	. 2 Pole and Line Fishing Only (1) . 6 Fish Daily Harvest Limit
Glen Shoals Lake	City of Hillsboro	Montgomery	Large or Smallmouth Bass (14) All Fish	 2 Pole and Line Fishing Only (1) (5) 6 Fish Daily Harvest Limit 15 inch Minimum Length Limit 17 inch Minimum Length Limit
Godar-Diamond/ Hurricane Island Wildlife Management Area	State of Illinois	Calhoun	Recreational Use Restriction	. Waterfowl Refuge or Hunting Area (19)
Gompers Park Lagoon	Chicago Park District	Cook	All Fish	
Gordon F. More Park Lake	City of Alton	Madison	Large or Smallmouth Bass (14) All Fish Bluegill or Redear Sunfish (14) Channel Catfish Large or Smallmouth Bass	. 2 Pole and Line Fishing Only (1) . 25 Fish Daily Harvest Limit . 6 Fish Daily Harvest Limit
Governor Bond Lake	City of Greenville	Bond	Large or Smallmouth Bass (14) Channel Catfish	 All jugs must be attended at all times while fishing (2) 15 inch Minimum Length Limit 17 inch Minimum Length Limit 3 Fish Daily Harvest Limit

Statewide Sportfishing Regulations are enforced in addition to each area's Site Specific Regulations

Statewide Sportishing Regulations are emored in addition to each area's Site Specific Regulations				
WATER AREA	OWNERSHIP	COUNTY	FISH SPECIES	REGULATION / CREEL LIMIT
Grayslake Park District (Grayslake and Park Ponds)	City of Grayslake	Lake	Large or Smallmouth Bass (14) All Fish	. 2 Pole and Line Fishing Only (1) . 6 Fish Daily Harvest Limit
Green Lake	Cook County Forest Preserve	Cook	Trout Trout	
Greenfield City Lake	City of Greenfield	Greene	Large or Smallmouth Bass Large or Smallmouth Bass (14) All Fish	. 2 Pole and Line Fishing Only (1) . 25 Fish Daily Harvest Limit
Hanover Lake – Apple River Canyon State Park	State of Illinois	Jo Daviess	Large or Smallmouth Bass (14) All Fish Bluegill or Redear Sunfish (14) Channel Catfish	. 2 Pole and Line Fishing Only (1) . 25 Fish Daily Harvest Limit . 6 Fish Daily Harvest Limit
Harrisburg New City	City of Harrisburg	Saline	All Fish	. 6 Fish Daily Harvest Limit . 17 inch Minimum Length Limit
Heidecke Lake (41)	Heidecke Lake State Fish and Wildlife Area	Grundy	All Fish Black, White, or Hybrid Crappie (15) Channel Catfish Pure Muskellunge Recreational Use Restrictions	 . 15 Fish Daily Harvest Limit . 6 Fish Daily Harvest Limit . 48 inch Minimum Length Limit . Heidecke Lake shall be closed to all fishing and boat traffic except for legal waterfowl hunters from 10 days prior to duck season through the day before duck season and is closed to all fishing during waterfowl season commencing with regular duck season through the close of the Canada goose and regular duck season. All live bait greater than 8 inches must be rigged with a quick set rig (43) . 10 Fish Daily Harvest with no more than 3 Fish greater than or equal to 17 inch (17) . 16 inch Minimum Length Limit
Heiland Lakes	Kankankee River Valley Forest Prerve District	Kankakee	All Fish Bluegill or Redear Sunfish	. 15 Fish Daily Harvest Limit, singly or in the aggregate . 3 Fish Daily Harvest Limit . 1 Fish Daily Harvest Limit
Helmbold Slough	State of Illinois	Calhoun	Recreational Use Restriction	. Waterfowl Refuge or Hunting Area (19)

WATER AREA	OWNERSHIP	COUNTY	FISH SPECIES	REGULATION / CREEL LIMIT
Henderson Creek State Fish and Wildlife Area	State of Illinois	Henderson	Recreational Use Restriction	It shall be unlawful to trespass upon a designated waterfowl hunting area during the 7 days prior to regular duck season or to fish on such areas during the regular duck season except in areas posted as open to fishing; it shall be unlawful to trespass upon areas designated as waterfowl rest areas or refuges from 2 weeks prior to the start of the regular duck season through the end of duck and Canada Goose season (33)
Hennepin Canal – Mainline & Feeder	Hennepin Canal Parkway State Park	Multiple	All Fish . Large or Smallmouth Bass Trout	. Fall Closed Season (10)
Hennepin-Hopper Lakes	The Wetlands Initiative	Putnam	Large or Smallmouth Bass (14) All Fish	 2 Pole and Line Fishing Only (1) 9 inch Minimum Length Limit 25 Fish Daily Harvest Limit 6 Fish Daily Harvest Limit 15 inch Minimum Length Limit 42 inch Minimum Length Limit All live bait greater than 8 inches must be rigged with a quick set rig (43) 18 inch Minimum Length Limit
Heritage Quarries	City of Lemont	Cook	Black, White or Hybrid Crappie Bluegill or Redear Sunfish Large or Smallmouth Bass Large or Smallmouth Bass	. 15 Fish Daily Harvest Limit . 14 inch Minimum Length Limit
Herrin Lakes #1 & #2	City of Herrin	Williamson	All Fish Channel Catfish Large or Smallmouth Bass Large or Smallmouth Bass (14)	. 6 Fish Daily Harvest Limit . 15 inch Minimum Length Limit
Heyworth Centennial Lake	City of Heyworth	McLean	All Fish Channel Catfish Large or Smallmouth Bass Large or Smallmouth Bass (14)	. 3 Fish Daily Harvest Limit . 16 inch Minimum Length Limit
Hidden Springs State Forest Pond	Hidden Springs State Forest	Shelby	Large or Smallmouth Bass Large or Smallmouth Bass (14) All Fish Bluegill or Redear Sunfish (14) Channel Catfish	. 1 Fish Daily Harvest Limit . 2 Pole and Line Fishing Only (1) . 10 Fish Daily Harvest Limit
Highland Old City Lake	City of Highland	Madison	Large or Smallmouth Bass (14) All Fish	. 2 Pole and Line Fishing Only (1) . 6 Fish Daily Harvest Limit . 15 inch Minimum Length Limit
Hillsboro Old City Lake	City of Hillsboro	Montgomery	Large or Smallmouth Bass All Fish Channel Catfish	 Protected Slot Length Limit with no possession of fish less than 15 inches and greater than or equal to 12 inches (3) 3 Fish Daily Harvest Limit 2 Pole and Line Fishing Only (1) 6 Fish Daily Harvest Limit
Homer Guthrie Pond – Eldon Hazlet State Park	State of Illinois	Clinton	Large or Smallmouth Bass Large or Smallmouth Bass (14) All Fish Bluegill or Redear Sunfish (14) Channel Catfish	. 1 Fish Daily Harvest Limit . 2 Pole and Line Fishing Only (1) . 10 Fish Daily Harvest Limit

Statewide Sportfishing Regulations are enforced in addition to each area's Site Specific Regulations

	por morning regulation			e epeenne negalatione
WATER AREA	OWNERSHIP	COUNTY	FISH SPECIES	REGULATION / CREEL LIMIT
Homer Lake	Champaign County Forest Preserve District	Champaign	All Fish	. 2 Pole and Line Fishing Only (1) . 6 Fish Daily Harvest Limit . 14 inch Minimum Length Limit
Hormel Pond	Donnelly State Fish and Wildlife Area	Bureau	All Fish	
Horseshoe Lake – Alexander Co.	Horseshoe Lake Conservation Area	Alexander	Channel Catfish	 2 Pole and Line Fishing Only (1) (5) 6 Fish Daily Harvest Limit 14 inch Minimum Length Limit Only trolling motors in refuge from October 15 through March 1.
Horseshoe Lake – Madison County	Horseshoe Lake State Park	Madison	Large or Smallmouth Bass	. 2 Pole and Line Fishing Only (1) (5) (28) . 15 inch Minimum Length Limit . Waterfowl Refuge or Hunting Area (19)
Horsetail Lake	Cook County Forest Preserve District	Cook	All Fish Bluegill, Redear, or Pumpkinseed Sunfish (14) Trout White, Black, or Hybrid Crappie (15) Large or Smallmouth Bass	. Spring Closed Season (11) Fall Closed Season (10) . 5 Fish Daily Harvest Limit
Horton Lake	Nauvoo State Park	Hancock	Large or Smallmouth Bass Large or Smallmouth Bass Channel Catfish Trout	. 1 Fish Daily Harvest Limit
Humbolt Park Lagoon	Chicago Park District	Cook	All Fish	
Hurricane Pond	Fox Ridge State Park	Coles	Large or Smallmouth Bass Large or Smallmouth Bass (14) All Fish Bluegill or Redear Sunfish (14) Channel Catfish	. 1 Fish Daily Harvest Limit . 2 Pole and Line Fishing Only (1) . 5 Fish Daily Harvest Limit
Illinois & Michigan Canal	State of Illinois	Grundy/LaSalle/ Will	All Fish Channel Catfish Large or Smallmouth Bass Trout	. 15 inch Minimum Length Limit
Illinois Beach State Park Ponds	Illinois Beach State Park	Lake	All Fish	. 2 Pole and Line Fishing Only (1) . 6 Fish Daily Harvest Limit
Illinois Department of Transportation Lake	State of Illinois	Sangamon	Channel Catfish	
Illinois River	State of Illinois	Multiple	Large or Smallmouth Bass	. 12 inch Minimum Length Limit
Illinois River – Mississippi River Pool 26	State of Illinois	Calhoun	Recreational Use Restriction	. Waterfowl Refuge or Hunting Area (19)

Statewide Sportfishing Regulations are enforced in addition to each area's Site Specific Regulations

WATER AREA	OWNERSHIP	COUNTY	FISH SPECIES	REGULATION / CREEL LIMIT
Illinois River – Starved Rock Pool	State of Illinois	LaSalle	Large or Smallmouth Bass (14) Large or Smallmouth Bass White, Black, or Hybrid Crappie (15)	. 18 inch Minimum Length Limit
Indian Boundary South Pond	Frankfort Square Park District	Will	All Fish	. 2 Pole and Line Fishing Only (1) . 6 Fish Daily Harvest Limit
Iroquois & Kankakee Rivers and their Tributaries	State of Illinois	Multiple	Walleye, Sauger and Hybrid Walleye Walleye, Sauger and Hybrid Walleye (14)	. 14 inch Minimum Length Limit Protected Slot Limit with no possession of Fish less than 26 inches and greater than or equal to 18 inches; 3 Fish Daily Harvest Limit of which only 1 Fish can be greater than or equal to 26 inches (47)
Island Pond	Boone County Conservation District	Boone	Large or Smallmouth Bass (14) All Fish	. 2 Pole and Line Fishing Only (1) . 6 Fish Daily Harvest Limit
Jackson Park (Columbia Basin) Lagoon	Chicago Park District	Cook	All Fish	. 2 Pole and Line Fishing Only (1) . 4 Fish Daily Harvest Limit
Jericho Lake	Fox Valley Park District	Kane	Large or Smallmouth Bass (14) All Fish Black, White, or Hybrid Crappie White, Black, or Hybrid Crappie (15)	. 2 Pole and Line Fishing Only (1) . 9 inch Minimum Length Limit . 15 Fish Daily Harvest Limit . 3 Fish Daily Harvest Limit
Jim Edgar/Panther Creek Fish and Wildlife Area, Drake Lake	Jim Edgar/Panther Creek Fish and Wildlife Area	Cass	Large or Smallmouth Bass (14) All Fish Bluegill or Redear Sunfish (14) Large or Smallmouth Bass Channel Catfish	. 2 Pole and Line Fishing Only (1) . 10 Fish Daily Harvest Limit . 15 inch Minimum Length Limit
Jim Edgar/Panther Creek Fish and Wildlife Area, Prairie Lake and all Ponds	Jim Edgar/Panther Creek Fish and Wildlife Area	Cass	Large or Smallmouth Bass (14) All Fish	. 2 Pole and Line Fishing Only (1) . 6 Fish Daily Harvest Limit . 15 inch Minimum Length Limit
Jim Edgar/Panther Creek Fish and Wildlife Area, Gridley Lake	Jim Edgar/Panther Creek Fish and Wildlife Area	Cass		. 15 inch Minimum Length Limit
Johnson Sauk Trail Lake & Pond	Johnson Sauk Trail State Park	Henry	All Fish	. 6 Fish Daily Harvest Limit
Jones Park Lake	City of East St. Louis	St. Clair	All Fish Channel Catfish Trout Trout	. 6 Fish Daily Harvest Limit . Fall Closed Season (10)
Jubilee College State Park Pond	Jubilee College State Park	Peoria	Large or Smallmouth Bass (14) All Fish	. 2 Pole and Line Fishing Only (1) . 6 Fish Daily Harvest Limit

Statewide Sportfishing Regulations are enforced in addition to each area's Site Specific Regulations

etatomico e	portioning regulat			e opeomo negulationo
WATER AREA	OWNERSHIP	COUNTY	FISH SPECIES	REGULATION / CREEL LIMIT
Kankakee River (from the Kankakee Dam to the Willmington Dam on the Kankakee River, including tributaries)	State of Illinois	Multiple		3 Fish Daily Harvest Limit (37) Protected Slot Length Limit with only 1 Fish greater than or equal to 18 inches and 2 Fish less than 12 inches (37)
Kankakee-Iroquois Rivers and their Tributaries	State of Illinois	Multiple	Walleye, Sauger, and Hybrid Walleye Walleye, Sauger, and Hybrid Walleye (14)	. 14 inch Minimum Length Limit Protected Length Limit with no posses- sion of Fish less than 26 inches and greater than or equal to 18 inches 3 Fish Daily Harvest of which only 1 Fish can be greater than or equal to 26 inches (47)
Kaskaskia River Fish and Wildlife Area – Doza Creek Wildlife Management Area	State of Illinois	St.Clair	Recreational Use Restriction	. Waterfowl Refuge or Hunting Area (33)
Kendall Co. Lake #1	Kendall County Forest Preserve District	Kendall	Large or Smallmouth Bass (14) All Fish Bluegill or Redear Sunfish (14) Channel Catfish	. 2 Pole and Line Fishing Only (1) . 10 Fish Daily Harvest Limit . 6 Fish Daily Harvest Limit
Kent Creek	State of Illinois	Winnebago	Trout	. Catch and Release Fishing Only (9)
Kickapoo State Park Lakes & Pond	Kickapoo State Park	Vermilion	Large or Smallmouth Bass (14) All Fish Bluegill or Redear Sunfish (14) Channel Catfish	. 10 Fish Daily Harvest Limit
Kincaid City Reservoir	City of Kincaid	Christian	All Fish Channel Catfish Large or Smallmouth Bass	. 2 Pole and Line Fishing Only (1) (5) . 6 Fish Daily Harvest Limit . 15 inch Minimum Length Limit
King Park Lagoon	City of Pittsfield	Pike	All Fish	. 6 Fish Daily Harvest Limit . Spring Closed Season (11)
Kinkaid Lake	Kinkaid Lake State Fish and Wildlife Area	Jackson		. 3 Fish Daily Harvest Limit . 48 inch Minimum Length Limit (40) . All live bait greater than 8 inches must be rigged with a quick set rig (43) . 9 inch Minimum Length Limit
Kinmundy Reservoir	City of Kinmundy	Marion	Channel Catfish	. 6 Fish Daily Harvest Limit . 2 Pole and Line Fishing Only (1) (5)
Kishwaukee River and South Branch of Kishwaukee River and Tributaries	State of Illinois	Multiple	Smallmouth Bass	. 14 inch Minimum Length Limit
Lake Atwood	McHenry County Conservation District	McHenry	Large or Smallmouth Bass (14) All Fish	. 2 Pole and Line Fishing Only (1) . 6 Fish Daily Harvest Limit . 15 inch Minimum Length Limit

Statewide Sportfishing Regulations are enforced in addition to each area's Site Specific Regulations

WATER AREA	OWNERSHIP	COUNTY	FISH SPECIES	REGULATION / CREEL LIMIT
Lake Bloomington	City of Bloomington	McLean	White, Black, or Hybrid	 25 Fish Daily Harvest Limit 15 inch Minimum Length Limit 3 Fish Daily Harvest Limit 10 Fish Daily Harvest Limit, with no more than 3 Fish greater than or equal to 17 inches (17) 15 Fish Daily Harvest Limit with no more than 5 Fish greater than or equal to 10 inches 18 inch Minimum Length Limit
Lake Carlton	Morrison-Rockwood State Park	Whiteside	Large or Smallmouth Bass (14) All Fish	. 2 Pole and Line Fishing Only (1) . 6 Fish Daily Harvest Limit . 14 inch Minimum Length Limit . 36 inch Minimum Length Limit . All live bait greater than 8 inches must be rigged with a quick set rig (43)
Carlton Silt Basin	State of Illinois	Whiteside		Catch and Release Fishing Only (9) 2 Pole and Line Fishing Only (1) 8 inch Minimum Length Limit
Lake Chaminwood	Will County Forest Preserve District	Will	Large or Smallmouth Bass Large or Smallmouth Bass (14) All Fish Bluegill or Redear Sunfish (14) Channel Catfish White, Black, or Hybrid Crappie (15)	. 1 Fish Daily Harvest Limit . 2 Pole and Line Fishing Only (1) . 15 Fish Daily Harvest Limit . 3 Fish Daily Harvest Limit
Lake Co. Forest Preserve District Lakes (except Independence Grove Lake)	Lake County Forest Preserve District	Lake	Large or Smallmouth Bass (14) All Fish	. 2 Pole and Line Fishing Only (1) . 3 Fish Daily Harvest Limit . 15 inch Minimum Length Limit
Lake Decatur, (including all boundaries within the City of Decatur) from the dam to the Sangamon Highway 25 (North Oakley Road) and the area west of Baltimore Ave. Does not include the tailwater	City of Decatur	Macon	All Fish Large or Smallmouth Bass White, Black, or Hybrid Crappie White, Black, or Hybrid Crappie (15)	. 10 inch Minimum Length Limit
Lake Depue Fish and Wildlife Area	State of Illinois	Bureau	Recreational Use Restriction	. Waterfowl Refuge or Hunting Area (33)
Lake Eureka	City of Eureka	Woodford	Large or Smallmouth Bass (14) Bluegill or Redear Sunfish (14) Black, White or Hybrid Crappie (15)	. 25 Fish Daily Harvest Limit . 25 Fish Daily Harvest Limit . 6 Fish Daily Harvest Limit . 18 inch Minimum Length Limit

Statewide Sportfishing Regulations are enforced in addition to each area's Site Specific Regulations

WATER AREA	OWNERSHIP	COUNTY	FISH SPECIES	REGULATION / CREEL LIMIT
Lake George	Loud Thunder Forest Preserve	Rock Island	All Fish . Channel Catfish . Large or Smallmouth Bass . Pure Muskellunge . Recreational Use Restrictions Striped, White, or Hybrid Striped Bass . Striped, White, or Hybrid Striped Bass (16) . White, Black, or Hybrid Crappie (15) .	 6 Fish Daily Harvest Limit 14 inch Minimum Length Limit 36 inch Minimum Length Limit All live bait greater than 8 inches must be rigged with a quick set rig (43) 17 inch Minimum Length Limit 1 Fish Daily Harvest Limit
Lake Jacksonville	City of Jacksonville	Morgan	Channel Catfish Large or Smallmouth Bass Large or Smallmouth Bass (14) Striped, White, or Hybrid Striped Bass Striped, White, or Hybrid Striped Bass (16) White, Black, or Hybrid	. 3 Fish Dailý Harvest Limit . Protected Slot Length Limit; 14-18 inches . 17 inch Minimum Length Limit
Lake Kakusha	City of Mendota	LaSalle	Large or Smallmouth Bass (14) All Fish	. 2 Pole and Line Fishing Only (1) . 6 Fish Daily Harvest Limit . 14 inch Minimum Length Limit
Lake Le-Aqua-Na	Lake Le-Aqua-Na State Park	Stephenson	Large or Smallmouth Bass (14) All Fish Channel Catfish Large or Smallmouth Bass White, Black, or Hybrid Crappie (15)	. 2 Pole and Line Fishing Only (1) . 6 Fish Daily Harvest Limit . 14 inch Minimum Length Limit
Lake Le-Aqua-Na Kids Only Fishing Pond	Lake Le-Aqua-Na State Park	Stephenson	Bluegill or Redear Sunfish and Their Hybrids Channel Catfish Recreational Use Restrictions	. 1 Fish Daily Harvest Limit
Lake Lou Yaeger	City of Litchfield	Montgomery	Large or Smallmouth Bass (14) All Fish	. 2 Pole and Line Fishing Only (1) . 6 Fish Daily Harvest Limit
Lake Mattoon	City of Mattoon	Coles/Cumberland/ Shelby	All Fish Channel Catfish Large or Smallmouth Bass White, Black or Hybrid Crappie (15) .	. 6 Fish Daily Harvest Limit
Lake Mendota	City of Mendota	LaSalle	Large or Smallmouth Bass (14) Large or Smallmouth Bass All Fish	. 2 Pole and Line Fishing Only (1) . 6 Fish Daily Harvest Limit

Statewide Sportfishing Regulations are enforced in addition to each area's Site Specific Regulations

WATER AREA	OWNERSHIP	COUNTY	FISH SPECIES	REGULATION / CREEL LIMIT
Lake Michigan (Illinois Portion) (49)	State of Illinois	Lake/Cook	Large or Smallmouth Bass Large or Smallmouth Bass (14) Lake Whitefish and Round Whitefish	 1 Fish Daily Harvest Limit 12 Fish Daily Harvest Limit, singly or in the aggregate 5 Fish Daily Harvest Limit, singly or in the aggregate, except for Lake Trout 10 inch Minimum Length Limit 2 Fish Daily Harvest Limit 15 Fish Daily Harvest Limit
Lake Milliken	Des Plaines Conservation Area	Will	All Fish	. 6 Fish Daily Harvest Limit . Catch and Release Only
Lake Mingo & Kennekuk Cove Park Ponds	Vermilion County Conservation Area	Vermilion	Bluegill or Redear Sunfish (14) Channel Catfish Large or Smallmouth Bass (14) Large or Smallmouth Bass Pure Muskellunge	 .3 Fish Daily Harvest Limit . No more than 1 fish greater than or equal to 15 inches and 2 Fish less than 15 inches (25) .36 inch Minimum Length Limit (40) . All live bait greater than 8 inches must be rigged with a quick set rig (43) .9 inch Minimum Length Limit
Lake Murphysboro	Lake Murphysboro State Park	Jackson	Large or Smallmouth Bass (14) All Fish Channel Catfish	. 2 Pole and Line Fishing Only (1)
Lake Nellie	City of St. Elmo	Fayette	Large or Smallmouth Bass (14) All Fish	. 2 Pole and Line Fishing Only (1) (5) . 6 Fish Daily Harvest Limit
Lake of the Woods & Elk's Pond	Champaign County Forest Preserve District	Champaign	Channel Catfish	 2 Pole and Line Fishing Only (1) No more than 5 fish greater than or equal to 7 inches; unlimited Daily Harvest Limit for Fish less than 7 inches 6 Fish Daily Harvest Limit 15 inch Minimum Length Limit All live bait greater than 8 inches must be rigged with a quick set rig (43)
Lake Opeka	Des Plaines Park Park District	Cook	All Fish White, Black or Hybrid Crappie (15) Bluegill, Pumpkinseed or Hybrid Sunfish Large or Smallmouth Bass (14)	. 15 Fish Daily Harvest Limit . 15 Fish Daily Harvest Limit
Lake Owen	Hazel Crest Park District	Cook	All Fish	. 2 Pole and Line Fishing Only (1) . 6 Fish Daily Harvest Limit
Lake Paradise	City of Mattoon	Coles	All Fish	. 6 Fish Daily Harvest Limit
Lake Sara	City of Effingham	Effingham	Large or Smallmouth Bass White, Black, or Hybrid Crappie (15)	 Protected Slot Length Limit; 15-18 inches 6 Fish Daily Harvest Limit 25 Fish Daily Harvest Limit

Statewide Sportfishing Regulations are enforced in addition to each area's Site Specific Regulations

WATER AREA	OWNERSHIP	COUNTY	FISH SPECIES	REGULATION / CREEL LIMIT
Lake Shelbyville (21)	U.S. Army Corps of Engineers	Moultrie/Shelby	Recreational Use Restrictions Striped Bass	. 48 inch Minimum Length Limit (40) . Waterfowl Refuge or Hunting Area (During the regular waterfowl season, no bank or boat fishing shall be permit- ted on the Kaskaskia River from the Strickland Boat Access north to the Illinois Central Railroad Bridge from one half hour before sunrise to 1 p.m.) All live bait greater than 8 inches must be rigaded with a quick set rig (43)
Lake Shelbyville Project Ponds (except Woods Lake), and Lake Shelbyville State Fish and Wildlife Area Ponds	U.S. Army Corps of Engineers	Moultrie/Shelby	White, Black, or Hybrid	. 6 Fish Daily Harvest Limit
Lake Shermerville	Northbrook Park District	Cook	Large or Smallmouth Bass (14) All Fish	. 2 Pole and Line Fishing Only (1) . 15 Fish Daily Harvest Limit . 3 Fish Daily Harvest Limit . 15 inch Minimum Length Limit
Lake Sinnissippi	State of Illinois	Whiteside	Recreational Use Restrictions	. Waterfowl Refuge or Hunting Area (33)
Lake Springfield	City of Springfield	Sangamon	All Fish Large or Smallmouth Bass White, Black, or Hybrid Crappie White, Black, or Hybrid Crappie (15)	. 10 inch Minimum Length Limit
Lake Storey	City of Galesburg	Knox	Large or Smallmouth Bass (14) All Fish	. 2 Pole and Line Fishing Only (1) (5) . 25 Fish Daily Harvest Limit . 6 Fish Daily Harvest Limit . 42 inch Minimum Length Limit . All live bait greater than 8 inches must be rigged with a quick set rig (43)
Lake Strini	Village of Romeoville	Will	All Fish	. 6 Fish Daily Harvest Limit
Lake Sule	Flagg-Rochelle Park District	Ogle	Large or Smallmouth Bass (14) All Fish	. 2 Pole and Line Fishing Only (1) . 5 Fish Daily Harvest Limit . 6 Fish Daily Harvest Limit . 14 inch Minimum Length Limit . 36 inch Minimum Length Limit . All live bait greater than 8 inches must be rigged with a quick set rig (43)

Statewide Sportfishing Regulations are enforced in addition to each area's Site Specific Regulations

WATER AREA	OWNERSHIP	COUNTY	FISH SPECIES	REGULATION / CREEL LIMIT
Lake Taylorville	City of Taylorville	Christian	Large or Smallmouth Bass White, Black, or Hybrid Crappie	 15 Inch Minimum Length Limit 25 Fish Daily Harvest Limit with no more than 10 Fish greater than or equal to 10 inches
Lake Vermilion	Vermilion County Conservation District	Vermilion	Large or Smallmouth Bass	. 2 Pole and Line Fishing Only (1) (26) (except that sport fishermen may harvest carp, carpsuckers, buffalo, gar, bowfin, and suckers by pitchfork, gigs, bow and arrow or bow and arrow devices north of Boiling Springs Road, but not within 300 feet around wetland boardwalk . 15 inch Minimum Length Limit . 10 Fish Daily Harvest Limit for Fish less than 10 inches; 10 Fish Daily Harvest Limit for Fish greater than or equal to 10 inches (23)
Lake Victoria	City of South Beloit	Winnebago	Large or Smallmouth Bass (14) All Fish	. 2 Pole and Line Fishing Only (1) . 6 Fish Daily Harvest Limit
Lake Williamsville	City of Williamsville	Sangamon	All Fish	
LaSalle Lake	LaSalle Lake State Fish and Wildlife Area	LaSalle	Striped, White, or Hybrid Striped	. 1 Fish Daily Harvest Limit
Levings Lake	Rockford Park District	Winnebago	Large or Smallmouth Bass (14) All Fish	. 2 Pole and Line Fishing Only (1) . 6 Fish Daily Harvest Limit
Lincoln Log Cabin Pond	Lincoln Log Cabin Historical Site	Coles	Large or Smallmouth Bass (14) All Fish	. 2 Pole and Line Fishing Only (1) . 6 Fish Daily Harvest Limit
Lincoln Park North Lagoon	Chicago Park District	Cook	All Fish	. Closed to Fishing
Lincoln Park South Lagoon	Chicago Park District	Cook	All Fish	. Closed to Fishing
Lincoln Trail Lake	Lincoln Trail State Park	Clark	Large or Smallmouth Bass	. 2 Pole and Line Fishing Only (1) . 6 Fish Daily Harvest Limit
Litchfield City Lake	City of Litchfield	Montgomery	Large or Smallmouth Bass (14) White, Black, or Hybrid Crappie (15)	. 1 Fish greater than or equal to 15 inches and/or 2 Fish less than 15 inches (25) 3 Fish Daily Harvest Limit . 15 Fish Daily Harvest Limit

Statewide Sportfishing Regulations are enforced in addition to each area's Site Specific Regulations

Chatomac of	por morning regulati		n addition to each area's Sit	e opeonio negulationo
WATER AREA	OWNERSHIP	COUNTY	FISH SPECIES	REGULATION / CREEL LIMIT
Little Casters Pond	Boone County Conservation District	Boone	Large or Smallmouth Bass (14) All Fish	. 2 Pole and Line Fishing Only (1) . 6 Fish Daily Harvest Limit
Loami Reservoir	City of Loami	Sangamon	All Fish	. 6 Fish Daily Harvest Limit
Mackinaw Ponds 1 & 2	Mackinaw State Fish and Wildlife Area	Tazewell	Bluegill or Redear Sunfish (14) Large or Smallmouth Bass Large or Smallmouth Bass (14)	. 15 inch Minimum Length Limit
Macon County Conservation District Ponds (see also Rock Springs Pond and Rock Springs Bike Trail Pond)	Macon County Conservation District	Macon	All Fish	. 2 Pole and Line Fishing Only (1)
Maple Lake	Cook County Preserve District	Cook	All Fish Bluegill, Redear, or Pumpkinseed Sunfish (14) Channel Catfish Large or Smallmouth Bass White, Black, or Hybrid Crappie (15)	. 15 Fish Daily Harvest Limit . 6 Fish Daily Harvest Limit . 14 inch Minimum Length Limit
Marine Heritage Lake	Village of Marine	Madison	Large or Smallmouth Bass (14) All Fish	. 2 Pole and Line Fishing Only (1) . 25 Fish Daily Harvest Limit . 6 Fish Daily Harvest Limit
Marissa City Lake	City of Marissa	St. Clair	All Fish	
Marquette Park Lagoon	Chicago Park District	Cook	All Fish	. 2 Pole and Line Fishing Only (1) . 4 Fish Daily Harvest Limit
Marshall County Conservation Area – Sparland Unit	Marshall County Conservation Area	Marshall	Recreational Use Restrictions	. Waterfowl Refuge or Hunting Area (33)
Marshall County Conservation Area (Fishing Ditch)	Marshall County Conservation Area	Marshall	All Fish Recreational Use Restrictions Large or Smallmouth Bass (14) Large or Smallmouth Bass (14)	. Waterfowl Refuge or Hunting Area (33) . 12 inch Minimum Length Limit
Mascoutah Reservoir	City of Mascoutah	St. Clair	Large or Smallmouth Bass (14) All Fish	. 2 Pole and Line Fishing Only (1) . 6 Fish Daily Harvest Limit
Matthiessen Lake	Matthiessen State Park	LaSalle	All Fish	. 10 Fish Daily Harvest Limit . 6 Fish Daily Harvest limit
Mautino Fish and Wildlife Area	Mautino Fish and Wildlife Area	Bureau	Large or Smallmouth Bass (14) All Fish Bluegill or Redear Sunfish (14) Channel Catfish Large or Smallmouth Bass	. 2 Pole and Line Fishing Only (1) (34) . 10 Fish Daily Harvest Limit . 6 Fish Daily Harvest Limit
Mauvaise Terre/Morgan Lake	City of Jacksonville	Morgan	All Fish	. 2 Pole and Line Fishing Only (1) . 15 inch Minimum Length Limit

Statewide Sportfishing Regulations are enforced in addition to each area's Site Specific Regulations

WATER AREA	OWNERSHIP	COUNTY	FISH SPECIES	REGULATION / CREEL LIMIT
Mazonia Lakes & Ponds (excluding Ponderosa Lake)	Mazonia State Fish and Wildlife Area	Grundy/Kankakee	Large or Smallmouth Bass (14) All Fish	. 2 Pole and Line Fishing Only (1) . 6 Fish Daily Harvest Limit . 15 inch Minimum Length Limit . Waterfowl Refuge or Hunting Area (33)
McCullom Lake	City of McHenry	McHenry	Large or Smallmouth Bass (14) All Fish	. 2 Pole and Line Fishing Only (1) . 25 Fish Daily Harvest Limit . 6 Fish Daily Harvest Limit
McKinley Park Lagoon	Chicago Park District	Cook	All Fish Channel Catfish	
McLeansboro City Lakes	City of McLeansboro	Hamilton	All Fish	. 6 Fish Daily Harvest Limit
Mechanicsburg Park Pond	City of Mechanicsburg	Sangamon	Large or Smallmouth Bass (14) All Fish	. 2 Pole and Line Fishing Only (1) . 3 Fish Daily Harvest Limit
Meredosia Lake – Cass County Portion	State of Illinois	Cass	Recreational Use Restrictions	. Meandered waters only; All boat traffic is prohibited from operating on mean- dered waters (except non motorized boats may be used to assist in the retrieval of waterfowl shot from private land) from the period from one week before waterfowl season opens until the season closes; hunting and/or any other activity is prohibited during the period from one week before waterfowl season opens until the season closes.
Meredosia Lake – Cass County Portion Only (meandered waters only)	State of Illinois	Cass	Recreational Use Restrictions	. Waterfowl Refuge or Hunting Area (33)
Mermet State Lake	Mermet Lake Conservation Area	Massac	Channel Catfish	. 16 inch Minimum Length Limit 3 Fish Daily Harvest Limit . Waterfowl Refuge or Hunting Area (33)
Middle Fork Forest Preserve Pond	Champaign County Forest Preserve	Champaign	All Fish Bluegill or Redear Sunfish (14) Channel Catfish Large or Smallmouth Bass	. 6 Fish Daily Harvest Limit
Middle Fork of the Vermilion River	Kickapoo State Park and Middle Fork Fish and Wildlife Area	Vermilion	All Fish	. 2 Pole and Line Fishing Only (1)
Mill Creek Lake	Clark County Park District	Clark	All Fish Channel Catfish Pure Muskellunge Recreational Use Restrictions White, Black, or Hybrid	. 6 Fish Daily Harvest Limit

Statewide Sportfishing Regulations are enforced in addition to each area's Site Specific Regulations

WATER AREA	OWNERSHIP	COUNTY	FISH SPECIES	REGULATION / CREEL LIMIT
Mill Race Ponds	Belvidere Park District	Boone	All Fish	2 Pole and Line Fishing Only (1) 6 Fish Daily Harvest Limit Spring Closed Season (11)
Miller Park Lake	Bloomington Park District	McLean	Channel Catfish	2 Pole and Line Fishing Only (1) 3 Fish Daily Harvest Limit 15 inch Minimum Length Limit
Mineral Springs Park Lagoon	City of Pekin	Tazewell	All Fish	2 Pole and Line Fishing Only (1) 6 Fish Daily Harvest Limit Fall Closed Season (10)
Mississippi River (between IL & IA)	State of Illinois	Multiple	Bluegill or Pumpkinseed Sunfish Large or Smallmouth Bass Large or Smallmouth Bass (14) . Northern Pike	5 Fish Daily Harvest Limit Snagging for paddlefish is permitted from one half hour before sunrise to one half hour after sunset daily, March 1 through April 15 within a 500 yard downstream limit below locks and dams on the Mississippi River between Illinois and lowa; daily harvest limit is 2 fish; the maximum length limit for paddlefish taken from the Mississippi River between Illinois and lowa is 33 inches eye fork length (all paddlefish greater than or equal to 33 inches eye to fork length must be immediately released back to the Mississippi River); no sorting allowed; once the daily limit of paddle- fish has been reached, snagging must cease. Paddlefish may be released at the angler's discretion once they are
			Recreational Use Restrictions	included in the daily limit. Any tagged sport fishing device may not be left unattended for more than 24 hours or must be completely removed. Maximum treble hook size is 5/0; gaffs may not be used to land paddlefish. Spring Lake in Carroll County is closed to fishing during the 7 days prior to the regular duck season and during the regular duck and Canada goose season except in areas posted as open to fishing.
			Rock Bass Striped, White, Yellow or Hybrid Striped Bass	25 Fish Daily Harvest Limit
				15 inch Minimum Length Limit with no possession of fish greater than or equal to 20 inches and less than 27 inches Protected Slot Length Limit (24)
				6 Fish Daily Harvešt Limit with no more than 1 walleye greater than or equal to 27 inches in total length.
			White, Black, or Hybrid Crappie (15)	25 Fish Daily Harvest Limit singly or in the aggregate
				20 FISH Daily Harvest Ellint

Statewide Sportfishing Regulations are enforced in addition to each area's Site Specific Regulations

WATER AREA	OWNERSHIP	COUNTY	FISH SPECIES	REGULATION / CREEL LIMIT
Mississippi River (between IL & MO)	State of Illinois	Multiple		. 10 Fish Dailý Harvest Limit . 12 inch Minimum Length Limit . 6 Fish Daily Harvest Limit
			Recreational Use Restrictions	All Nongame Species Combined - 100 Total Fish Daily Harvest Limit (Excludes endangered and threatened species and the following game species: Crappie, Channel/Blue/Flathead Catfish, Rock Bass, Warmouth, White/Yellow/Striped/Hybrid Striped Bass, Trout, Largemouth/Smallmouth/ Spotted Bass, Muskellunge, Northern Pike, Chain/Grass Pickerel, Walleye, Sauger, Paddlefish)
			Recreational Use Restrictions	Waterfowl Refuge or Hunting Area (Boating prohibited on refuge area (Ellis Bay) immediately upstream of Melvin Price Lock and Dam 26 over- flow dike from October 15 - April 15. Any tagged sport fishing device may not be left unattended for more than 24 hours or must be completely removed.)
			Striped, White, Yellow or Hybrid Striped Bass (16)	. 30 Fish Daily Harvest Limit singly or in the aggregate – statewide regulation limiting daily harvest to 3 fish greater than or equal to 17 inches is not in effect on the Mississippi River between Illinois and Missouri.
			Walleye and Sauger	. 6 Fish Daily Harvest Limit
Mississippi River Pools 16, 17, 18, 21, 22, 24	State of Illinois	Multiple	Recreational Use Restrictions	. Waterfowl Refuge or Hunting Area (33)
Mississippi River Pools 25 and 26	State of Illinois	Multiple	Recreational Use Restrictions	. Waterfowl Refuge or Hunting Area (19)
Monee Reservoir	Will County Forest Preserve District	Will	Large or Smallmouth Bass (14) All Fish	. 2 Pole and Line Fishing Only (1) . 6 Fish Daily Harvest Limit . 15 inch Minimum Length Limit

Statewide Sportfishing Regulations are enforced in addition to each area's Site Specific Regulations

WATER AREA	OWNERSHIP	COUNTY	FISH SPECIES	REGULATION / CREEL LIMIT
Montrose Lake	City of Montrose	Cumberland	All Fish	. 6 Fish Daily Harvest Limit
Morgan Lake	City of Jacksonville	Morgan		.Fall Closed Season; Catch and Release Fishing is permitted (9) (10) . Spring Closed Season; Catch and Release Fishing is permitted (9) (11)
Mt. Olive City Lakes (Old and New)	City of Mt. Olive	Macoupin	Large or Smallmouth Bass (14) All Fish	. 2 Pole and Line Fishing Only (1) . 6 Fish Daily Harvest Limit
Mt. Pulaski Park District Lake	Mt. Pulaski Park District	Logan	All Fish	. 3 Fish Daily Harvest Limit
Mt. Sterling Lake	City of Mt. Sterling	Brown	Large or Smallmouth Bass All Fish Channel Catfish	 Protected Slot Length Limit with no possession of Fish less than 15 inches and greater than or equal to 12 inches (3) 2 Pole and Line Fishing Only (1) 6 Fish Daily Harvest Limit
Mt. Vernon City Park Lake	City of Mt. Vernon	Jefferson	Large or Smallmouth Bass (14) All Fish	. 2 Pole and Line Fishing Only (1) (5) . 6 Fish Daily Harvest Limit
Mt. Vernon Game Farm Pond	Mt. Vernon Game Farm	Jefferson	All Fish	. Fall Closed Season (10)
Mundelein Park District Ponds	City of Mundelein	Lake	Large or Smallmouth Bass (14) All Fish	. 2 Pole and Line Fishing Only (1) . 6 Fish Daily Harvest Limit
Nashville City Lake	City of Nashville	Washington	Large or Smallmouth Bass All Fish Channel Catfish	1 Fish Daily Harvest Limit . 2 Pole and Line Fishing Only (1)
Newton Lake (41) (33)	Newton Lake State Fish and Wildlife Area	Jasper		 3 Fish Daily Harvest Limit 2 Pole and Line Fishing Only (1) (5) The cold water arm of Newton Lake shall be closed daily from one half hour before sunrise until 1:00 p.m. to all fishing and boat traffic except for legal waterfowl hunters during waterfowl season com- mencing with regular duck season through the close of the Canada goose and regular duck season; fishing tournaments prohibited from June 1 through August 31. Lake closed to fishing during firearm deer seasons. 10 inch Minimum Length Limit
Norris City Reservoir	City of Norris City	White	All Fish Channel Catfish Large or Smallmouth Bass	. 6 Fish Daily Harvest Limit
Oakland City Lake	City of Oakland	Coles	All Fish	. 6 Fish Daily Harvest Limit

Statewide Sportfishing Regulations are enforced in addition to each area's Site Specific Regulations

WATER AREA	OWNERSHIP	COUNTY	FISH SPECIES	REGULATION / CREEL LIMIT
Oblong Lake	City of Oblong	Crawford	All Fish	. 6 Fish Daily Harvest Limit . 15 inch Minimum Length Limit
Ohio River – Smithland Pool Tributary Streams (in Pope/Hardin/Gallatin Counties, excluding Wabash River and Saline River Above Route 1 Bridge)	State of Illinois	Multiple	Large or Smallmouth Bass Recreational Use Restrictions	. 12 inch Minimum Length Limit . Waterfowl Refuge or Hunting Area
Ohio River (between Illinois & Kentucky)	State of Illinois	Multiple	Large or Smallmouth Bass Large or Smallmouth Bass (14) Muskie or Tiger Muskie Muskie or Tiger Muskie Morthern Pike Northern Pike Striped, White, Yellow or Hybrid Striped Bass Walleye, Sauger, or Hybrid Walleye (14) White, Black, or Hybrid Crappie (15)	 6 Fish Daily Harvest Limit 36 inch Minimum Length Limit 1 Fish Daily Harvest Limit No Minimum Length Limit No Fish Daily Harvest Limit 30 Fish Daily Harvest Limit singly or in the aggregate, of which no more than 4 Fish may be greater than or equal to 15 inches (32) 14 inch Minimum Length Limit 6 Fish Daily Harvest Limit
Ohio River (between Illinois & Kentucky) and Wabash River (between Illinois and Indiana)	State of Illinois	Multiple	Blue Catfish and Flathead Catfish Blue Catfish and Flathead Catfish Channel Catfish	. 1 Fish Daily Harvest Limit for Fish greater than or equal to 28 inches . No Daily Harvest Limit for Fish greater than or equal to 13 inches and less than 28 inches
Old Kinmundy Reservoir	City of Kinmundy	Marion	All Fish	. 2 Pole and Line Fishing Only (1) (5) . 6 Fish Daily Harvest Limit . 15 inch Minimum Length Limit
Olson Lake	Rock Cut State Park	Winnebago	Large or Smallmouth Bass (14) All Fish	. 2 Pole and Line Fishing Only (1) . 6 Fish Daily Harvest Limit
Omaha City Reservoir	City of Omaha	Gallatin	All Fish	. 6 Fish Daily Harvest Limit
Omaha Township Reservoir	City of Omaha	Gallatin	All Fish	. 6 Fish Daily Harvest Limit
Otter Lake	Otter Lake Water Commission	Macoupin	Channel Catfish Large or Smallmouth Bass Pure Muskellunge	. 2 Pole and Line Fishing Only (1) (5) . 6 Fish Daily Harvest Limit

Statewide Sportfishing Regulations are enforced in addition to each area's Site Specific Regulations

WATER AREA	OWNERSHIP	COUNTY	FISH SPECIES	REGULATION / CREEL LIMIT
Palmissano Pond (Stern's Park Quarry)	Chicago Park District	Cook	All Fish	. Catch and Release Fishing Only (9) . 2 Pole and Line Fishing Only (1)
Palmyra – Modesto Water Commission Lake	Palmyra/Modesto Water Commission	Macoupin	Large or Smallmouth Bass (14) All Fish	. 2 Pole and Line Fishing Only (1) . 6 Fish Daily Harvest Limit
Pana Lake	City of Pana	Shelby and Christian	Pure Muskellunge	. 6 Fish Daily Harvest Limit . 14 inch Minimum Length Limit . All live bait greater than 8 inch must be rigged with a guick set rig (43)
Paris East & West Lakes	City of Paris	Edgar	All Fish	. 2 Pole and Line Fishing Only (1) (5) . 6 Fish Daily Harvest Limit . 14 inch Minimum Length Limit
Patriot's Park Lake	Kingsbury Park District	Bond	Large or Smallmouth Bass (14) All Fish	. 2 Pole and Line Fishing Only (1) . 6 Fish Daily Harvest Limit . 15 inch Minimum Length Limit
Peabody River King, Pit #3 Lakes and Ponds (see also Willow Lake for additional regulations)	River King State Conservation Area	St Clair	Large or Smallmouth Bass (14) All Fish	. 2 Pole and Line Fishing Only (1) (5) . 6 Fish Daily Harvest Limit . 15 inch Minimum Length Limit . 9 inch Minimum Length Limit
Pecatonica River and Tributaries	State of Illinois	Winnebago/ Stephenson	Smallmouth Bass	. 14 inch Minimum Length Limit
Perry Farm Pond	Bourbonnais Park District	Kankakee	All Fish	. 2 Pole and Line Fishing Only (1) . 6 Fish Daily Harvest Limit
Piasa	State of Illinois	Madison/Jersey	Recreational Use Restrictions	. Waterfowl Refuge or Hunting Area (19)
Pierce Lake	Rock Cut State Park	Winnebago	Channel Catfish Large or Smallmouth Bass Pure Muskellunge	 2 Pole and Line Fishing Only (1) (7) 6 Fish Daily Harvest Limit 15 inch Minimum Length Limit 48 inch Minimum Length Limit (40) All live bait greater than 8 inches must be rigged with a quick set rig (43)
Pinckneyville Lake	City of Pinckneyville	Perry	Large or Smallmouth Bass Large or Smallmouth Bass (14)	. 18 inch Minimum Length Limit
Pine Creek (within the boundaries of White Pines Forest State Park)	State of Illinois	Ogle		. 2 Pole and Line Fishing Only (1) . 14 inch Minimum Length Limit . Fall Closed Season; Catch and Release Fishing is permitted (9) (10) . Spring Closed Season; Catch and Release Fishing is permitted (9) (11)
Piscasaw Creek	State of Illinois	McHenry	Smallmouth Bass	. 14 inch Minimum Length Limit . Spring Closed Season (11)
Pittsfield City Lake	City of Pittsfield	Pike	All Fish Large or Smallmouth Bass Striped, White, or Hybrid Striped Bass Striped, White, or Hybrid Striped Bass (16) Channel Catfish	. 17 inch Minimum Length . 3 Fish Daily Harvest Limit

Statewide Sportfishing Regulations are enforced in addition to each area's Site Specific Regulations

WATER AREA	OWNERSHIP	COUNTY	FISH SPECIES	REGULATION / CREEL LIMIT
Pocahontas Park Ponds	City of Pocahontas	Bond	All Fish	. 15 inch Minimum Length Limit
Ponderosa Lake	Mazonia State Fish and Wildlife Area	Kankakee	Large or Smallmouth Bass (14) All Fish	. 2 Pole and Line Fishing Only (1) . 10 Fish Daily Harvest Limit . 6 Fish Daily Harvest Limit . 15 inch Minimum Length Limit . Waterfowl Refuge or Hunting Area (33)
Powerton Lake	Powerton Lake Fish and Wildlife Area	Tazewell	Recreational Use Restrictions Recreational Use Restrictions Striped, White, or Hybrid Striped	 1 Fish Daily Harvest Limit 2 Pole and Line Fishing Only (1) 6 Fish Daily Harvest Limit, singly or in the aggregate, of which no more than 1 fish greater than or equal to 35 inches Powerton Lake shall be closed to boat traffic except for legal waterfowl hunters from one week prior to regular waterfowl season to February 15, and closed to all unauthorized entry during regular Canada goose and duck season. Waterfowl Refuge or Hunting Area (39) 10 Fish Daily Harvest Limit, singly or in the aggregate, of which no more than 3 fish greater than or equal to 17 inches (17) 18 inch Minimum Length Limit
Prospect Pond	City of Moline	Rock Island	Trout	
Pyramid State Park – Blue Wing Lake, Green Wing Lake and Goldeneye Lake and Mallard Lake	Pyramid State Park	Perry	All Fish Bluegill or Redear Sunfish (14) Channel Catfish	 6 Fish Daily Harvest Limit 48 inch Minimum Length Limit All live bait greater than 8 inches must be rigged with a quick set rig (43) Waterfowl Hunting Area (from November 1 through February 28/29 fishing is permitted in designated areas only, and fishing hours are from one half hour before sunrise to 2 p.m.).
Pyramid State Park – Captain, Denmark, Galum and East Conant Areas – All Lakes and Ponds except Blue Wing Lake, Green Wing Lake, Goldeneye Lake and Mallard Lake	Pyramid State Park	Perry	All Fish Bluegill or Redear Sunfish (14) Channel Catfish Pure Muskellunge Recreational Use Restrictions	 6 Fish Daily Harvest Limit 48 inch Minimum Length Limit All live bait greater than 8 inches must be rigged with a quick set rig (43) Waterfowl Refuge or Hunting Area (all use other than waterfowl hunting prohibited from November 1 through February 28/29)

Statewide Sportfishing Regulations are enforced in addition to each area's Site Specific Regulations

•	0 0			, 0
WATER AREA	OWNERSHIP	COUNTY	FISH SPECIES	REGULATION / CREEL LIMIT
Pyramid State Park Lakes & Ponds (excluding Captain, Denmark, Galum and East Conant Areas)	Pyramid State Park	Perry	č (<i>i</i> ,	 Protected Slot Length Limit with only 1 Fish greater than or equal to 18 inches and/or 5 Fish less than 14 inches (38) 2 Pole and Line Fishing Only (1) (5) 6 Fish Daily Harvest Limit
Raccoon Lake	City of Centralia	Marion	Large or Smallmouth Bass All Fish Channel Catfish	. 2 Pole and Line Fishing Only (1)
Ramsey Lake	Ramsey Lake State Park	Fayette	All Fish	. 25 Fish Daily Harvest Limit . 6 Fish Daily Harvest Limit . 14 inch Minimum Length Limit . 9 inch Minimum Length Limit
Ramsey Lake State Park Ponds	Ramsey Lake State Park	Fayette	All Fish	. 6 Fish Daily Harvest Limit
Randolph County Lake	Randolph County Conservation Area	Randolph	Large or Smallmouth Bass (14) All Fish	. 2 Pole and Line Fishing Only (1) . 6 Fish Daily Harvest Limit . 14 inch Minimum Length Limit
Red Hills Lake	Red Hills State Park	Lawrence	All Fish	. 6 Fish Daily Harvest Limit
Red's Landing Wildlife Management Area	State of Illinois	Calhoun		. (Access to walk-in area closed 7 days prior to duck season) . Waterfowl Refuge or Hunting Area (19)
Redwing Slough/Deer Lake	State of Illinois	Lake	Recreational Use Restrictions	. Waterfowl Refuge or Hunting Area (33)
Rend Lake	U.S. Army Corps of Engineers	Franklin and Jefferson	Large or Smallmouth Bass Recreational Use Restrictions Striped, White, Yellow, or Hybrid Striped Bass (8)	 All jugs must be attended at all times while fishing (2) 14 inch Minimum Length Limit Waterfowl Refuge or Hunting Area (22) (33) 20 Fish Daily Harvest Limit, singly or in the aggregate, of which no more than 3 Fish greater than or equal to 17 inches 25 Fish Daily Harvest Limit with no more than10 Fish greater than or equal to 10 inches
Rend Lake Project Ponds – Jackie Branch Pond, Ina N. Borrow Pit, Green Heron Pond, North Marcum Campground Pond	U.S. Army Corps of Engineers	Franklin and Jefferson	Large or Smallmouth Bass (14) All Fish	. 2 Pole and Line Fishing Only (1) . 10 Fish Daily Harvest Limit . 6 Fish Daily Harvest Limit
Rice Lake Fish and Wildlife Area	State of Illinois	Fulton	Recreational Use Restrictions Large and Smallmouth Bass Large and Smallmouth Bass	. Waterfowl Refuge or Hunting Area (33) . 12 inch Minimum Length Limit . 6 Fish Daily Harvest limit
Ridge Lake	Fox Ridge State Park	Coles	All Fish	. 2 Pole and Line Fishing Only (1) (27) . 14 inch Minimum Length Limit . 14 inch Minimum Length Limit
Riis Park Lagoon	Chicago Park District	Cook	All Fish	. 2 Pole and Line Fishing Only (1) . 4 Fish Daily Harvest Limit
Riprap Landing	State of Illinois	Calhoun	Recreational Use Restrictions	. Waterfowl Refuge or Hunting Area (19)

Statewide Sportfishing Regulations are enforced in addition to each area's Site Specific Regulations

WATER AREA	OWNERSHIP	COUNTY	FISH SPECIES	REGULATION / CREEL LIMIT
River Bend Forest Preserve Lakes (Sunset Lake and Shadow Lake)	Champaign County Forest Preserve District	Champaign	All Fish Bluegill or Redear Sunfish (14) Channel Catfish Large or Smallmouth Bass White, Black, or Hybrid Crappie White, Black, or Hybrid Crappie (15)	 15 Fish Daily Harvest Limit 6 Fish Daily Harvest Limit Protected Length Limit with no more than 1 Fish greater than or equal to 15 inches and 2 Fish less than 15 inches (25) 3 Fish Daily Harvest Limit 9 inch Minimum Length Limit
Riverside Park Lagoon	Moline Park District	Rock Island	All Fish	. 2 Pole and Line Fishing Only (1) . 6 Fish Daily Harvest Limit
Rochester Park Pond	City of Rochester	Sangamon	Large or Smallmouth Bass (14) All Fish	. 2 Pole and Line Fishing Only (1) . 10 Fish Daily Harvest Limit . 3 Fish Daily Harvest Limit
Rock Creek	State of Illinois	Kankakee		2 Pole and Line Fishing Only (1) Fall Closed Season; Catch and Release Fishing is permitted (9) (10) Spring Closed Season; Catch and Release Fishing is permitted (9) (11)
Rock River, from the Sears and Steel Dam downstream to confluence of the Mississippi River	State of Illinois	Rock Island		 15 inch Minimum Length Limit with a 20-27 inch Protected Slot Length Limit (24) 6 Fish Daily Harvest Limit with no more than 1 walleye greater than or equal to 27 inches in total length
Rock River, Wisconsin State Line downstream to confluence of the Mississippi River, including tributaries	State of Illinois	Multiple	Smallmouth Bass	. 14 inch Minimum Length Limit
Rock Springs Bike Trail Pond	Macon County Conservation District	Macon	Large or Smallmouth Bass (14) All Fish	. 2 Pole and Line Fishing Only (1) . 6 Fish Daily Harvest Limit
Rock Springs Pond	Macon County Conservation District	Macon	Large or Smallmouth Bass (14) All Fish	. 2 Pole and Line Fishing Only (1) . 6 Fish Daily Harvest Limit . 15 inch Minimum Length Limit
Roodhouse Park Lake	City of Roodhouse	Green	All Fish	. 2 Pole and Line Fishing Only (1) . 6 Fish Daily Harvest Limit
Route 154 Day Use Pond	State of Illinois	Randolph	Large or Smallmouth Bass (14) All Fish	. 2 Pole and Line Fishing Only (1) . 6 Fish Daily Harvest Limit
Route 6 Quarries (Rock Run Rookery Preserve)	Will County Forest Preserve District	Will	Large or Smallmouth Bass Large or Smallmouth Bass (14) All Fish	. 1 Fish Daily Harvest Limit . 2 Pole and Line Fishing Only (1) . 15 Fish Daily Harvest Limit
Sag Quarry East	Cook County Forest Preserve District	Cook	Bluegill, Redear, or Pumpkinseed Sunfish	. 14 inch Minimum Length Limit . Spring Closed Season (11)

Statewide Sportfishing Regulations are enforced in addition to each area's Site Specific Regulations

WATER AREA	OWNERSHIP	COUNTY	FISH SPECIES	REGULATION / CREEL LIMIT
Sahara Woods Fish and Wildlife Area	State of Illinois	Saline	Large or Smallmouth Bass Large or Smallmouth Bass (14) All Fish	. 1 Fish Daily Harvest Limit . 2 Pole and Line Fishing Only (1) . 15 Fish Daily Harvest Limit . 6 Fish Daily Harvest Limit
Salem Reservoir	City of Salem	Marion	All Fish	
Sam Dale Lake	Sam Dale Conservation Area	Wayne	Channel Catfish Large or Smallmouth Bass Pure Muskellunge	. 14 inch Minimum Length Limit
Sam Dale Trout Pond	Sam Dale Conservation Area	Wayne	All Fish Channel Catfish Large or Smallmouth Bass Trout Trout	. 6 Fish Daily Harvest Limit . 14 inch Minimum Length Limit . Fall Closed Season (10)
Sam Parr Lake	Sam Parr State Park	Jasper	All Fish	
Sand Lake	Illinois Beach State Park	Lake	Large or Smallmouth Bass (14) All Fish	. 2 Pole and Line Fishing Only (1) . 6 Fish Daily Harvest Limit . 15 inch Minimum Length Limit . Fall Closed Season (10)
Sanganois Conservation Area (33) (42)	State of Illinois	Mason/Cass/	Large or Smallmouth Bass	. 12 inch Minimum Length Limit
		Schuyler/Menard		
Sangchris Lake	Sangchris Lake State Park	Christian/ Sangamon	Large or Smallmouth Bass	 2 Pole and Line Fishing Only (1) (45) 15 inch Minimum Length Limit Posted waterfowl refuge closed to all boat traffic during waterfowl season. Bank fishing along the dam shall be permitted. Fishing shall be prohibited in the east and west arms of the lake during the period from 10 days prior to the duck season through the end of the duck season. Fishing shall be prohibited in the west arm of the lake and the east arm of the lake south of the power lines during that portion of the duck season (41). 10 inch Minimum Length Limit
		Christian/	All Fish Large or Smallmouth Bass Recreational Use Restrictions White, Black, or Hybrid Crappie White, Black, or Hybrid Crappie (15) Trout	 2 Pole and Line Fishing Only (1) (45) 15 inch Minimum Length Limit Posted waterfowl refuge closed to all boat traffic during waterfowl season. Bank fishing along the dam shall be permitted. Fishing shall be prohibited in the east and west arms of the lake during the period from 10 days prior to the duck season through the end of the duck season. Fishing shall be prohibited in the west arm of the lake and the east arm of the lake south of the power lines during that portion of the Canada goose season that follows the duck season (41). 10 inch Minimum Length Limit 2 Pole and Line Fishing Only (1) (36) 15 Fish Daily Harvest Limit 6 Fish Daily Harvest Limit 14 inch Minimum Length Limit

Statewide Sportfishing Regulations are enforced in addition to each area's Site Specific Regulations

WATER AREA	OWNERSHIP	COUNTY	FISH SPECIES	REGULATION / CREEL LIMIT
Sesser City Lake	City of Sesser	Franklin	Large or Smallmouth Bass Large or Smallmouth Bass (14) All Fish	. 1 Fish Daily Harvest Limit . 2 Pole and Line Fishing Only (1)
Shabbona Lake	Shabbona Lake State Park	DeKalb	Bluegill or Redear Sunfish (14) Channel Catfish Large or Smallmouth Bass Pure Muskellunge	 2 Pole and Line Fishing Only (1) (48) 10 Fish Daily Harvest Limit 6 Fish Daily Harvest Limit 14 inch Minimum Length Limit 48 inch Minimum Length Limit (40) All live bait greater than 8 inches must be rigged with a quick set rig (43) No sport fishing below dam to fence. 17 inch Minimum Length Limit 3 Fish Daily Harvest Limit 18 inch Minimum Length Limit
Shawnee National Forest – Bay Creek Lake #5 and #8 (Sugar Creek Lake)	U.S. Forest Service	Роре	All Fish	. 6 Fish Daily Harvest Limit
Shawnee National Forest – Dutchman Lake	U.S. Forest Service	Johnson	All Fish	,
Shawnee National Forest – Lake Glendale	U.S. Forest Service	Pope	All Fish	. 6 Fish Daily Harvest Limit
Shawnee National Forest – Little Cache #1	U.S. Forest Service	Johnson	All Fish	. 2 Pole and Line Fishing Only (1) . 6 Fish Daily Harvest Limit . 15 inch Minimum Length Limit
Shawnee National Forest – One Horse Gap Lake	U.S. Forest Service	Pope	All Fish	. 6 Fish Daily Harvest Limit
Shawnee National Forest – Pounds Hollow Lake	U.S. Forest Service	Gallatin	All Fish	
Shawnee National Forest – Tecumseh Lake	U.S. Forest Service	Hardin	All Fish	. 6 Fish Daily Harvest Limit
Shawnee National Forest – Turkey Bayou	U.S. Forest Service	Jackson	All Fish	
Shawnee National Forest – Whoopie Cat Lake	U.S. Forest Service	Hardin	All Fish	. 6 Fish Daily Harvest Limit
Shawnee National Forest Lakes and Ponds less than 10 acres	U.S. Forest Service	Multiple	All Fish	

Statewide Sportfishing Regulations are enforced in addition to each area's Site Specific Regulations

WATER AREA	OWNERSHIP	COUNTY	FISH SPECIES	REGULATION / CREEL LIMIT
Sherman Park Lagoon	Chicago Park District	Cook	All Fish	
Siloam Springs Lake State Park	Siloam Springs	Adams	All Fish	 Protected Slot Length Limit with no possession of fish less than 15 inches or greater than or equal to 12 inches (3) 2 Pole and Line Fishing Only (1) (7) 6 Fish Daily Harvest Limit Fall Closed Season; Catch and Release Fishing is permitted (9) (10) Spring Closed Season; Catch and Release Fishing is permitted (9) (11)
Siloam Springs State Park Buckhorn Unit Waters	Siloam Springs State Park	Brown	Large or Smallmouth Bass Large or Smallmouth Bass (14) All Fish Bluegill or Redear Sunfish Bluegill or Redear Sunfish (14) Channel Catfish	. 1 Fish Daily Harvest Limit . 2 Pole and Line Fishing Only (1) . 8 inch Minimum Length Limit . 10 Fish Daily Harvest Limit
Silver Lake	City of Highland	Madison	Large or Smallmouth Bass Large or Smallmouth Bass (14)	. 15 inch Minimum Length Limit . 3 Fish Daily Harvest Limit
Silver Springs S.P. (Big Lake) & Ponds	Silver Springs State Fish and Wildlife Area	Kendall	All Fish	. 6 Fish Daily Harvest Limit . 15 inch Minimum Length Limit . Fall Closed Season (10) . Spring Closed Season (11)
Skokie Lagoons (Including Skokie Lagoons Spillway and Skokie River downstream to Willow Road)	Cook County Forest Preserve District	Cook	All Fish Bluegill, Redear, or Pumpkinseed Sunfish (14)	. 15 Fish Daily Harvest Limit . 6 Fish Daily Harvest Limit . 14 inch Minimum Length Limit . 3 Fish Daily Harvest Limit . 18 inch Minimum Length Limit
Snakeden Hollow State Fish and Wildlife Area – McMaster Lake & Other Site Waters	State of Illinois	Knox	Large or Smallmouth Bass All Fish Bluegill or Redear Sunfish (14) Channel Catfish Pure Muskellunge Pure Muskellunge Recreational Use Restrictions Walleye, Sauger, or Hybrid Walleye (14) White, Black, or Hybrid	. 2 Pole and Line Fishing Only (1) . 25 Fish Daily Harvest Limit . 6 Fish Daily Harvest Limit . Harvest able Slot Length Limit; 36-42 inches, or 48 inch Minimum Length Limit (52) Protected Slot Length Limit; 42-48 inches
Southwind Park Pond	Springfield Park District	Sangamon	Trout	

Statewide Sportfishing Regulations are enforced in addition to each area's Site Specific Regulations

WATER AREA	OWNERSHIP	COUNTY	FISH SPECIES	REGULATION / CREEL LIMIT
Sparta "T" Lake	City of Sparta	Randolph	Large or Smallmouth Bass (14) All Fish Bluegill or Redear Sunfish Bluegill or Redear Sunfish (14) Channel Catfish Large or Smallmouth Bass White, Black, or Hybrid Crappie White, Black, or Hybrid Crappie (15)	. 2 Pole and Line Fishing Only (1) . 8 inch Minimum Length Limit . 15 Fish Daily Harvest Limit . 6 Fish Daily Harvest Limit . 15 inch Minimum Length Limit . 9 inch Minimum Length Limit
Sparta New City Reservoir (North)	City of Sparta	Randolph	All Fish	. 6 Fish Daily Harvest Limit
Sparta Old City Reservoir (South)	City of Sparta	Randolph County	All Fish	. 15 Fish Daily Harvest Limit . 6 Fish Daily Harvest Limit
Sparta World Shooting and Recreational Complex – Derby Lake	State of Illinois	Randolph	Large or Smallmouth Bass Large or Smallmouth Bass (14) All Fish Bluegill and Redear Sunfish (14) . Channel Catfish Trout White, Black, or Hybrid Crappie White, Black, or Hybrid Crappie (15)	. 1 Fish Daily Harvest Limit . 2 Pole and Line Fishing Only (1) (5) . 15 Fish Daily Harvest Limit . 6 Fish Daily Harvest Limit . Fall Closed Season (10) . Spring Closed Season (11) . 10 inch Minimum Length Limit
Sparta World Shooting and Recreational Complex Lakes	State of Illinois	Randolph	Large or Smallmouth Bass Large or Smallmouth Bass (14) All Fish	. 1 Fish Daily Harvest Limit . 2 Pole and Line Fishing Only (1) (5) . 15 Fish Daily Harvest Limit . 6 Fish Daily Harvest Limit . 10 inch Minimum Length Limit
Sportsman's Club Pond	Decatur Park District	Macon	All Fish Trout Channel Catfish Large or Smallmouth Bass Large or Smallmouth Bass (14)	. Spring Closed Season (11) . 6 Fish Daily Harvest Limit . 14 inch Minimum Length Limit
Spring Lake	City of Macomb	McDonough	Channel Catfish or Blue Catfish (14) Large or Smallmouth Bass Pure Muskellunge Pure Muskellunge	 2 Pole and Line Fishing Only (1) (5) 6 Fish Daily Harvest Limit 15 inch Minimum Length Limit 42 inch Minimum Length Limit 1 Fish Daily Harvest Limit All live bait greater than 8 inches must be rigged with a quick set rig (43) 17 inch Minimum Length Limit 3 Fish Daily Harvest Limit 18 inch Minimum Length Limit
Spring Lakes (North & South)	Spring Lake Conservation Area	Tazewell	Channel Catfish Large or Smallmouth Bass Large or Smallmouth Bass Pure Muskellunge Recreational Use Restrictions Recreational Use Restrictions White, Black, or Hybrid	. 2 Pole and Line Fishing Only (1) (5) . 6 Fish Daily Harvest Limit . Protected Slot Length Limit; 12-18 inches . 3 Fish Daily Harvest Limit

Statewide Sportfishing Regulations are enforced in addition to each area's Site Specific Regulations

etatomiao e	per mering riegaraa			e epeenne negalatione
WATER AREA	OWNERSHIP	COUNTY	FISH SPECIES	REGULATION / CREEL LIMIT
Spring Grove Hatchery Pond	City of Spring Grove	McHenry	Trout	. Fall Closed Season (10)
Spring Pond	Flagg-Rochelle Park District	Ogle	Large or Smallmouth Bass (14) All Fish	. 2 Pole and Line Fishing Only (1)
Starved Rock State Park	State of Illinois	LaSalle	Recreational Use Restrictions	. Waterfowl Refuge or Hunting Area (33)
Staunton City Lake	City of Staunton	Macoupin	Large or Smallmouth Bass (14) All Fish	. 2 Pole and Line Fishing Only (1) . 6 Fish Daily Harvest Limit . 15 inch Minimum Length Limit
Sterling Lake	Lake County Forest Preserve District	Lake	Large or Smallmouth Bass (14) All Fish	 2 Pole and Line Fishing Only (1) 3 Fish Daily Harvest Limit 15 inch Minimum Length Limit 48 inch Minimum Length Limit All live bait greater than 8 inches must be rigged with a quick set rig (43)
Storm Lake	DeKalb Park District	DeKalb	Large or Smallmouth Bass (14) All Fish	. 2 Pole and Line Fishing Only (1) . 6 Fish Daily Harvest Limit
Stump Lake Wildlife Management Area	State of Illinois	Jersey	Recreational Use Restrictions	. Waterfowl Refuge or Hunting Area (19)
Tampier Lake	Cook County Forest Preserve District	Cook	All Fish Bluegill, Redear, or Pumpkinseed Sunfish (14)	. 6 Fish Daily Harvest Limit . 14 inch Minimum Length Limit . 18 inch Minimum Length Limit
Taylorville Park District Pond	Taylorville Park District	Christian	All Fish	. Fall Closed Season (10)
Ten Mile Creek Lakes	Ten Mile Creek State Fish and Wildlife Area	Hamilton/Jefferson	Channel Catfish	. 2 Pole and Line Fishing Only (1) (5)
Three Oaks North Lake	City of Crystal Lake	McHenry	All Fish	. Catch and Release Fishing Only (9) . 2 Pole and Line Fishing Only (1)
Three Oaks South Lake	City of Crystal Lake	McHenry	All Fish	. Catch and Release Fishing Only (9) . 2 Pole and Line Fishing Only (1)
Tilton City Lake	City of Tilton	Vermilion	Large or Smallmouth Bass All Fish Bluegill or Redear Sunfish (14) Channel Catfish Large or Smallmouth Bass	. 2 Pole and Line Fishing Only (1) . 15 Fish Daily Harvest Limit . 3 Fish Daily Harvest Limit

Statewide Sportfishing Regulations are enforced in addition to each area's Site Specific Regulations

WATER AREA	OWNERSHIP	COUNTY	FISH SPECIES	REGULATION / CREEL LIMIT
Toledo Reservoir	City of Toledo	Cumberland		 Protected Slot Length Limit with1 Fish greater than or equal to 15 inches and 2 Fish less than 12 inches (31) 3 Fish Daily Harvest Limit 2 Pole and Line Fishing Only (1) 6 Fish Daily Harvest Limit 3 Fish Daily Harvest Limit (31)
Tower Lake (St. Elmo South Lake)	City of St. Elmo	Fayette	All Fish	. 2 Pole and Line Fishing Only (1) . 6 Fish Daily Harvest Limit . 14 inch Minimum Length Limit
Tri-Township Park Pond	City of Troy	Madison	Large or Smallmouth Bass (14) All Fish Bluegill or Redear Sunfish (14) Channel Catfish Large or Smallmouth Bass	. 2 Pole and Line Fishing Only (1) . 10 Fish Daily Harvest Limit . 6 Fish Daily Harvest Limit
Turkey Bluff Ponds	State of Illinois	Randolph	Large or Smallmouth Bass (14) All Fish	. 2 Pole and Line Fishing Only (1) . 6 Fish Daily Harvest Limit
Turner Lake	Chain O'Lakes State Park	Lake	Large or Smallmouth Bass (14) All Fish	. 2 Pole and Line Fishing Only (1) . 6 Fish Daily Harvest Limit
Turtle Lake (East Lake Renwick)	Will County Forest Preserve District	Will	Large or Smallmouth Bass Large or Smallmouth Bass (14) All Fish Bluegill or Redear Sunfish (14) Channel Catfish	. 1 Fish Daily Harvest Limit . 2 Pole and Line Fishing Only (1) . 15 Fish Daily Harvest Limit
Tuscola City Lake	City of Tuscola	Douglas	All Fish	. 2 Pole and Line Fishing Only (1) . 6 Fish Daily Harvest Limit . 14 inch Minimum Length Limit
Union County Fish and Wildlife Area – All lakes and ponds	State of Illinois	Union	Channel Catfish	. 2 Pole and Line Fishing Only (1) (5) . 6 Fish Daily Harvest Limit ed from October 15 through the last
Valley Lake	Wildwood Park District	Lake	Large or Smallmouth Bass (14) All Fish	. 2 Pole and Line Fishing Only (1) . 6 Fish Daily Harvest Limit
Valmeyer Lake	City of Valmeyer	Monroe	All Fish	. 3 Fish Daily Harvest Limit
Vandalia Lake	City of Vandalia	Fayette	All Fish Channel Catfish Large or Smallmouth Bass Striped, White, or Hybrid Striped Bass Striped, White, or Hybrid Striped Bass (16)	. 14 inch Minimum Length Limit . 17 inch Minimum Length Limit
Vanhorn Woods Pond	Plainfield Park District	Will	Large or Smallmouth Bass (14) All Fish Channel Catfish Large or Smallmouth Bass Trout	. 2 Pole and Line Fishing Only (1) . 6 Fish Daily Harvest Limit . 15 inch Minimum Length Limit
Vernor Lake	City of Olney	Richland	All Fish Channel Catfish Large or Smallmouth Bass	

Statewide Sportfishing Regulations are enforced in addition to each area's Site Specific Regulations

Statewide S	portinsning Regulati	ons are enforced l	n addition to each area's Site	e specific Regulations
WATER AREA	OWNERSHIP	COUNTY	FISH SPECIES	REGULATION / CREEL LIMIT
Villa Grove East Lake	City of Villa Grove	Douglas	All Fish	. 6 Fish Daily Harvest Limit
Villa Grove West Lake	City of Villa Grove	Douglas	Large or Smallmouth Bass Large or Smallmouth Bass (14) All Fish	 . 1 Fish Daily Harvest Limit . 2 Pole and Line Fishing Only (1) . 6 Fish Daily Harvest Limit . 17 inch Minimum Length Limit . 1 Fish Daily Harvest Limit
Wabash River (between Illinois and Indiana) and Ohio River (between Illinois and Kentuckty)	State of Illinois	Multiple	Blue Catfish and Flathead Catfish . Blue Catfish and Flathead Catfish . Channel Catfish .	. 1 Fish Daily Harvest Limit for Fish greater than or equal to 28 inches . No Daily Harvest Limit for Fish greater than or equal to 13 inches and less than 28 inches
Waddams Creek	State of Illinois	Stephenson	Trout	. Spring Closed Season (11)
Walnut Point Lake	Walnut Point State Fish and Wildlife Area	Douglas	All Fish	. 20 Fish Daily Harvest Limit, of which only 5 Fish may be greater than or equal to 8 inches
Walton Park Lake	City of Litchfield	Montgomery	Large or Smallmouth Bass (14) All Fish	. 2 Pole and Line Fishing Only (1) . 6 Fish Daily Harvest Limit
Wampum Lake	Cook County Forest Preserve District	Cook	All Fish Bluegill, Redear, or Pumpkinseed Sunfish (14) Large or Smallmouth Bass White, Black, or Hybrid Crappie (15)	. 15 Fish Daily Harvest Limit . 14 inch Minimum Length Limit
Washington County Lake	Washington County Conservation Area	Washington	Channel Catfish	 Protected Ślot Length Limit with 1 Fish greater than or equal to 18 inches and 2 Fish less than 14 inches 17 inch Minimum Length Limit
Washington Park Lagoon	Chicago Park District	Cook	All Fish	
Washington Park Pond	Springfield Park District	Sangamon	All Fish	. 3 Fish Daily Harvest Limit . Fall Closed Season (10)


Statewide Sportfishing Regulations are enforced in addition to each area's Site Specific Regulations

WATER AREA	OWNERSHIP	COUNTY	FISH SPECIES	REGULATION / CREEL LIMIT
WAILNANLA Watseka City Ponds	City of Watseka	Iroquois	Large or Smallmouth Bass (14)	
(Clements Pond, Kapers Pond and Municipal Center Pond)		ioquoio	All Fish Channel Catfish Large or Smallmouth Bass White, Black, or Hybrid Crappie White, Black, or Hybrid Crappie (15)	. 2 Pole and Line Fishing Only (1) . 3 Fish Daily Harvest Limit . 15 inch Minimum Length Limit . 9 inch Minimum Length Limit
Weyerby Lake	City of Moverly	Margan		
Waverly Lake	City of Waverly	Morgan	All Fish	. 6 Fish Daily Harvest Limit
Weinberg-King Pond	Weinberg King State Park	Schuyler	All Fish	. 2 Pole and Line Fishing Only (1) . 6 Fish Daily Harvest Limit
Weldon Springs Lake	Weldon Springs State Park	DeWitt	Large or Smallmouth Bass (14) All Fish	 2 Pole and Line Fishing Only (1) 6 Fish Daily Harvest Limit 15 inch Minimum Length Limit 3 Fish Daily Harvest Limit 15 inch Minimum Length Limit with no more than 1 Fish greater than or equal to 20 inches Fall Closed Season (10)
West Frankfort New City Lake	City of West Frankfort	Franklin	Large or Smallmouth Bass (14) All Fish	. 2 Pole and Line Fishing Only (1) . 6 Fish Daily Harvest Limit
West Frankfort Old City Lake	City of West Frankfort	Franklin	Large or Smallmouth Bass (14) All Fish	. 2 Pole and Line Fishing Only (1) . 6 Fish Daily Harvest Limit
West Salem Reservoir	City of West Salem	Edwards	All Fish	. 6 Fish Daily Harvest Limit
Whalon Lake	Forest Preserve District of Will County	Will	Large or Smallmouth Bass Large or Smallmouth Bass (14) All Fish Bluegill or Redear Sunfish (14) Channel Catfish Walleye, Sauger, or Hybrid Walleye. Walleye, Sauger, or Hybrid Walleye.	 1 Fish Daily Harvest Limit 2 Pole and Line Fishing Only (1) 15 Fish Daily Harvest Limit 3 Fish Daily Harvest Limit 3 Fish Daily Harvest Limit
White Hall City Lake	City of White Hall	Greene	All Fish	. 2 Pole and Line Fishing Only (1) (5) . 6 Fish Daily Harvest Limit
Wilderness Pond	Fox Ridge State Park	Coles	Large or Smallmouth Bass Large or Smallmouth Bass (14) All Fish Bluegill or Redear Sunfish (14) Channel Catfish	. 1 Fish Daily Harvest Limit . 2 Pole and Line Fishing Only (1) . 5 Fish Daily Harvest Limit
William W. Powers Conservation Area	State of Illinois	Cook	Recreational Use Restrictions	. Waterfowl Refuge or Hunting Area (33)

Statewide Sportfishing Regulations are enforced in addition to each area's Site Specific Regulations

WATER AREA	OWNERSHIP	COUNTY	FISH SPECIES	REGULATION / CREEL LIMIT
Willow Lake	Peabody River King State Conservation Area	St. Clair		. 2 Pole and Line Fishing Only (1) . 6 Fish Daily Harvest Limit . 15 inch Minimum Length Limit . Fall Closed Season; Catch and Release Fishing is permitted (9) (10) . Spring Closed Season; Catch and Release Fishing is permitted (9) (11) . 9 inch Minimum Length Limit
Wolf Lake, William W. Powers Conservation Area	State of Illinois	Cook	All Fish Channel Catfish Large or Smallmouth Bass Recreational Use Restrictions Trout Trout	. 6 Fish Daily Harvest Limit . 14 inch Minimum Length Limit . Waterfowl Refuge or Hunting Area (33) . Fall Closed Season (10)
Woodford County Conservation Area (Fishing Ditch)	Woodford County Conservation Area	Woodford	All Fish Recreational Use Restrictions Large or Smallmouth Bass Large or Smallmouth Bass	. Waterfowl Refuge or Hunting Area (33) . 6 Fish Daily Harvest Limit
Woodlawn Pond	Frankfort Square Park District	Will	Large or Smallmouth Bass (14) All Fish	. 2 Pole and Line Fishing Only (1) . 6 Fish Daily Harvest Limit
Woods Lake	U.S. Army Corps of Engineers	Moultrie	Large or Smallmouth Bass Bluegill and Redear Sunfish	. 6 Fish Daily Harvest Limit . Catch and Release Only . Protected Slot Length Limit with only 1 Fish greater than or equal to 18 inches and 2 Fish less than 14 inches or 3 Fish less than 14 inches
Wyman Lake	City of Sullivan	Moultrie	Large or Smallmouth Bass (14) All Fish	. 2 Pole and Line Fishing Only (1) . 6 Fish Daily Harvest Limit . 15 inch Minimum Length Limit
Yellow Creek	State of Illinois	Stephenson	Trout	. Spring Closed Season (11)

Use a flat board, close the mouth, and compress the tail.



DON'T TAKE AN ALLIGATOR SNAPPING TURTLE! Alligator snapping turtles are a state endangered species and fully protected by law

The State of Illinois is reintroducing the native alligator snapping turtle to strategic watersheds in Illinois.

You can help recover this unique reptile by:

- Learning the difference between common snapping turtles and alligator snappers.
- Reporting observations of alligator snapping turtles. *PLEASE SEND PHOTOS*
- Protecting river corridors and associated wetland habitat.
- Reporting any illegal capture, harvest or possession of alligator snapping turtles.

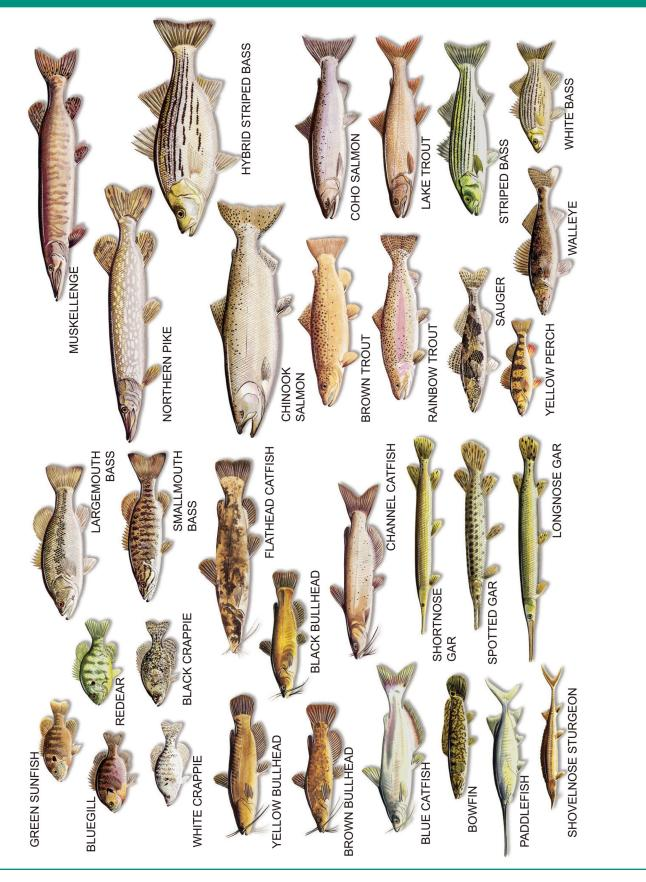


Alligator: 3 rows of prominent, pyramid- shaped projections on shell; large head; pronounced beak; worm-like lure on tongue. May NOT be taken in Illinois.



Common: Smooth shell with moderate projections; long neck and tail with sawtooth projections. These turtles may legally be taken with an Illinois fishing license. The daily harvest limit is 2 turtles and possession limit is 4.

COMMON ILLINOIS SPORT FISH



PLACES TO FISH

BODY OF WATER	Acres	Boat Fishing	Boat Rental	Ramps	Water Skiing Motors*	Swimming	Camp/Picnic	Special Regs.	LM Bass	SM Bass	Bluegill	Crappie	Sunfish	Cattisn Ruilhead	Carp	Yellow Perch	White Bass	Striped Bass	Northern Pike	Walleye/Sauger Yellow Bass	Hybrid Striper	Trout	Muskellunge	Salmon
Anderson Lake, Fulton Co.	1,364	Х		Х	Х		Х		Х		Х		X				Х					~		
Apple River	95	V	Х	V	NW	,	X X	V	V	Х	X	V	V							Х		X	V	
Argyle Lake, McDonough Co. Ashland New City Reservoir, Morgan Co.	95 10	X	^	X X	INV	/	P	X	X X	-	X X	^		X X X	•					^	_	Х	^	
Baldwin Lake, Randolph Co.	2,018	X	-	x	50	-	P	X	X	Х	Ŷ	Х		^ X X	X					ХХ	X		_	
Banner Marsh, Peoria Co.	1,200	X	-	X	25		P	X	X	~	X		X		X					X	~		Х	
Baumann Lake, Winnebago Co.	26	~		~	20	-	P	X	X		X	X		X						~			~	
Beall Woods Lake, Wabash Co.	14	Х	-	Х	0		X				X	_	XX									Х		-
Beaver Dam, Macoupin Co.	57	Х	Х	Х	E		Х	Х	Х		Х			X X								Х		-
Beck Lake, Cook Co.	38	Х		Х	E		Х		Х		Х	Х	XX	×х	X	Х			Х	Х				_
Braidwood Lake, Will Co.	2,308	Х		Х	Х				Х		Х			X	Х						Х			
Busse Lake, Cook Co.	590	Х		Х	E		Х		Х		Х	_		XX					Х	Х			Х	
Carlyle Lake, Clinton, Fayette & Bond Cos.	24,580	Х	Х	Х			X	Х	X		X	Х		X X			X			XX				
Canton Lake, Fulton Co.	250	X		X	85		Х	Х	X	_	X	X		XX			Х	V		Х			Х	_
Cedar Lake, Jackson Co.	1,750	X	_	Х		Х	V	Х		_	X	_		_	X	_		Х				V	_	
Citizen's Lake, Warren Co. Clinton Lake, DeWitt Co.	27 5,000	X X	Х	X	E X X	Х	X X	X	X X	v	X X	X X		X X X	X		V	Х		Х	Х	Х	_	
Coffeen Lake, Montgomery Co.	1,100	X	^	x	25		Ŷ	X	x	Х	$\hat{\mathbf{x}}$		X	X X X X			~	X		^	^		_	
Crab Orchard Lake, Williamson Co.	6,965	X	X	X				X	X		X			X X		Х	X	~		Х		_		
Crab Orchard Visitor Pond.		~	~	~		~	~					~		_		~	~			~	_			-
Williamson Co. (walk-in only, no boats)	40							Х	Х		Х		X	X X	•									
Dawson Lake, McLean Co.	150	Х	Х	Х	NW	ΙX	Х	Х	Х		Х	Х	X	XX	X	Х				Х				
Deep Quarry Lake, DuPage Co.	40	Х			E				Х		Х			XX						Х		Х		
Defiance Lake, McHenry Co.	47	Х	Х		E		Ρ	Х	Х		Х				X	Х			Х					
Des Plaines River								Х				Х		XX					Х	X				
Devil's Kitchen Lake, Williamson Co.	810	X	_	X	10			Х			X		X	X		Х				X		Х		
Dolan Lake, Hamilton Co.	71	Х		Х	10	_	Х	Х	Х	V	Х	Х		X	V				V					
DuPage River Dutchman Lake, Johnson Co.	118	Х		Х	10	-		Х	Х	Х	Х	Х	_	K K	X				Х				_	
East Fork Lake, Richland Co.	935	X	-	Ŷ		-	Х	X		-	$\hat{\mathbf{x}}$			^ X X						Х	_			
Emiquon Preserve, Fulton Co.	4,000	X	-	x	E E	-	^	X			Ŷ	Â		$\frac{1}{x}$			Х			^			_	
Evergreen Lake, McLean Co.	925	X	Х		10	Х	Х	X	X	Х	X	X	_	\overline{X}	_		X			ХХ			Х	-
Ferne Clyffe Lake, Johnson Co.	16	~	~	~	0	~	X	X	X	~	X	_	XX	_			~					Х	~	
Fox Chain O'Lakes, Lake/McHenry	7,110	Х	Х	Х	-	Х	X	X	X	Х	X	X		X X	X	Х	Х		Х	ХХ		7.	Х	-
Forbes Lake, Marion Co.	525	Х	_	Х			Х	Х	Х		Х	Х	X	X X	_					Х	Х			-
Four Lakes, Winnebago Co.	19						Ρ	Х	Х		Х	Х	X	X X	X				Х					
Fox River		Х			ХХ			Х	Х	Х	Х	Х	X	XX	X		Х		Х	ХХ			Х	
Frank Holten Lakes, St.Clair Co.	180	Х	Х	Х	10		Ρ	Х	Х		Х	Х	X	XX	X					Х	Х			
Gladstone Lake, Henderson Co.	27	Х		Х	E		Х	Х			Х			XX									Х	
Glenn Shoals Lake, Montgomery Co.	1,200		Х	Х	X		P	Х	Х		Х	Х	_	XX						X				
Governor Bond Lake, Bond Co.	775	Х	_	Х) P	Х	Х		X	Х	X		XX							Х			
Heidecke Lake, Grundy Co.	1,955	X		X	X		P	X	X	Х	X			XX			X		V		Х		Х	
Hennepin Canal, Bureau Co. Hennepin-Hopper Lake	- 1,500	X X		X X	A 0	-	Х	X X	X X	_	X X	X X		X X X X	_		Х			X X X			Х	
Herrick Lake, DuPage Co.	1,300	~	Х	~	0	-		^	X	-	$\hat{\mathbf{x}}$	_		$\frac{1}{x}$		_			^	~	_		^	
Homer Lake, Champaign Co.	80	Х		Х	E	Х	Р	Х			X	X		\overline{X}		_				Х	_			-
Horseshoe Lake, Madison Co.	2,430	X	-	X	50		X	X	X		X			X X						X			_	-
&M Canal, Will/Grundy/LaSalle Co	-	X	-		E	-	X	X			X		X							~		Х		
Jim Edgar/Panther Creek State		Х		Х		,	Р		Х					_									_	
-& W Area, Gridley Lake, Cass Co.	25	^		^	NN	<i>'</i>	Р	Х	^		Х		X	^										
Prairie Lake, Cass Co.	210		Х	Х	NN	1	_	_	_	Х		Х	X	_									Х	
Drake Lake, Cass Co.	35	Х		Х	E			Х			Х		XX											
Johnson Sauk Lake, Henry Co.	58	Х	Х		0	_	Х	Х			X				X				Х					
Glen O Jones Lake, Saline Co.	105	X	-	X	10		Х		Х	V	Х	Х		<u>×</u>	V					V V				
Kankakee River Kaskaskia River		X	-	X	X		V	Х	V	X	V	V		X	X		v			XX				
Kaskaskia River Kickapoo Lakes, Vermilion Co.	184	X	Х	X	X E	-	X	V		X			XXX		X		Х			Х	Х	У		
Kickapoo Lakes, Vermilion Co. Kinkaid City Reservoir, Christian Co.	31	X	^	X	E	-	X P	XX		Х	X			X / X		~						Х		_
Kinkaid Lake, Jackson Co.	2,750	X	X		XX	X		X			x				X					Х			Х	
Kishwaukee River	2,100	X	^	x	× ×		X	^	~	Х		~		$\frac{1}{x}$	X					X			<u> </u>	-
_ake Bloomington, McLean Co.	635	X	-		X 40		A	Х	Х	X		Х	XX	_	X		Х			X	Х			-
_ake Carlton, Whiteside Co.	77		Х		10		Х	X		- 1	X	X	XX	_	~		~~			X			Х	
_ake Chaminwood, Will Co.	48	X			E	-		X			X			_	X									_
_ake Charleston, Upper Side Channel, Cole		Х		Х	NV	1	P	Х			Х			X X						ХХ	Х			
_ake Chatauqua, Mason Co.	1,200	Х		Х	NN	1		Х	Х		Х	Х	X	X	Х									
_ake Decatur, Macon Co.	3,093	Х		Х	ХХ			Х	Х		Х		X	×х			Х			ХХ	Х			_
_ake Eureka, Woodford Co.	30	Х		Х	E			Х	Х				X		Х				Х					_
_ake George, Rock Island Co.	167		Х		0		Х				Х			XX						Х			Х	
_ake Le-Aqua-Na, Stephenson Co.	43		Х					Х			Х				X				Х					
ake Mattoon, Shelby/Cumberland	1,050	Х			XX		Х	Х	Х		Х	Х	XX							ХХ	Х			
ake Michigan, Cook/Lake Cos.	976,640	Х	Х	Х	ХХ	Х	Х	Х		Х	Х			K	Х	Х			Х			Х		Х
_ake Milliken, Will Co.	26					_	P	Х			X		_	X X	X							Х	X	
_ake Mingo, Vermillion Co.	170	X	v	X	10			Х			X				X					Х			Х	
_ake of Eqypt, Johnson Co.	2,400				XX	Х	X	X		-	X			XX									V	
_ake of the Woods, Champaign Co.	25		Х		V	-		X		_	X			XX						V	V		Х	
_ake Pittsfield, Pike Co.	220 11,100	X	v	X	X X	V		X		v	X			X	X		v	V		X X X	Х		Х	
_ake Shelbyville, Shelby/Moultrie				X	x X		X	×	X	Х	x	*	X	XX	X		X	Х		X V			X	

PLACES TO FISH

Lake Vermillion, Vermillion Co. Lake Victoria, Winnebago Co. LaSalle Lake, LaSalle Co. Levings Lake, Winnebago Co. Lincoln Trail Lake, Clark Co. Little Grassy Lake, Clark Co. Little Grassy Lake, Williamson Co. Lou Yaeger Lake, Montgomery Co. Mallard Lake, DuPage Co. Maple Lake, Cook Co. Maple Lake, DuPage Co. Marshall County Lake, Marshall Co.	ssy 133 77 1286 6666 16.5 2,050 25.5 146 1,000 1268 89 55 32 2,557 74.2 576 245 142 7 452 811 43 20 (66)	X X X X X X X X X X X X X X X X X X X	Х	X X X X X X X X X X X X X X X X X X X	X X X	E X X X 0 10	X X X X X	Х	X X X X X X X X X X	X X X X X X X X X X X X X X X X X X X	X X X	X X X X X X X X X X X X X X X X	X X X X X X X X X X X X X X X	X X X X X X X X X X X X X X X X X X X	X A X A X A X A X A X A X A X A X A		K K			X Northern Pike	× × × Walleye/Sauger	X Yellow I			X Wuskellunge	X Warmouth	
Lake Sule (seasonal) Ogle Co. Lake Taylorville, Christian Co. Lake Vermillion, Vermillion Co. Lake Victoria, Winnebago Co. LaSalle Lake, LaSalle Co. Levings Lake, Winnebago Co. Lincoln Trail Lake, Clark Co. Little Grassy Lake, Williamson Co. Lou Yaeger Lake, Clark Co. Mallard Lake, DuPage Co. Maple Lake, Cook Co. Maple Lake, DuPage Co. Marshall County Lake, Marshall Co. Mazonia Lakes, Grundy/Kankakee Cos. McCullom Lake, McHenry Co. McMaster Lake, Knox Co. Mechanicsburg Park Pond, Sangamon Co. Mermet Lake, Clark Co. Monee Reservoir, Will Co.	77 1286 666 16.5 2,050 25.5 146 1,000 1268 89 55 32 2,557 74.2 576 245 245 245 142 7 452 811 43 20	X X X X X X X X X X X X X X X X X X X	X X X X	X X X X X X X X X X X X X X X	X	X X 0 10 10 10 X E X E	X X X X	P P P X P X X X X X X	X X X X X X X X X	X X X X X X X X X X X X X X X X X	X	X X X X X X X X X X X X X X	X X X X X X X X X X X X X	X X X X X X X X X X X X X X X X X	X X X X X X X X X X X X X X X X X X X			X		X	X		X		X	X	
Lake Taylorville, Christian Co. Lake Vermillion, Vermillion Co. Lake Victoria, Winnebago Co. LaSalle Lake, LaSalle Co. Levings Lake, Winnebago Co. Lincoln Trail Lake, Clark Co. Little Grassy Lake, Williamson Co. Lou Yaeger Lake, Montgomery Co. Mallard Lake, DuPage Co. Maple Lake, DuPage Co. Maple Lake, DuPage Co. Maple Lake, DuPage Co. Marshall County Lake, Marshall Co. Mazonia Lakes, Grundy/Kankakee Cos. McCullom Lake, McHenry Co. McMaster Lake, Knox Co. Mechanicsburg Park Pond, Sangamon Co. Mermet Lake, Clark Co. Monee Reservoir, Will Co.	1286 666 16.5 2,050 25.5 146 1,000 1268 89 55 32 2,557 74.2 576 245 142 7 452 811 43 20	X X X X X X X X X X X X X X X X X X X	X X X	X X X X X X X X X X X X X X	X	X 0 10 10 X E X E	X X X X	P P X P X X X X X X	X X X X X X X X	X X X X X X X X X X X X X	X	X X X X X X X X X X X X X	X X X X X X X X X X	X X X X X X X X X X X X X X X X X X X	X A X A X A X A X A X A X A X A			X		X	X		X				
Lake Vermillion, Vermillion Co. Lake Victoria, Winnebago Co. LaSalle Lake, LaSalle Co. Levings Lake, Winnebago Co. Lincoln Trail Lake, Clark Co. Little Grassy Lake, Williamson Co. Lou Yaeger Lake, Montgomery Co. Mallard Lake, DuPage Co. Maple Lake, DuPage Co. Marshall County Lake, Marshall Co. Mazonia Lakes, Grundy/Kankakee Cos. McCullom Lake, McHenry Co. McMaster Lake, Knox Co. Mechanicsburg Park Pond, Sangamon Co. Mermet Lake, Clark Co. Monee Reservoir, Will Co.	666 16.5 2,050 25.5 146 1,000 1268 89 55 32 2,557 74.2 576 245 142 7 452 811 43 20	X X X X X X X X X X X X X X X X X X X	X	X X X X X X X X X X X X X	X	X 0 10 10 X E X E	X X X	P P X Y X X X X	X X X X X X X	X X X X X X X X X X X	X	X X X X X X X X X X	X X X X X X X X X	X X X X X X X X X X X X X X X X X X X	XX X X X X X X X X X X		K X X K X K X K X	X		X			X		X	X	
Lake Victoria, Winnebago Co. LaSalle Lake, LaSalle Co. Levings Lake, Winnebago Co. Lincoln Trail Lake, Clark Co. Little Grassy Lake, Williamson Co. Cou Yaeger Lake, Montgomery Co. Mallard Lake, DuPage Co. Maple Lake, DuPage Co. Marshall County Lake, Marshall Co. Marshall County Lake, Marshall Co. Mazonia Lakes, Grundy/Kankakee Cos. McCullom Lake, McHenry Co. McMaster Lake, Knox Co. Mechanicsburg Park Pond, Sangamon Co. Mermet Lake, Clark Co. Mill Creek Lake, Clark Co. Monee Reservoir, Will Co.	16.5 2,050 25.5 146 1,000 1268 89 55 32 2,657 74.2 576 245 142 7 452 811 43 20	X X X X X X X X X X X X X X X X X X X	X	X X X X X X X X X X X	X	0 10 X E X E	X X X	P X X X X X	X X X X X	X X X X X X X X X		X X X X X X X X	X X X X X X X X	X X X X X X X	X . X . X . X . X .	X X X X X X X X X X		X		X	X		X		X	X	
Levings Lake, Winnebago Co. Lincoln Trail Lake, Clark Co. Little Grassy Lake, Williamson Co. Lou Yaeger Lake, Montgomery Co. Mallard Lake, DuPage Co. Maple Lake, Cook Co. Marshall County Lake, Marshall Co. Mattino State Fish & Wildlife Area, Bureau Co. Mazonia Lakes, Grundy/Kankakee Cos. McCullom Lake, McHenry Co. McMaster Lake, Knox Co. Mechanicsburg Park Pond, Sangamon Co. Mermet Lake, Clark Co. Monee Reservoir, Will Co.	25.5 146 1,000 1268 89 55 32 2,557 74.2 576 245 142 7 452 811 43 20	X X X X X X X X X X X X X X X X	X	X X X X X X X X X	X	0 10 X E X E	X X X	P X X X X X	X X X X	X X X X X X		X X X X X X	X X X X X	X X X X X X X	X . X . X . X . X .	X X X X X X X	K K K				X		X		X	X	
Lincoln Trail Lake, Clark Co. Little Grassy Lake, Williamson Co. Lou Yaeger Lake, Montgomery Co. Mallard Lake, DuPage Co. Maple Lake, Cook Co. Maple Lake, DuPage Co. Marshall County Lake, Marshall Co. Matorino State Fish & Wildlife Area, Bureau Co. Mazonia Lakes, Grundy/Kankakee Cos. McCullom Lake, McHenry Co. McMaster Lake, Knox Co. Mechanicsburg Park Pond, Sangamon Co. Mermet Lake, Massac Co. Mill Creek Lake, Clark Co. Monee Reservoir, Will Co.	146 1,000 1268 89 55 32 2,557 74.2 576 245 142 7 452 811 43 20	X X X X X X X X X X X X X X X	X	X X X X X X X	X	10 10 X E X E	XXX	X X X X X	X X X	X X X X X	_	X X X X X	X X X X	X X X X X	X . X . X . X .	X X X X X	K K	X			X	X			X		
Little Grassy Lake, Williamson Co. Lou Yaeger Lake, Montgomery Co. Mallard Lake, DuPage Co. Maple Lake, Cook Co. Marshall County Lake, Marshall Co. Marshall County Lake, Marshall Co. Mazonia Lakes, Grundy/Kankakee Cos. McCullom Lake, McHenry Co. McMaster Lake, Knox Co. Mechanicsburg Park Pond, Sangamon Co. Mermet Lake, Massac Co. Mill Creek Lake, Clark Co. Monee Reservoir, Will Co.	1,000 1268 89 55 32 2,557 74.2 576 245 142 7 452 811 43 20	X X X X X X X X X X X X X	X	X X X X X X X	X	10 X E X E	XX	X X X X	X X	X X X X	_	X X X X	X X X	X X X	X . X . X .	X X X	X	X		Х	X	Х			X	X	
Lou Yaeger Lake, Montgomery Co. Mallard Lake, DuPage Co. Maple Lake, Cook Co. Marshall County Lake, Marshall Co. Marshall County Lake, Marshall Co. Matino State Fish & Wildlife Area, Bureau Co. Mazonia Lakes, Grundy/Kankakee Cos. McCullom Lake, McHenry Co. McMaster Lake, Knox Co. Mechanicsburg Park Pond, Sangamon Co. Mermet Lake, Massac Co. Mill Creek Lake, Clark Co. Monee Reservoir, Will Co.	1268 89 55 32 2,557 74.2 576 245 142 7 452 811 43 20	X X X X X X X X X X X	Х	X X X X X X	X	X E X E	X	X X X	Х	X X X	_	X X X	X X	X X	X I X I	X X X	X	Х		X	Х	X			X		-
Mallard Lake, DuPage Co. Maple Lake, Cook Co. Maple Lake, DuPage Co. Marshall County Lake, Marshall Co. Marshall County Lake, Marshall Co. Mautino State Fish & Wildlife Area, Bureau Co. Mazonia Lakes, Grundy/Kankakee Cos. McCullom Lake, McHenry Co. McMaster Lake, Knox Co. Mermet Lake, Massac Co. Mill Creek Lake, Clark Co. Monee Reservoir, Will Co.	89 55 32 2,557 74.2 576 245 142 7 452 811 43 20	X X X X X X X X X		X X X X X		E X E		X X		X X	_	X X	Х	X	X	X		X		Х	Х				Х	_	-
Maple Lake, Cook Co. Maple Lake, DuPage Co. Marshall County Lake, Marshall Co. 2 Mautino State Fish & Wildlife Area, Bureau Co. Mazonia Lakes, Grundy/Kankakee Cos. McCullom Lake, McHenry Co. McMaster Lake, Knox Co. Mermet Lake, Massac Co. Mill Creek Lake, Clark Co. Monee Reservoir, Will Co.	55 32 2,557 74.2 576 245 142 7 452 811 43 20	X X X X X X X		X X X		X E		Х	Х	Х	_	Х					X			Х	Х	_		_	X		
Maple Lake, DuPage Co. Marshall County Lake, Marshall Co. Mautino State Fish & Wildlife Area, Bureau Co. Mazonia Lakes, Grundy/Kankakee Cos. McCullom Lake, McHenry Co. McMaster Lake, McHenry Co. Mechanicsburg Park Pond, Sangamon Co. Mermet Lake, Massac Co. Mill Creek Lake, Clark Co. Monee Reservoir, Will Co.	32 2,557 74.2 576 245 142 7 452 811 43 20	X X X X X X		X X X		X E		Х	^		_		~	Λ.	~					V		_					-
Marshall County Lake, Marshall Co. Mautino State Fish & Wildlife Area, Bureau Co. Mazonia Lakes, Grundy/Kankakee Cos. McCullom Lake, McHenry Co. McMaster Lake, Knox Co. Mechanicsburg Park Pond, Sangamon Co. Mermet Lake, Massac Co. Mill Creek Lake, Clark Co. Monee Reservoir, Will Co.	2,557 74.2 576 245 142 7 452 811 43 20	X X X X X	X	X X X		Е						V	_			^	-	_		Х		_		_	_	-	_
Mautino State Fish & Wildlife Area,Bureau Co. Mazonia Lakes, Grundy/Kankakee Cos. McCullom Lake, McHenry Co. McMaster Lake, Knox Co. Mechanicsburg Park Pond, Sangamon Co. Mermet Lake, Massac Co. Mill Creek Lake, Clark Co. Monee Reservoir, Will Co.	74.2 576 245 142 7 452 811 43 20	X X X X X	^ 	X X X		Е				X	_	X X	X X		X X	x)		Х			Х	_		-		_	-
Mazonia Lakes, Grundy/Kankakee Cos. McCullom Lake, McHenry Co. McMaster Lake, Knox Co. Mechanicsburg Park Pond, Sangamon Co. Mermet Lake, Massac Co. Mill Creek Lake, Clark Co. Monee Reservoir, Will Co.	576 245 142 7 452 811 43 20	X X X X		X X				Ρ	Х	$\hat{\mathbf{x}}$					<u>^</u> X	^ /	^	^		-	~	-	_	-	_	_	-
McCullom Lake, McHenry Co. McMaster Lake, Knox Co. Mechanicsburg Park Pond, Sangamon Co. Mermet Lake, Massac Co. Mill Creek Lake, Clark Co. Monee Reservoir, Will Co.	245 142 7 452 811 43 20	X X X		Х				P	X	X	_					x)	x	-		-		-	_	-	_		-
McMaster Lake, Knox Co. Mechanicsburg Park Pond, Sangamon Co. Mermet Lake, Massac Co. Mill Creek Lake, Clark Co. Monee Reservoir, Will Co.	142 7 452 811 43 20	X				10	_		X	X	-	X	~	_	X	~ /	``			Х		-		-		-	-
Mechanicsburg Park Pond, Sangamon Co. Mermet Lake, Massac Co. Mill Creek Lake, Clark Co. Monee Reservoir, Will Co.	7 452 811 43 20	Х				10		·	X	X	Х	X	Х			X				7.	Х	_	_	_	Х		
Mermet Lake, Massac Co. Mill Creek Lake, Clark Co. Monee Reservoir, Will Co.	452 811 43 20						_	_	Х	X		X			X	-						_	_	-			
Monee Reservoir, Will Co.	43 20	Х		Х	1	NW		Ρ	Х	Х		Х	Х	X	X	X	X									-	
	20		Х	Х	Х	Х		Х	Х	Х					X	X	X								Х		
Mt. Pulaski Park District Pond Logan Co			Х			Е		Ρ	Х	Х		Х	Х	X	X												
									Х	Х		Х			Х												
Lake Murphysboro, Jackson Co.	144	Х		Х		10	_			Х	_	Х			_	X	_										
	1,750	Х		Х		25		Ρ	Х	Х	_	Х	Х	X			X	Х									
North Branch Chicago River - Cook Co.	45	X	_				V	X	X	X	_	X	V	V ·	_		X	_		X		Х		_	_	_	
Olson Lake, Winnebago Co.	45	Х			X			Х		Х	_	X				X				Х		_		_			
Otter Lake, Macoupin Co.	765	Х	_			115		X		X	_						X	X	Х		X	V	X	_	Х		_
Paris Twin Lakes, Edgar Co. Peabody River King Pit #3	220	Х	_	Х	-	Х	_	Ρ	Х	Х	_	Х	_		X	X X	X			_		Х	_	-	_	_	-
Lakes and Ponds. St.Clair Co.	526	Х		Х		10		Ρ	Х	Х		Х	Х	X	X	X	×	Х	Х		Х			Х	Х	Х	
Pecatonica River		Х	-	Х	-	Х	-	Х			Х	Х	-		X	>	X			Х	Х	-		-	Х	-	-
Pierce Lake, Winnebago Co.	162	X	Х	Х		NW	_	X	Х	Х		X	Х		_	XX	_				X	_	_		X		
	1,426	Х		Х		Х			Х	Х		Х					X	Х				Х				_	
Pyramid State Park Lakes, Perry Co.	1,500	Х		Х	1	NW		Х	Х	Х		Х	Х	X	X	X	X	Х	Х		Х		Х		Х	Х	
Ramsey Lake, Fayette Co.	47	Х	Х	Х		0		Х	Х	Х		Х	Х	X	X	X											
Randolph County Lake, Randolph Co.	65	Х	Х	Х		10		Х		Х		Х			_	X	_				Х						
Red Hills Lake, Lawrence Co.	40	Х		Х		E		Х		Х	_	Х			_	_	X							_			
	18,900	Х	Х	Х	Х	Х	Х	Х	Х	Х	_	X			_	_	X	Х				Х	Х	_		Х	_
Rice Lake, DuPage Co.	36	V	V	V	_	V	-	V		X	_			_			X					V		_			-
	1,383		X	X		X		X		Х	V	X	Х		_		_	(X		v	V	Х		_	Х	_	-
Rock River Rock Run (Route 6 Quarries), Will Co.	82	X X	Х	X	X	NW		X P	Х	Х	Х	X X	Х		X X	x 2	<u>×</u>			X	Х	_		-	X	_	-
Saganashkee Slough, Cook Co.	325	Ŷ	-	Ŷ	-	Ē		X	^	$\hat{\mathbf{x}}$	-	Â					^ K	-		Х		х	_	-	_	_	-
Sahara Woods FWA, Saline Co.	275	X	-	X	-	L	-	~	Х		-				X	~ /	~			~		~	_	-	_		-
Sam Dale Lake, Wayne Co.	194		Х			10	X	Х		X	-					X X	X			-		-		-		-	-
Sam Parr Lake, Jasper Co.	180	X		X		10		X		X	_	X				X				-		_	_	_	_	_	
Sand Lake, Lake Co.	18		-				_	X		X	_	X			X					-		_	_	-	_	_	
Sangamon River		Х	-	Х		Х		X		Х			Х	X	X	X	X	Х			Х	_	Х	_			
Sanganois Lakes, Cass Co.	1,550	Х		Х		10		Ρ		Х	_	Х	Х	X			X	Х				Х					
Sangchris Lake, Christion Co.	2,165	Х		Х		25		Х	Х	Х		Х	Х	X	X	X	X		Х								
Schuy-Rush Lake, Schuyler Co.	220	Х		Х		Х			Х			Х				X									Х		
Shabbona Lake, DeKalb Co.	319		Х			10			Х		_		Х					<			Х		Х	_	Х		
Siloam Springs Lake, Adams Co.	58		Х			0		Х	Х						Х		X							Х			
Silver Lake, DuPage Co.	62		Х			E	_			Х		Х				XX		(Х	Х	_		Х		_	
Silver Springs Lakes, Kendall Co.	21		Х			0							Х		_		X							Х		_	_
Skokie Lagoons, Cook Co.	190	Х		Х	_	E	-	Х	Х			Х			X		_	_		Х	Х	_		_	_	_	-
Spring Creek Reservoir, DuPage Co.	49	V	V	V	_		-	V	V	X			X			XX					X	V	V	_	V		_
Spring Lake, McDonough Co.	277		X		-	25			X		_		X					_			X	X	X		X	_	-
Spring Lake (North), Tazewell Co.	578	X	X X			25			X				X							v		X		-	Х	_	-
Spring Lake (South), Tazewell Co. Tampier Lake, Cook Co.	610 160		X			25 E			X X				XX					X		X	Х	X X		_		_	-
	200	x	^	X		E 10	_	~	X				X			~ /	· /	<u> </u>		^	~	^		_			-
Turner Lake, Lake Co.	35	X	-	~		0		X	X			Â	~		^ X	2	X		Х	-		-					-
Walnut Point Lake, Douglas Co.	59		Х	X		E			X				Х						~	-		-					
Wampum Lake, Cook Co.	35	~	~	~		-			X				X				•			Х		-					-
Washington County Lake, Washington Co.	247	Х	Х	Х		10			X							x >	X			~		Х				X	
Weldon Springs Lake, Dewitt Co.	29		X			E			X				X			X)				-	Х						-
Whalon Lake, Will Co.	81	X		X		E					Х					X X				-	X						
Wolf Lake, Cook Co.	391		Х		1	NW		P	X				X			X		(Х	X						
Waadfard County Concorrection	2,790		Х		_	X	_				v	_	X		_	x)		X		<u> </u>							

SPECIAL REGULATIONS: Those lakes marked with an (X) in the Special Regulations column above have regulations which differ from the statewide regulations. Please check the Site Specific Regulations section of this publication or as posted at each lake where applicable. All regulations and activities are subject to change. *10 = 10 h, p. limit; X = no h,p. limit; 0 = no outboard motors allowed: E = electric trolling motors only, A = 10 h, p. limit except from Lock 24 west to Rt. 82 bridge. B = Electric motors only except for Monster, Eagle, & Ponderosa Lakes where outboards are allowed. NW = motors of any size allowed operating at no wake speed. P = Picnic Area Only

TOURNAMENT FISHING PERMIT

- a) A Fishing Tournament Permit issued by the Department of Natural Resources is required for any fishing tournament event. This includes Hook and Line Fishing Tournaments and Bowfishing Tournaments, that are held in any of the waters listed in Section 810.45, Section 810.15(d); and in any public owned or Department managed lake, river, or stream in Illinois.
- b) The Fishing Tournament Permit received by the applicant will also serve as the IDNR Site Activity Permit for tournaments held at IDNR sites.Copies of the IDNR Fishing Tournament Permit must be in the possession of the tournament director or organizer at all times. Within 30 days after the tournament event, a summary report containing catch data that may include the sizes (length and/or weight), numbers of each fish caught, the length of the tournament (fishing hours), number of participants, number of boats, the number of participants that brought in their limit and the number of fish killed during the handling must be provided to the IDNR-Division of Fisheries. Subsequent Fishing Tournament Permits for the following year(s) may not be issued until the summary reports have been submitted for the current or previous years. Requests for a Fishing Tournament Permit shall be made at the IFishIllinois website. Fishing Tournament Permit applications may be submitted beginning November 1 of each year for the following year. Applications cannot be accepted more than one year in advance pursuant to 17 III. Adm. Code 115. If the tournament is not on a state site (as listed on the online form) the applicant must receive permission from the water owner prior to holding the event.
- c) In addition to the Fishing Tournament Permit, activities held at Department sites requires either: (1) proof of liability insurance of \$1,000,000; or (2) the Tournament Organizer or Director will require each individual who participates in the event to sign a liability waiver, obtained from the site office, prior to the event or: The box requesting this information must be checked on the online tournament application form.
- d) Definitions:

"Fishing Tournament" – An organized competitive fishing event, other than a fishing derby, where two or more individuals fish during a specified time period. To be considered a fishing tournament, an event must include the following factors: sponsored or promoted by an individual or organization, involves the award of trophies, cash, prizes or other recognition for participation in the tournament, and will be conducted on a particular body of water or multiple waters.

"Fishing Derby" – An organized event conducted for children under the age of 16 or who are attending high school, senior citizens (65 years old and older), sport fishermen with disabilities, or school-sanctioned groups when the principal purpose is education or enjoyment, rather than competition among sport fishermen. Tournament Permits are not required for a Fishing Derby.

- e) The Statewide Daily Harvest Limit per person of no more than 6 largemouth, smallmouth, or spotted bass (black bass) may be in possession while participating in a Hook and Line Fishing Tournament.
- f) Site-specific harvest, possession, or creel limits listed in Section 810.45 cannot be exempted or exceed the statewide harvest, possession, or creel limits for any fish species.
- g) Rules for issuance of Special Length Limit Regulation Exemption Permits are as follows:
 - 1) For Muskie Tournaments- An IDNR Fishing Tournament Permit for catch, hold for weigh-in and release tournaments for all waters is permitted with no Special Length Limit Regulation Exemption Permits required. Fish must be released unharmed immediately after quick weigh-in.
 - Lake Michigan- Regulation exemptions may be granted for bass fishing tournaments on Lake Michigan. The regulations for all bass tournaments will be: 14" minimum length limit, 3 fish per person daily catch limit.
 - 3) The Mississippi, Ohio and Wabash rivers are not eligible for permits that exempt participants from daily harvest and size limits due to regulatory agreements with neighboring states.
 - 4) Illinois High School (IHSA) sanctioned or other youth-only catch and release tournaments will be issued Special Length Limit Regulation Exemption Permits. That regulation will be a 12["] minimum length limit, 5 fish per boat. Youth is defined as 18 years old and younger.
- h) Requests for a Fishing Tournament Permit shall be made on applications provided by the Department of Natural Resources, Division of Fisheries and available online on the IDNR and IFISHILLINOIS websites. Applications must be received not less than 30 days prior to the first tournament date and must be completely filled out or they may be rejected.
- i) Issuance or denial of a permit shall be based upon the following criteria:
 - 1) The capability of the fishery resource to absorb the tournament with minimal impact to its well-being.
 - 2) The location of the tournament, special management zones on rivers and streams and waters with restrictive creel and length limits, identified in Section 810.45, are not eligible for permits except as noted in Section 810.90(a).
 - 3) The evaluation of the adverse impacts resulting from the additional fishing pressure generated by the tournament on the fish population and the targeted fish species. Consumptive Hook and Line Fishing Tournaments are not eligible for Special Length Limit Regulation Exemption Permits. The evaluation must demonstrate minimal and short-term impacts in order for the Department of Natural Resources to issue the permit. Specific items to be considered include:
 - A) biological status of the fish population, including the species sought; and
 - B) timing of the tournament with regard to date, hours and water conditions; and
 - C) length of fishing hours for the tournament; and
 - D) need for emergency protective procedures to protect the sport fisheries resources of the State and the general health, safety and welfare of the general public as provided for in 810.80 and
 - E) number of boats and sport fishermen participating in the tournament; and
 - F) safety of sport fishermen and potential boater-user conflicts.
 - 4) Demonstrates adequate provisions for holding, handling, and releasing caught fish. Specific criteria are:
 - A) Tournament officials must be able to certify that all boats will be required to possess a livewell (except muskie fishing tournaments) fitted with a functioning aerator and water pump.
 - B) If a common release boat or vehicle is utilized, the sport fishermen transporting the fish to be released are exempt from the Daily Harvest Limit. When using a common release boat, permits granting exemptions from Daily Harvest Limits may be obtained by contacting the IDNR-Division of Fisheries 217-782-6424. A common release boat and holding tank used to transport fish for release shall be adequate to carry a tank constructed of a suitable material (aluminum or fiberglass) with smooth interior walls with no obstructions to trap or injure fish. The tank must be able to hold at least one gallon of water per pound of fish, provide adequate aeration, and maintain constant desirable temperature to sustain their well-being. The tank must have operating hatches to prevent fish from jumping out of the tank and allow quick opening and closing for introduction and removal of fish. Individual boats and sport fishermen returning their catches of fish back to a release site must adhere to daily creel limits. Tournament officials must be able to certify that a common release boat is being utilized for this tournament.
 - C) For catch, hold for weigh-in, and release muskie tournaments, all boats must have a fish cradle (made from netting) to temporarily hold the muskie in the water while an official determines the length or weight of the fish prior to release. Muskies may not be transported to a weigh-in site.

TOURNAMENT FISHING PERMIT

- 5) Appeals to denied permits must be made in writing to the IDNR Division of Fisheries within 10 days of receipt of the denial. Any supplemental information requested must be included in the appeal.
- j) Bowfishing tournaments may be held in any of the public waters open to bowfishing listed in Section 810.45 or public waters listed in 810.15. Bowfishing tournaments are subject to the following additional rules:

No Special Length Limit and/or Harvest Limit Regulation exemptions are allowed to site specific regulations (not to exceed the statewide statutory limits) on: waters listed in Sections 810.45 or public water listed in Section 810.15 with restrictive limits; and the Mississippi, Ohio and Wabash Rivers due to regulator agreements with neighboring states.

All carp species legal to take with bowfishing methods listed in Sections 810.45 have an unlimited take.

No possession of live Asian carp is permitted.

No exemptions will be granted for the wanton waste and fish abandonment provisions in Section 810.14.

- k) Failure to acquire a permit as referenced in subsection (a) is a petty offense and may result in denial of future applications for a Fishing Tournament Permit.
- I) Fishing Tournaments held on the Mississippi River between Illinois and Iowa must be permitted with an Illinois Fishing Tournament Permit in addition to an Iowa Fishing Tournament Permit, if also fishing Iowa waters. Tournaments held in Iowa waters in June, July and August must conclude at 2:00 PM or be out of Iowa jurisdiction by 2:00pm, with the exception of evening tournaments starting after 4 PM. See following link for more details on Iowa Fishing Regulations: http://www.iowadnr.gov/Fishing/Fishing-Licenses-Laws/Additional-Regulations/Fishing-Tournaments.

ILLINOIS SPORT FISHING AWARDS PROGRAMS (HOOK AND LINE OR BOWFISHING)

The Division of Fisheries offers several angler recognition awards for fish caught in Illinois waters either by hook and line or by bowfishing methods. Junior angler awards are for young sport fishermen under 16 years of age catching their first Illinois fish. Catch and Release (hook and line only), Big Fish, Master Angler, Grand Slam, and State Record are available to any angler or angling group meeting the eligibility requirements outlined in the rules. Refer to the rules section on the IFISH website for more information.

Available on the **www.ifishillinois.org** website are the Jr. Angler, Catch & Release, and Big Fish certificates. They may be downloaded and printed from your personal computer. Completed applications with associated information for Master Angler, Grand Slam, and State Record must be sent to the Division of Fisheries for processing. Awards are returned to the angler at the end of the current fishing season.

The Illinois Department of Natural Resources has inaugurated state record recognition awards for spearing and bowfishing in designated Illinois' waters. Archery and spearing harvest of eligible fish species has grown dramatically in the past decade and the Department wants to acknowledge those angler's and their sport.

The sites below provide a wealth of information on Bowfishing in Illinois. Bowfishing Association of Illinois • www.illinoisbowfishing.net

Bowfishing Association of Southern Illinois • *ultimateoutdoorsnetwork.com/basi/* Northern Illinois Bowfishing Association • Contact: Gary Ostrowski @ 847-409-3103 Illinois Bowfishers • www.illinoisbowfishers.com Old River Bowfishing Association • www.oldriverbowfishing.com/

APPLICATIONS MAY BE OBTAINED BY CALLING 217/782-6424 OR BY DOWNLOADING FROM THE www.ifishillinois.org WEBSITE.

CURREN	NT STATE RECO	RD SPEAR/BOW FIS	SH SPECIES	S
Eligible Fish	STATE RECORD (LBS)	Water Body	County	Date Shot
Common Carp	38 lbs 2 oz.	Crab Orchard Lake	Williamson	4/5/2013
Grass Carp (White Amur)	78 lbs 8oz	Lake Minear	Lake	6/5/2014
Bighead Carp	71 lbs 4.8 oz	Kaskaskia River	St. Clair	5/13/2016
Silver Carp	34 lbs 15.2 oz	Kaskaskia River	Randolph	7/14/2020
Buffalo (Bigmouth)	49 lbs 15 oz	Mermet Lake	Massac	3/20/2010
Buffalo (Smallmouth)	51 lbs	Ohio River	Pope	12/19/2013
Buffalo (Black)	59 lbs 12 oz	Mermet Lake	Massac	2/19/2014
Shortnose Gar	6 lbs 4 oz	Lake Shelbyville	Moultrie	7/20/2014
Longnose Gar	32 lb 3.2 oz	Kaskaskia River	St. Clair	9/14/17
Spotted Gar	10 lbs 2.4 oz	Rend Lake	Franklin	4/9/2010
Bowfin (Dogfish)	12 lbs 3 oz	Crab Orchard Lake	Williamson	5/5/2012
Freshwater Drum	19 lbs 13 oz	Kankakee River	Kankakee	8/11/2017
Gizzard Shad	3 lb 2.2 oz	Mississippi River Pool 13	JoDaviess	5/5/2016
Goldfish/Hybrid	4 lbs 6 oz	Fox Chain of Lakes	Lake	6/6/2015
Blue Catfish	31 lbs 14.4 oz	Kaskaskia River	Randolph	5/30/2019

ILLINOIS AND NORTH AMERICAN HOOK & LINE RECORD FISH As of August 2018*

COMMON NAME		WEIGHT	DATE CAUGHT	PLACE CAUGHT	COUNTY	COMMON NAME		WEIGHT	DATE CAUGHT	PLACE CAUGHT	COUNTY
BASS, Largemouth	(IL) (NA)	13 lb./1 oz. 22 lb./4 oz.	2/15/76 6/2/32	Stone Quarry Lk. Montgomery Lk., GA	LAKE	GOLDEYE	(IL) (NA)	2 lb./1 oz. 3 lb./13 oz.	7/26/98 8/9/87	Embarras River Oahe Tailwater, SD	CUMBERLAND
BASS. Rock	(IL) (NA)	1 lb./10 oz. 3 lb./0 oz.	5/5/87 8/1/74	Aux Sable Creek York River, Ontario,	GRUNDY CAN.	GRASS CARP	(IL) (NA)	74 lb./0 oz. 79 lb./0 oz.	5/22/15 4/12/11	Lake Galena Crescent Lake, IL	JO DAVIESS
BASS, Smallmouth	(NA) (IL)	3 lb./0 oz. 7 lb./3 oz.	6/13/69 10/14/19	Sugar Creek, IN Lake Michigan	COOK	LAKE WHITEFISH	(IL) (NA)	8 lb/4.0 oz. 15 lb./6 oz.	6/29/18 5/21/83	Lake Michigan Webster Clear Lake	COOK , Ontario, CAN
BASS, Spotted	(NA) (IL)	11 lb./15 oz. 7 lb./3.12 oz.	7/9/55 3/15/92	Dale Hollow Lake, TN Strip Mine	FULTON	MUSKELLUNGE	(IL) (NA)	38 lb./8 oz. 69 lb./11 oz.	4/20/02 10/20/49	Kaskaskia River Chippewa Flowage,	SHELBY
	(NÁ)	11 lb./3 oz. 31 lb./7oz.	2/21/15	New Bullards Bar Res		MUSKIE, Tiger	(IL)	31 lb./3 oz.	8/6/04 7/1919	Lake Will	WILL
BASS, Striped	(IL) (NA)	69 lb./9 oz.	2/28/13	Sangchris Lake Black Warrior River, A	L	NORTHERN	(NA) (IL)	51 lb./3 oz. 1 lb./12.3 oz.	3/22/12	Lake Vieux Desert, V Little Vermillion River	
BASS, Hybrid Striped	(IL) (NA)	21lb /7.2oz. 27 lb./5 oz.	6/12/17 4/24/97	Lake Bloomington Greer's Ferry Lake, A	MCCLEAN R	HOGSUCKER NORTHERN PIKE	(NA) (IL)	1 lb./12 oz. 26 lb./15 oz.	3/17/04 11/9/89	Fox River, WI Strip Mine Lake	KANKAKEE
BASS, White	(IL) (NA)	4 lb./14 oz. 6 lb./7 oz.	10/7/81 9/19/89	Kaskaskia River Saginaw Bay, MI	CLINTON	PERCH, Yellow	(NÁ) (IL)	46 lb./2 oz. 2 lb./8.75 oz.	9/15/40	Sacandaga Rsvr., N Arrowhead Club Lake	
BASS, Yellow	(IL) (NA)	2 lb./0 oz. 2 lb./8 oz.	5/5/94 4/12/00	Farm Pond Tennessee River, AL	MADISON	-	(NÁ)	4 lb./3 oz.	5/1865	Bordentown, NJ	
BASS, Yellow Hybrid	· /	2 lb./.96 oz. 2 lb./11 oz.	11/3/08 3/10/97	Rend Lake	FRANKLIN	SALMON, Atlantic (Inland)	(IL) (NA)	18 lb./11.25 oz 22 lb./14 oz.	4/5/05	Lake Michigan Jamaica Pond, MA	COOK
BLUEGILL	(IL)	3 lb./8 oz.	5/10/87	Sabine River, TX Farm Pond	JASPER	SALMON, Chinook (Inland)	(IL) (NA)	37 lb./0 oz. 44 lb./14 oz.	8/7/76 7/19/94	Lake Michigan Lake Michigan, WI	LAKE
BOWFIN	(NA) (IL)	4 lb./12 oz. 16 lb./6 oz.	4/9/50 9/23/84	Ketona Lake, AL Rend Lake	JEFFERSON	SALMON, Coho (Inland)	(IL) (NA)	20 lb./9 oz. 33 lb./4 oz.	5/24/72 9/27/89	Lake Michigan Salmon River, NY	LAKE
	(IL) (NA)	16 lb./6 oz. 21 lb./8 oz.	9/14/92 1/29/80	Bay Creek Forest Lake, SC	POPE	SALMON, Pink (Inland)	(IL) (NA)	3 lb./8 oz. 4 lb./0 oz.	9/29/07 8/28/01	Lake Michigan Garden River, Ontar	LAKE io. CAN.
BUFFALO (Bigmouth)	(IL) (NA)	48 lb./0 oz. 76 lb./8 oz.	1936 6/21/13	Mississippi River Wisconsin River, WI	ADAMS	SAUGER	(IL) (NA)	5 lb./12.5 oz. 8 lb./12 oz.		Mississippi River Lake Sakakawea, N	JO DAVIESS
(Smallmouth) BUFFALO, Black	(NA) (IL)	88 lb./0 oz. 23 lb./12 oz.	11/14/93 7/27/84	Lake Wylie, NC Rock River	LEE	SAUGER-WALLEYE, Hybrid	(IL) (NA)	9 lb./10.88 oz. 15 lb./10 oz.	12/7/01	Evergreen Lake Ft. Peck Rsvr., MT	MCLEAN
BULLHEAD, Black	(NA) (IL)	63 lb./6 oz. 5 lb./6 oz.	8/14/99 4/24/88	Mississippi River, IA Strip Mine	FULTON	SHORTHEAD REDHORSE	(IL) (NA)	3 lb./11.8 oz. 11 lb./5 oz.		Fox River Brunet River, WI	KANE
BULLHEAD, Brown	(NÁ)	8 lb./15 oz. 3 lb/4.8oz.	8/19/87 5/8/17	Sturgis Pond, MI Emiguon Lake	FULTON	SILVER	(IL)	6 lb./11.4 oz.	4/24/08	Fox River	KANE
	(NA) (IL)	7 lb./6 oz.	8/1/09	Mahopac Lake, NY Fox River	KANE	REDHORSE SKIPJACK	(NA) (IL)	14 lb./ 14 oz. 2 lb./8 oz.	12/28/13	Pickwick Lake, AL Des Plaines River	WILL
,	(NÁ)	6 lb./4 oz.	5/25/08	Forest Lake, MA		HERRING STURGEON,	(NA) (IL)	3 lb./ 12 oz. 9 lb./8.2 oz.	2/14/82 8/31/13	Goddard Watts Bar	Lake, TN WHITESIDE
BURBOT	(IL) (NA)	11 lb/12.5 oz. 25 lb./2 oz.	12/7/20 3/27/10	Lake Michigan Diefenbaker Lake, Sask	COOK atchewan, CAN	Shovelnose SUNFISH, Green	(NA) (IL)	8 lb./5.76 oz. 2 lb./1 oz.		Rock River, IL Farm Pond	DEWITT
CARP, Common	(IL) (NA)	51 lb./0 oz. 57 lb./13 oz.	5/1/94 6/19/83	Lake Hillcrest Tidal Basin Washingto	MADISON on, D.C.	SUNI ISH, Green	(NA) (NA)	2 lb./2 oz. 2 lb./2 oz. 2 lb./2 oz.	6/18/71 5/28/61	Stockton Lake, MO Cherokee Co. Pit, K	
CARP, Bighead	(IL) (NA)	69 lb./0 oz. 90 lb./0 oz.	5/4/10 7/22/00	Kaskaskia River Kirby Lake, TX	CLINTON	SUNFISH, Hybrid	(IL) (NA)	2 lb./9.4 oz. 2 lb./10 oz.	9/20/05 5/17/99	Farm Pond Farm Pond, KS	HENRY
CATFISH, Blue	(IL) (NA)	124 lb./0 oz. 124 lb./0 oz.	5/21/05 5/21/05	Mississippi River Mississippi River, IL	MADISON	SUNFISH, Pumpkinseed	(IL) (NA)	11.2 oz 2 lb./4 oz.	1/15/10 5/26/97	Mississippi River North Saluda River.	CARROLL
CATFISH, Channel	(IL) (NA)	45 lb./4 oz. 58 lb./0 oz.	2/7/87 7/7/64	Baldwin Lake Santee Cooper Rsv.,	ST. CLAIR SC	SUNFISH, Redear	(IL)	3 lb./1.1 oz.	5/19/18	Beaver Lake	GRUNDY
CATFISH, Flathead	(IL) (NA)	81 lb./6.4 oz. 123 lb./0 oz.		Sangchris Lake Elk City Rsvr., KS	CHRISTIAN	TROUT, Brook	(NA) (IL)	5 lb./7.5 oz. 7 lb./5 oz. 14 lb./8 oz.	11/6/98 11/3/98	Lake Michigan	LAKE
CRAPPIE, Black	(IL) (NA)	4 lb./8 oz. 6 lb./0 oz.	5/15/76 11/28/69	Rend Lake Westwego Canal, LA	FRANKLIN	TROUT, Brown	(NA) (IL)	36 lb./11.5 oz.		Nipigon River, Ontar Lake Michigan	COOK
CRAPPIE, Hybrid	(IL) (NA)	4 lb /8.8 oz. 2 lb./11 oz.	3/28/17 1/28/05	Kinkaid Lake Shabbona Lake	JACKSON DEKALB	TROUT, Lake	(NA) (IL) (NA)	41 lb./8 oz. 38 lb./4 oz. 72 lb./4 oz.	7/16/10 8/22/99 8/19/95	Lake Michigan, WI Lake Michigan Great Bear Lake, N.	LAKE W.T. Canada
CRAPPIE, White	(IL) (NA)	4 lb./7 oz. 5 lb./3 oz.	4/8/73 7/31/57	Farm Pond Enid Dam, MS	MORGAN	TROUT, Rainbow	(IL)	31 lb./6.72 oz	7/10/93	Lake Michigan	LAKE
DRUM, Freshwater	(IL) (NA)	38 lb./4 oz. 54 lb./8 oz.	5/24/18 4/20/72	Clinton Lake Nickajack Lake, TN	DEWITT	(Inland) TROUT, Tiger	(NA) (IL)	48 lb./0 oz. 8 lb./12.5 oz.		Lake Diefenbaker, Sa Lake Michigan	COOK
GAR, Longnose	(IL) (NA)	22 lb./1 oz. 50 lb./5 oz.	5/6/06 7/30/54	Ohio River Trinity River, TX	MASSAC	WALLEYE	(NA) (IL)	20 lb./13 oz. 15 lb./1 oz.	8/12/78 3/11/12	Lake Michigan, WI Pecatonica River	WINNEBAGO
GAR, Shortnose	(IL) (NA)	6 lb./15.2 oz. 6 lb./6 oz.		Horseshoe Lake Kentucky Lake, TN	MADISON	WARMOUTH	(NA) (IL)	25 lb./0 oz. 1 lb./13 oz.	8/1/60 5/22/71	Old Hickory Lake, TI Farm Pond	N CUMBERLAND
GAR, Spotted	(IL) (NA)	8 lb./ 6.4 oz. 28 lb./8 oz.	8/13/20 3/4/87	Kidd Lake Canal Lake Seminole, FL	MONROE	Note: Illinois Record	(NA) d Fish		10/19/85	Yellow River, FL	merican

*North American Records from the 2018-19 Edition National Fresh Water Fishing Hall of Fame (NFWFHOF) Note: Illinois Record Fish are updated as new records are set. North American Records are updated once a year when the new edition of the NFWFHOF is published.

FISH KILLS IN ILLINOIS LAKES AND PONDS

The sudden appearance of dead fish causes considerable concern for lake or pond owners. The first reaction to the discovery of dead fish is to suspect pollution or poisoning of the water body. However, most fish kills result from natural occurrences, although the frequency and severity are occasionally influenced by humans. Few fish kill calls reported to IDNR are caused from spills or illegal dumping of toxic substances. Most fish kills occur when oxygen in the water drops to low levels that are not suitable for fish survival. Weather patterns, water temperature, depth, density of aquatic plants and algae, naturally occurring viruses or bacteria or a combination can influence a fish kill. Prolonged cloudy weather, drought conditions, overcrowded fish populations, excessive algal or other plant growths and high water temperatures are the most common factors that trigger fish kills. Call your local District Fisheries Biologist listed on Page 3 of the Illinois Fishing Information Booklet or on IFISHILLINOIS.ORG to discuss what steps to take after a fish kill in your pond or lake and to learn what you can do help your lake or pond avoid fish kills in the future.

!ANGLER ALERT! KNOW YOUR STURGEON!

Did you know there are three species of sturgeon in waters of Illinois? With a maximum age of 150 years, the **stateendangered Lake Sturgeon** is the largest of the three species growing as large as 8 feet long and 300 pounds! Lake Sturgeon are being caught more frequently by Illinois' anglers as a result of state and federal recovery efforts. Lake Sturgeon are a protected species and **MUST BE RELEASED IMMEDIATELY**.

The state and federally-endangered Pallid Sturgeon can live over 40 years and reach a size of 5 feet long and 65 pounds. Pallid Sturgeon are a protected species and **MUST BE RELEASED IMMEDIATELY.**

Shovelnose Sturgeon is the smallest of the three species, living over 20 years and rarely reach sizes over 30 inches and 5 pounds. Shovelnose Sturgeon continue to support a regulated commercial fishery in designated waters of Illinois.





Photo credit: Missouri Department of Conservation





CATCHABLE TROUT PROGRAM

The Illinois Department of Natural Resources reinstated its Catchable Trout Program in 1994. Various lakes and streams are annually stocked with catchable size (10-11 inches) trout in the spring or fall. Sport fishermen are prohibited from taking (harvesting) trout at any of the stocking sites before the legal opening. *Spring catchable trout season opens at 5 a.m. on the first Saturday of April and the fall catchable trout season opens at 5 a.m. on the 3rd Saturday of October. In addition to the spring and fall catchable trout seasons, select locations have an early catch and release trout season beginning 2 weeks prior to the regular opening day (see www.ifishillinois.org for locations). All fishermen must release any trout caught during the early catch and release trout season. Other sport fishermen may be utilizing these waters for other species. They are not excluded from fishing.*

To legally harvest rainbow and/or brown trout from any waters which receive catchable trout or hatchery stockings of trout, licensed sport fishermen must have an inland trout stamp, unless they are under 16 years of age, blind or disabled, or Illinois residents on leave from the Armed Forces. A daily limit of five trout per angler is enforced.

Fishing licenses and inland trout stamps are available at sporting good stores, online, and through other vendors. This program is funded through the sale of inland trout stamps.

Individuals wanting more information about the catchable trout program can contact the Department of Natural Resources, Division of Fisheries, One Natural Resources Way, Springfield, IL 62702-1271; phone 217/782-6424, TDD 217/782-9175. Sport fishermen wanting more information about site regulations, access areas or boat rentals should contact individual sites and the "I Fish Illinois" website: http://www.ifishillinois.org.

FEDERAL AID IN SPORT FISH RESTORATION ACT

The Illinois Department of Natural Resources receives monies authorized by the Federal Aid in Sport Fish Restoration Act of 1950 (Dingell-Johnson Act). This money is received as 75 percent reimbursement on approved projects. This Act imposed a manufacturer's excise tax on fishing rods, reels, and artificial lures. The Act also protects angler's license fees by prohibiting their diversion to other than approved purposes. In 1984, the Wallop-Breaux Amendment of the Federal Aid in Sport Fish Restoration Act (D-J) was passed and allowed for expansion of the tax base to include essentially all items of fishing tackle, electric trolling motors and "flasher" type fish finders (sonar devices), motorboat fuel taxes, and import duties on fishing tackle and boats. Again in 1990, the Fund was increased by an additional increase in the federal excise tax on gasoline, and also the deposit of the federal tax on gasoline from small non-highway engines into the fund. This Sport Fish Restoration Program is administered by the U.S. Fish and Wildlife Service in partnership with the states.

Funds may be used for almost any type of sport fishery restoration, management, or enhancement project. The 1984

Wallop-Breaux Amendment mandated that each state must spend at least 10% for boat access projects, and allowed each state to use up to 10% of its apportionment for aquatic resources education. The required 10% to be spent for boating improvements was increased to 12.5% in 1992, and 15.0% in 1998. The Aquatic Resources Education allowance was increased to 15.0% in 1998.

An annual apportionment of these monies is made available to each state. Forty percent of this amount is based on the state's land and water area in relation to the total land water of the U.S. Sixty percent of this amount is based on the number of paid sport fishing license holders in each state in relation to all the paid fishing license holders in the U.S. This was used by the Department for fisheries management of state and public waters, fish production and stocking, federal aid coordination; for state Universities and research agencies to conduct investigations throughout the State to manage the fisheries resources in our river and streams, boundary rivers, lakes, reservoirs and Lake Michigan; and for boat access improvements.

The future of sport fishing in Illinois has been greatly enhanced thanks to Dingell-Johnson/Wallop-Breaux. For more information please refer to the following website link *http://www.ifishillinois.org/science/fed_proj.html* on the *IFISHILLINOIS.org*

BUY ILLINOIS FISHING LICENSES

Special Mail-In Muskie Creel Survey

The Department of Natural Resources and the Illini Muskie Alliance are co-sponsoring a Muskie Creel Survey for sport fishermen catching any size muskie. Sport fishermen can report their muskie catch via postage-paid mail-in creel cards available at the Department of Natural Resources office or at the following web address:

http://www.ifishillinois.org/science/muskie_survey.php



AQUATIC NUISANCE SPECIES

Help Protect Your Fishing!

Many aquatic nuisance species (ANS), such as zebra mussels and Asian carp, have invaded lakes and rivers in Illinois. These non-native species can negatively impact fishing and other types of water recreation.





For More Information...
TRANSPORTZERO.ORG

On ANS: contact Illinois-Indiana Sea Grant at (217) 333-6444 or visit *www.iiseagrant.org*

On harvesting, cleaning, and cooking Asian carp: https://iiseagrant.org/new-iisg-publication-asian-carp-cuisine/

On recognizing and identifying Asian carp: https://iiseagrant.org/ help-identify-invasive-species-with-iisgs-new-asian-carp-watch-card/

On recognizing and identifying Hydrilla: https://iiseagrant.org/species-spotlight-hydrilla/

FIGHT THE SPREAD OF AQUATIC INVADERS

REMOVE PLANTS, ANIMALS AND MUD FROM ALL EQUIPMENT. Drain All Water from Your Boat and Gear. Dry everything thoroughly with a towel. Effective January 1, 2013, the Illinois Boat Registration and Safety Act has been amended to prevent the spread of invasive aquatic plants and animals by boats, trailers and vehicles. It is now illegal to enter *OR* leave a waterbody with aquatic plants and animals attached to your boat or trailer. Travel on Illinois highways with aquatic plants or animals attached is also prohibited. Always **Remove**, **Drain**, and **Dry** to comply with the new law!

Bighead and Silver Carp Watch

Bighead and Silver Carp (Asian carp) are invasive fish spreading within the Mississippi River and Great Lakes regions causing harm to humans, native fish and wildlife. Both species have low-set eyes and a large, upturned mouth, and may grow to be more than 60 lbs. and 4 ft.

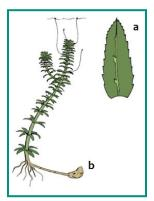


You can help!

• Report new sightings – note exact location, take a photo, freeze specimen in a sealed plastic bag and call 1-877-STOP-ANS (1-877-786-7267).

• Harvest bait only from uninfested waters.

- **Dispose** of bait in the trash.
- Know the rules release of live Asian carp is prohibited in Illinois.
- Harvest and eat these tasty fish to help reduce their numbers.



Hydrilla WATCH

Hydrilla is a non-native plant invading and causing harm to waters in nearby states. It forms thick, submersed mats that hinder fishing and boating, and harm fish and wildlife. Hydrilla looks similar to native elodea, which is found in many Illinois lakes and rivers. However, Hydrilla has whorls of 4 or more spear-shaped^a leaves around the stem (native = 2-3), leaves with coarse teeth^a along the edges (native = no teeth), and bulb-like tubers^b in the soil (native = no tubers).



You can help!

Early detection of new populations of Hydrilla may limit the spread and allow for its removal. Report new sightings of this plant – call 1-877-STOP-ANS (1-877-786-7267).

Photo credits: Illustration - UF/IFAS; Photo - Robert Vidéki

LOVESO DO We have a structure of the second s

50 Campfires serves up great camping locations, recipes, tips & tricks, gear and more.

VISIT US. 50CAMPFIRES.COM

5 CAMP FIRES

Get your FREE copy of our Fish Recipes & Side Dishes cookbook! 50Campfires.com/fish

AX.

COMMUNITY OUTREACH AND RESOURCE ENHANCEMENT URBAN FISHING PROGRAM

WHO?

For children primarily but sport fishermen of all ages can join in the fun. **WHAT?**

Conservation oriented educational fishing clinics free of charge. WHERE?

Clinics are held at various sites in Chicago, Peoria, Alton, Bloomington, East St. Louis, Carbondale, Mt. Vernon, Springfield, Centralia, Decatur, and Urbana. WHEN?

Clinics are held during June, July, and August.

WHY?

The purpose of these clinics is to teach sport fishing ethics, fish ecology, fish identification, fish techniques, and the proper care/preparation of caught fish.

For more information call:

Chicago & Northeastern Illinois - (847) 294-4137 Northwestern Illinois - (815) 625-2903 Central Illinois - (217) 784-4730

Southern Illinois - (618) 786-3323

The **Illinois Urban Fishing Program** was introduced in Chicago in 1985 to teach individuals of all ages to fish, to enhance fishing opportunities in populated areas and to give participants an understanding of and a greater appreciation for natural resources. In 1994 the Program was expanded statewide and now primarily consists of 1) free summer fishing clinics that include fishing at nearby stocked lagoons, 2) school fishing and non-fishing education programs, and 3) fishing and education programs at scout and 4-H camps, city and state parks, church camps, etc. During CY '19 fish were stocked at 45 sites. Summer fishing clinics were

During CY '19 fish were stocked at 45 sites. Summer fishing clinics were regularly held at 8 Chicago locations and 28 sites in Northwestern, Central and Southern Illinois. Similar to calendar year 2018, 7 additional ponds were stocked in Cook County where historically Summer fishing clinics had been held. Also, there were 4 special event stockings. No clinics were held at these due to lack of staffing. Fishing clinics were held twice daily Monday through Friday for about nine weeks at most of these fishing sites during the Summer. Approximately 16,826 youngsters attended one of 842 summer fishing clinics that included fishing at a nearby stocked lagoon. Fish stocking remained important

for the program and approximately 39,227 lbs. of channel catfish, 131,290 hybrid sunfish were stocked. In addition, 1,200 trout were stocked for the Two Rivers Fishing Fair held at Pere Marquette State Park. Members of the general public were also able to catch and harvest these fish at most sites. In addition to the Urban Summer fishing clinics, 1,308 kids fished at the temporary pond created for the Springfield State Fair.

Additional volunteers and volunteer organizations have become more involved in conducting and assisting with programs. Volunteers and volunteer organizations with IDNR training and assistance held 209 fishing clinics and events for 6,344 children and adults last year. These individuals and organizations play a very important role in the orgoing success of the program. Urban Fishing Program coordinators held 514 fishing events outside of

Urban Fishing Program coordinators held 514 fishing events outside of summer fishing clinics with 22,436 participants. In addition, Urban Fishing Program coordinators also held 645 non-fishing Education Programs for more than 49,333 participants at numerous schools and other settings during the year to teach environmental education and an appreciation for natural resources, and to promote summer fishing programs. This figure includes the 16,043 people that participated in the "Touch a Fish" station at the Illinois State Fair.

The major objectives of the Illinois Urban Fishing Program include teaching children to fish, stocking sufficient numbers of catchable-sized fish in an effort to provide quality sport fishing opportunities for urban sport fishermen, and attract and introduce citizens to the outdoors by instilling an interest and appreciation for plants and animals. These program objectives have remained the same each year. Steps deemed necessary to get someone interested in fishing are 1) create a threshold experience, 2) have available equipment, 3) have a suitable place to fish, 4) have a mentor to teach fishing, and 5) have social support of friends and family.

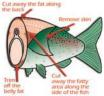
The popular "Access to Fishing" rod and reel loaner program was established in 1997. There are currently 1473 "Access to Fishing" loaner sites in Illinois, and rods and reels were borrowed more than 13,820 times last year. In total the Urban Fishing Program, with just three full-time Coordinators, 20 Summer interns and their volunteer network, held or sponsored a total of 2,211 fishing and non-fishing programs for nearly 94,939 participants 2019. Visit https://www.ifishillinois.org/programs/loaner.html for a list of participating establishments of the Access to Fishing tackle loaner program.

ILLINOIS FISH AND YOUR HEALTH

Fish and other types of seafood can be an important part of a balanced diet. Fish is a good source of lean, high quality protein and is often rich in other nutrients such as omega-3 fatty acids, which may reduce your risk for cardiovascular disease. However, chemicals such as methylmercury and polychlorinated biphenyls (PCBs) can make some fish unsafe to eat except in limited quantities.

A statewide methylmercury advisory has been established for women who are or could someday become pregnant, nursing mothers, and children younger than 15 years of age. The groups included in the advisory may eat up to one meal per week of fish from any Illinois water body (in other words, up to 52 meals per year), unless special mercury advisories have been issued. Special mercury advisories are based on site-specific sampling data so they can be more restrictive than the statewide advisory. In some cases, special mercury advisories also apply to men and women beyond childbearing age.

In addition, you should be aware of advisories for PCBs. You can reduce your exposure to these chemicals by varying the type and source of fish you eat, opting for younger, smaller fish, and eating leaner species such as walleye and panfish over fatty species such as carp and catfish. You can also prepare fish in ways that reduce your exposure PCBs:



- Before cooking, remove the skin from the fillet and cut away any fatty tissue from the belly and dorsal areas.
- · Broil, bake, or grill in a way that allows fat to drip away.
- Discard fat drippings or broth from broiled or poached fish. Do not use the drippings or broth in other dishes.

Please note - these precautions for PCBs will **not** reduce the amount of methylmercury in fish. Mercury is stored in muscle tissue (the edible part of the fish) rather than in the fat or skin. Therefore, the only way to reduce mercury intake is to limit the amount of contaminated fish eaten.

Special mercury advisories have been issued for several Illinois waters, including Lincoln Trail and Mill Creek Lakes in Clark County. Largemouth bass from these waters contain high levels of methylmercury and

Illinois Water	Fish
Calumet River, including Cal Sag Channel, and Little Calumet River from Cal Sag Channel to the Calumet River	Carp, Longer than 12″
Chicago River, North and South Branches, North Shore Channel, and Chicago Sanitary and Ship Canal	Carp, Longer than 12″
Des Plaines River	Carp, Longer than 18"
Galena River	Carp Longer than 24″
Herrin Lake #1	Carp, all sizes
Lake Depue	Channel Catfish Longer than 24"
Lake Michigan	Channel Catfish, all sizes Lake Trout, Longer than 30"
Midlothian Reservoir	Carp Longer than 20″

should not be eaten by you or your family in any amount. You can still go bass fishing at these lakes, but be sure to release your catch.

"Do not eat" advisories have also been issued for certain fish in the fabove Illinois waters due to high levels of PCBs.

For more information, call the Illinois Department of Public Health at 217-782-5830 or visit *http://dph.illinois.gov* or *ifishillinois.org* and search for "fish advisories." The current methylmercury and PCB advisories are available for downloading. You can also search for specific Illinois waters with our Current Fish Advisory Map.

POINT SYSTEM FOR REVOCATIONS/SUSPENSIONS



POINT SYSTEM

APPLICATION WITHIN ACTS	POINTS	GROUPS
The point system applies to revocations/ suspensions authorized under the following conservation laws:	Each time a person is found guilty by a circuit court of the State of Illinois (including super- vision or conditional discharge) or by a U.S. District Court in an Illinois District, the spe-	Group A Wildlife Code, Endangered Species Protec- tion Act (Wildlife) and Federal Offenses (Wildlife)
Fish and Aquatic Life Code	cific number of points assigned to such viola-	
(515 ILCS 5)	tion shall be charged against that person.	Group B
Wildlife Code		Fish and Aquatic Life Code, Endangered
(520 ILCS 5)	Petty Offense = 3 points	Species Protection Act (Aquatic Life) and
Endangered Species Protection Act	Class C Misdemeanor = 6 points	Federal Offenses (Aquatic Life)
(520 ILCS 10)	Class B Misdemeanor = 9 points	
Timber Buyers Licensing Act	Class A Misdemeanor = 12 points	Group C
(225 ILCS 735)	Class 4 Felony = 24 points	Timber Buyers Licensing Act
Ginseng Harvesting Act	Class 3 Felony or higher = 60 points	
(525 ILCS 20)	Any violation committed during a period of	Group D
or any similar federal statutes or rules.	suspension = 60 points.	Ginseng Harvesting Act, Endangered Species Protection Act (Plants) and Federal Offenses (Plants)

TYPES OF OFFENSES

Type I Offenses = those offenses related to commercial/ business activities covered under the Timber Buyer, Taxidermist, Aquaculture, Fish Dealer, Minnow Dealer, Mussel Dealer, Game and Game Bird Breeder, Wild Game Food Dealer, Fur Bearing Animal Breeder, Fur Tanner or Migratory Waterfowl Hunting Area licenses and permits Type II Offenses = All other offenses related to activities covered under licenses and permits. (Example: hunting, trapping, fishing, etc.)

COMPUTATION OF SUSPENSION PERIODS

For Type I Offenses, any person who, within an 18 month period, accumulates 13 or more points in a single group shall have all licenses, permits and stamps relevant to engage in the activity revoked, and the person's privilege to engage in the activity shall be suspended for a period of time that equals one month for each point accumulated. All accumulated points shall remain in effect for 18 months from the date of arrest that resulted in the point accumulation and shall not be removed or reduced by a period of suspension. Any second or subsequent suspension imposed shall be served consecutively to any earlier suspension. For Type II Offenses, any person who, within a 36 month period accumulates 13 or more points in a single group shall have all licenses, permits and stamps relevant to that type and group revoked, and the person's privilege to engage in the activity covered by the type and group shall be suspended for a period of time that equals one month for each point accumulated. All accumulated points shall remain in effect for 36 months from the date of arrest that resulted in the point accumulation and shall not be removed or reduced by a period of suspension. Any second or subsequent suspension imposed shall be served consecutively to any earlier suspension.

SINGLE INCIDENT RULE

The Single Incident Rule shall not be applied in any cases where the highest level violation is a Class A Misdemeanor or higher (12 points or greater) or in cases where violations occurred while the individual was suspended. In the event that multiple findings of guilt are entered against an individual arising out of a single incident or act, full points shall be assessed only for the finding of guilt with the highest point level with additional points being assessed for the remaining findings of guilt as follows:

Petty Offense = 1 point Class C Misdemeanor = 2 points Class B Misdemeanor = 3 points

BUY ILLINOIS FISHING LICENSES

POINT SYSTEM FOR REVOCATIONS/SUSPENSIONS

EXAMPLES:

A) Type I - Findings of Guilt for Separate Incidents: A person found guilty of violations of no taxidermy license and failure to keep proper records (both Class B Misdemeanors, 9 points each) occurring on different dates is assessed the full 18 points, and revocation of taxidermy license and suspension of taxidermy privileges only is imposed for a period of 18 months.

B) Type I - Findings of Guilt for a Single Incident: A person found guilty of the same violations as A) above (2 Class B Misdemeanors) arising out of a single incident has no revocation/suspension imposed, with 12 points assessed (9+3).

C) Type II - Findings of Guilt for Separate Incidents: A person found guilty of unlawful possession of freshly killed whitetail deer during closed season (Class A Misdemeanor - 12 points) and taking an over limit of quail (Petty Offense - 3 points) has his/her hunting license, trapping license, migratory waterfowl stamp, habitat stamp, deer/turkey permits, etc. revoked, and Type II privileges suspended in Group A for a period of 15 months.

D) Type II - Findings of Guilt for a Single Incident

1) A person found guilty of violations of taking game birds with a
rifle and no hunting license (Class A Misdemeanor and Petty
Offense) arising out of a single incident is assessed 15 points and
suspension imposed as described in C) above. The Single Incident
Rule does not apply to cases where the highest level violation
is a Class A Misdemeanor or higher.

E) Imposition of Subsequent Suspensions

1) The person in C) above completes the 15 month suspension, and two months later (less than 36 months from the date of the first violation) again unlawfully possesses a freshly killed whitetail deer during closed season and is found guilty (12 points). This person's licenses are again revoked and privileges suspended for a period of 27 months (15 + 12).

2) A person found guilty of violations of taking deer without a permit and no hunting license (Class B Misdemeanor and Petty Offense) arising out of a single incident has no revocation/suspension imposed, with 10 points assessed (9 + 1).

2) The person in C) above is found guilty of a violation under the Wildlife Code that occurred during the time that his/her privileges were suspended - 60 additional points are assessed and a second suspension is imposed, to run consecutively after the first suspension (15 + 60 = 75 months total).

ADMINISTRATIVE ACTIONS AND ADDITIONAL PROVISIONS

The Department of Natural Resources may also hold an administrative hearing to revoke licenses/suspend privileges in certain egregious cases, wherein a person has had a finding of guilt (including supervision or conditional discharge) in a circuit court of the State of Illinois or by a U.S. District Court in an Illinois District, regardless of whether or not sufficient points for suspension have been reached.

In addition, the Illinois Fish and Aquatic Life Code and Wildlife Code provisions regarding the revocation of licenses/permits and suspension of privileges also include the following: Any person whose license or permit has been revoked or his/her privileges suspended may not, during the period of revocation/suspension 1) be in the company of any person engaged in the activity covered by the revocation/ suspension, or; 2) serve as a guide, outfitter or facilitator for any person who is engaged or prepared to engage in the activity covered by the revocation/suspension, until such time as the period of revocation/suspension is completed and the appropriate licenses/permits have been obtained.

REVOCATIONS/SUSPENSIONS IN OTHER STATES AND CANADA

It shall be unlawful for any person to be issued or obtain an Illinois license or permit or while in Illinois, engaged in any activity regulated by the Illinois Fish and Aquatic Life Code or Wildlife Code during the time that person's privileges to engage in the same or similar activities are suspended or revoked by another state, by a federal agency or by a province of Canada.

PENALTIES FOR VIOLATIONS OF REVOCATIONS/SUSPENSIONS/DENIAL OF PRIVILEGE

Persons who violate the prohibitions of their revocation/suspension/denial of privileges shall be guilty of a Class A Misdemeanor with penalties of up to 364 days jail time and up to \$2500.00 in fines.

ILLINOIS



For more information, contact the Department of Natural Resources -Office of Law Enforcement at (217) 782-6431, or visit *www.dnr.illinois.gov*

BOUNDARY RIVERS SPORT FISHING

Illinois-Iowa

Officers of Illinois and Iowa will recognize and accept valid sport fishing licenses of either state when legally possessed and used by hook-and-line sport fishermen on the Mississippi River proper forming a common boundary between Illinois and lowa, including its backwater lakes and sloughs contiguous with the flow of waters in the main channel; provided that you do not fish from or attach any device or equipment to the main bank of the Mississippi under the jurisdiction of the state where you are not licensed to fish. You can not fish in any tributaries of the opposite state. You must conform to the regulations of the state in which you are fishing unless the regulations of your licensing state are more restrictive. then you must conform with the more restrictive regulations. The center of the navigation channel is the boundary between Illinois and Iowa. Tournaments fishing Iowa waters must have lowa tournament permits, even if launching from the Illinois side of the river.

Illinois-Missouri

Officers of Illinois and Missouri will recognize and accept valid sport fishing licenses of either state when legally possessed and used in the Mississippi River and its backwaters within the boundary of Missouri adjacent to the state of Illinois. Persons licensed in only one state may also fish in the other state's portion of any oxbow lakes through which the Illinois-Missouri boundary passes, and may fish from or attach any device or equipment to land under the jurisdiction of the other state. Persons licensed in only one state may not fish in tributaries of the Mississippi in the other state. Sport fishermen shall comply with the regulations of the state in whose waters they are fishing unless the regulations of their licensing state are more restrictive, then must comply with the more restrictive regulations. The center of the navigation channel is considered the boundary between Illinois and Missouri, except in situations where it is clearly shown to be elsewhere.

Illinois-Kentucky

Each state will recognize the sport fishing licenses and appropriate permits of the other state on the main stem and from the banks of the Ohio River, excluding embayments and tributaries where the Ohio River forms the state boundary. Embayments and tributaries shall be defined as a straight line between opposite points where the tributary or embayment connects with the main body of the Ohio River.

The fishing regulations adopted by the state issuing a sport fishing license apply to the licenses when fishing each state's respective waters, except that, all fishermen shall conform with the regulations of the state in which they are fishing, unless the regulations of the fishermen's licensing state are more restrictive, then the fishermen must conform with the more restrictive regulations. The regulations of the state where the sport fishing is occurring apply, if the licensee is fishing from the bank.

Wildlife law enforcement officials of either state shall have the right to inspect the licenses, harvest limits, creel limits, and equipment of any person on the Ohio River subject to the laws of either state.

Officers of Illinois and Kentucky will recognize and accept valid sport fishing licenses of either state when legally possessed and used on the main stem of the Ohio River, excluding embayments and tributaries.

Illinois-Indiana

Officers of Illinois and Indiana will recognize and accept valid sport fishing licenses of either state when legally possessed and used on the Wabash River forming a common boundary between Illinois and Indiana. Sport fishermen shall not fish on water beyond the natural and ordinary river banks of the state in which they are not licensed to fish. Sport fishermen shall not fish from land attached to or taxed by the state in which they are not licensed or fish in tributaries, bayous, or backwaters of the state. Sport fishermen must abide by the laws of the state in which they are fishing.

I FISH ILLINOIS WEBSITE

IFishIllinois.org is the one-stop, go-to website for all sport fishermen fishing in Illinois waters!

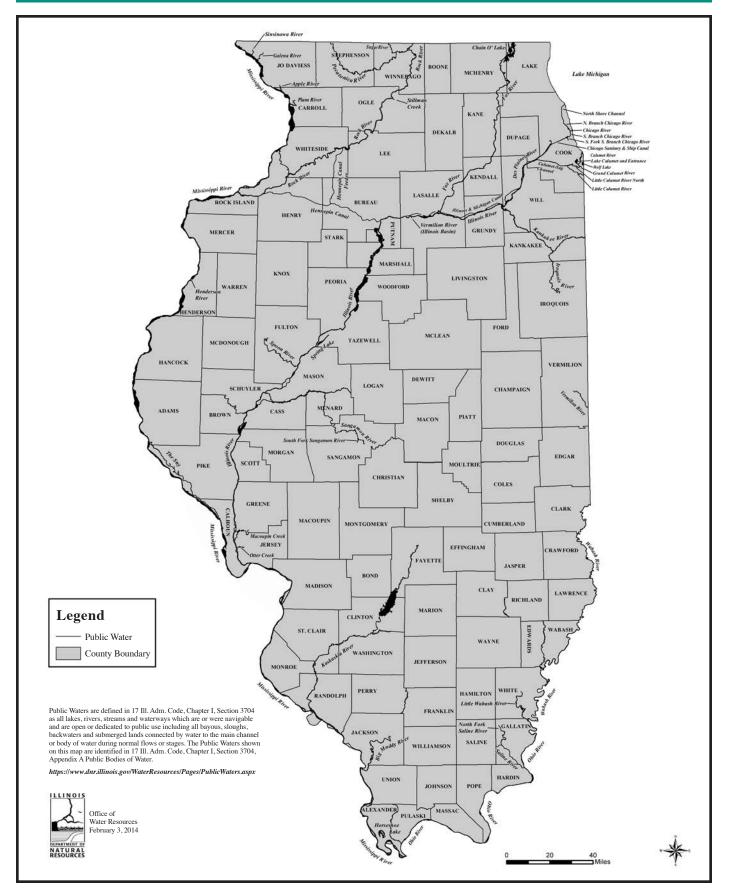
From fishing reports to lake profile summaries to IDNR press releases and opening notices, IFishIllinois has everything you need for a successful day out fishing on Illinois many waterbodies, including:

- Fishing Reports
- Individual Lake Maps
- · Information for over 250 lakes, streams and rivers in Illinois
- Fishing Regulations
- Angling Tips

- Illinois Sportfish Species Information
- Taking Kids Fishing
- Tournaments Application Information
- Locate your county biologist
- · Tips for stocking your pond
- · Angling awards and Fishing Records
- · Catch-and-release guidelines
- · Opening Day Notices
- IDNR Press Releases

Don't forget to follow us on Facebook and Twitter for all the latest information about Illinois angling!

ILLINOIS PUBLIC WATERS



VHS REGULATIONS

Viral Hemorrhagic Septicemia (VHS) is a disease of fish caused by a virus previously unidentified in the Midwest. While it does not affect humans, VHS can kill a substantial number of fish and has been spreading throughout the Great Lakes.

The new regulations we are implementing are immediate and appropriate steps in trying to slow the spread of this dangerous aquatic virus in Illinois. Sport fishing and boating are both very popular and important to the Illinois economy. The cooperation of sport fishermen and boaters is essential in combating VHS.

The new regulations being implemented by the Illinois Department of Natural Resources (IDNR) regarding VHS that affect **recreational sport fishermen and boaters** include:

- Eliminating natural water from all equipment when leaving a body of water.
- Emptying and draining all bait buckets, livewells, baitwells, bilges, etc. or any other compartment capable of holding natural waters when leaving a body of water.
- Do not remove live VHS-susceptible species (see below) from any waters. Sport fishermen may harvest VHS-susceptible species, but may not transport those fish live from the waters where caught.
- Use of wild-trapped or caught fishes from within the state as bait will be restricted to the waters where legally captured.
- Black crappie Bluegill Bluntnose minnow Brown bullhead Brown trout
- Burbot Channel catfish Chinook salmon Emerald shiner Freshwater drum

Gizzard shad Hybrid (Tiger) muskie Lake whitefish Largemouth bass Muskellunge

- Shorthead redhorse Northern Pike Pumpkinseed Rainbow trout Rock bass
- Round goby Silver redhorse Smallmouth bass Spottail shiner Trout-Perch

Walleye White bass White perch Yellow perch

While VHS is not known to be a threat to human health, sport fishermen are still advised to wash their hands after handling fish and to cook thoroughly any fish they plan to eat. If handling dead fish or fish that appear to be diseased, protective gloves should be worn. For more information on VHS and the new Illinois regulations aimed at slowing the spread of the virus in Illinois, check the IDNR web site at *https://www.ilga.gov/commission/jcar/admincode/017/01700875sections.html*

LEAD TACKLE ADVISORY

The tackle industry, recognizing a growing awareness and concern about lead in the environment, has begun to create steel, tin, bismuth, or plastic sinkers. Consider using non-lead tackle when you go fishing.

Here's what you can do to help:

- · Ask local sporting good stores to stock non-lead fishing tackle.
- Spread the word by telling other sport fishermen about the problem.
- Dispose of old lead sinkers and jigs properly by locating a drop-off location.



MONOFILAMENT ADVISORY

Monofilament Can Kill if not used or disposed of properly!

The Illinois DNR would like to remind all sport fishermen that the improper use and disposal of fishing line (a.k.a. monofilament) can have a dramatic impact on our wildlife. In addition to being an eyesore along our waterways, many shore birds, migratory birds, waterfowl, and raptors have become entangled in monofilament and died.

HOW ANIMALS COME IN CONTACT WITH MONOFILAMENT

There are a variety of ways animals encounter monofilament. Shore birds and waterfowl have been entangled in the litter while wading or swimming. Raptors and fish-eating waterfowl have ingested hooks and monofilament from fish that broke the line. Some migratory birds have used it as nesting material.

Starvation is the most common demise for animals encountering monofilament. The line wraps around the neck or accumulates in the stomach, preventing the ingestion of food. It can also immobilize the animals by wrapping around the legs, or securing them to stationary objects.

HELP FROM SPORT FISHERMEN


Help from all sport fishermen is needed to reduce the amount of fishing line in the environment. By using common knowledge and respecting our waterways, we can all help to reduce the risk of wildlife related mortalities due to monofilament.

- Properly dispose of unused monofilament in trash containers.
- Use the appropriate test line for the desired fish and fishing technique.
- Replace monofilament yearly. Replacing your monofilament annually can reduce the chance of breaking the line.
- Take the initiative while enjoying Illinois' waters. Help keep Illinois' waterways clean by picking-up discarded monofilament and tackle along the shores. An ounce of prevention is worth a pound of cure.

SUPPORT THE FUTURE OF HUNTING AND FISHING IN ILLINOIS

DONATE \$5.00 to the Illinois Conservation Foundation (ICF) when you renew your hunting and fishing license.

Proceeds go to support youth hunting and fishing programs, wing shooting clinics, conservation field trips and other important projects that benefit our outdoor heritage.



Illinois Conservation Foundation BECOME A MEMBER OR SPONSOR www.ILCF.org



Join ICF Today. Your financial contribution helps ICF support:



•Torstenson Youth Conservation Education Center •Biodiversity Field Trips •Schoolyard Habitat Grants •Youth and Adult Wingshooting Clinics

ICF is a 501(C)3 not for profit organization. Membership is tax deductible .

THANK YOU !! 2017/2018 Sponsors: DIAMOND: Zanders Sporting Goods Grandt Industries GOLD: Ken & Marcia Polhamus

Lake property dreams? WE'RE READY.

Compeer Financial[™] can help turn your dream of owning water-front property into reality. Our lending specialists are equipped with competitive, long-term fixed-rate financing options designed to fit your unique property and needs. Let's get started today.

(844) 426-6733

compeer.com/ILFishing

FINANCIAL

Minimum acreage requirements may apply. Compeer Financial, ACA is an Equal Credit Opportunity Lender and Equal Opportunity Provider. NMLS #619731 ©2018 All rights reserved.