ALABAMA REGULATIONS 2020-2021



GAME, FISH, FURBEARERS, AND OTHER WILDLIFE

REGULATIONS

RELATING TO

GAME, FISH, FURBEARERS

AND OTHER WILDLIFE



KAY IVEY

Governor

CHRISTOPHER M. BLANKENSHIP

Commissioner

EDWARD F. POOLOS

Deputy Commissioner

CHUCK SYKES

Director

FRED R. HARDERS

Assistant Director

The Department of Conservation and Natural Resources does not discriminate on the basis of race, color, religion, age, sex, national origin, disability, pregnancy, genetic information or veteran status in its hiring or employment practices nor in admission to, access to, or operations of its programs, services or activities. This publication is available in alternative formats upon request.

O.E.O. U.S. Department of the Interior Washington, D.C. 20204

TABLE OF CONTENTS

Division of Wildlife and Freshwater Fisheries Personnel:

. 1
.9
.8
.8
.6
.7
.9
.5
.2
.8
.7
12
.9
14
.6
10
15
16
147
155

DIVISION OF WILDLIFE AND FRESHWATER FISHERIES

MONTGOMERY OFFICE 64 North Union Street, Suite 567 Montgomery, Alabama 36104 Office: (334) 242-3465 Fax: (334) 242-3032

CHUCK SYKES

DIRECTOR

FRED R. HARDERS ASSISTANT DIRECTOR

WILLIAM R. JOHNSTON

PILOT 77

TRACI WOOD

HABITAT & SPECIES CONSERVATION COORDINATOR Office: (334) 353-0503

LAW ENFORCEMENT SECTION

MONTGOMERY OFFICE 64 North Union Street, Suite 559 Montgomery, Alabama 36104 Office: (334) 242-3467

Fax: (334) 353-1603

MICHAEL M. WEATHERS

CHIEF ENFORCEMENT OFFICER 95

CARTER HENDRIX

ASSISTANT CHIEF 96

JONATHAN STONE

ASSISTANT CHIEF 97

MICHAEL EAST

CAPTAIN 99

BEN MONTGOMERY

SERGEANT 98

RADIO COMMUNICATIONS UNIT (334) 242-3981 OPERATION GAME WATCH

1-800-272-GAME to report violators

DIST	RICT I	email: dcnr.d1wff@dcnr.alabama.gov
101	CAPTAIN WENDELL FULKS, SUPP	ERVISOR
	21453 Harris Station Rd., Tanner 35671	-3308
	Fax (256) 340-0402	
102	Lieutenant Bryan Fisher, Assistant Su	pervisorFAYETTE
103	Lieutenant Jonathon Bartlett, Assistan	nt Supervisor
105	Officer Chad Howell	COLBERT
108	Officer Joshua Barber	FRANKLIN
109	Vacant	FRANKLIN
112	Officer Jacob Young	LAWRENCE
113	Vacant	
114	Officer Jarrod Poole	LAUDERDALE
115	Officer Brad Hasamear	LAUDERDALE
117	Officer Rodney Knight	<i>MARION</i>
118	Officer Kyle Wright	
120	Officer Ernie Stephens	
121	Vacant	
123	Sergeant Travis Gray	<i>LIMESTONE</i>
124	Vacant	<i>LIMESTONE</i>
126	Officer Luke Lemley	<i>MADISON</i>
127	Vacant	
129	Officer Chris Champion	
130	Vacant	

DIST	RICT I (Cont.)	
132	Sergeant Curt Porter	FAYETTE
134	Vacant	
135	Vacant	LAMAR
136	Vacant	LAMAR
137	Vacant	
138	Sergeant Phil Miller	WALKER
139	Officer Toby Lucas	
141	Vacant	
142	Officer Kyla Holland	
1 12	·	
		d2wff@dcnr.alabama.gov
201	CAPTAIN JIM KIRKLAND, SUPERVISOR	
	4101 Alabama Hwy. 21 North, Jacksonville 36265	
	Fax (256) 435-2143	
202	Lieutenant Greg Elrod, Assistant Supervisor	<i>DEKALB</i>
203	Lieutenant Jerry Fincher, Assistant Supervisor	<i>TALLADEGA</i>
205	Officer Kevin Holsonback	
206	Vacant	DEKALB
208	Officer Matt Moran	JACKSON
209	Officer Scott Kellenberger	
211	Officer Kevin Kirby	
212	Officer Thomas Bobo	
214	Vacant	
215	Vacant	
217	Vacant	
218	Officer Ben Kiser	
220	Officer Jody Yancey	
221	Officer Brad Simpson	
222	Officer William Roche	
223	Vacant	
226	Officer Thomas Traylor	
227	Officer David McGill	RANDOLFII
229		
230	VacantOfficer Deborah Dixon	
235		
	Officer Jason Bassett	
236	Sergeant Chris Cross	
238	Vacant	
239	Officer Greg Gilliland	
240	Officer Marcus Rowell	
241	Vacant	
242	Officer Ryan O'Meara	
243	Vacant	
244	Officer John Davidson	CHAMBERS
245	Vacant	<i>CHAMBERS</i>
DIST	RICT III email: denr.	d3wff@dcnr.alabama.gov
301	CAPTAIN TODD DRAPER, SUPERVISOR	as
201	8211 McFarland Blvd, Northport 35476-0305	
	Fax (205) 333-2900	Office (205) 339-5716
302	Lieutenant Joe Goddard, Assistant Supervisor	$H\Delta IF$
303	Lieutenant Kerry Bradford, Assistant Supervisor	
305	Officer Cydne Bolden	
303	Officer Cyulic Dulucii	JEFTEKSON

306	RICT III (Cont.)	
	Officer George Wiggin	JEFFERSON
308	Officer Clifford Quinn	TUSCALOOSA
309	Officer Sandi Stanley	TUSCALOOSA
311	Officer Dwight Thrasher	GREENE
312	Sergeant Steve Naish	GREENE
314	Vacant	HALE
315	Officer Devon DeJernett	HALE
319	Vacant	PICKENS
320	Officer Joey Richardson	PICKENS
323	Vacant	SUMTER
324	Officer Jeff Shaw	SUMTER
326	Vacant	BIBB
329	Officer Clint Tyus	
330	Officer Shannon Calfee	CHILTON
332	Vacant	
333	Sergeant Joe P. Johnston	<i>DALLAS</i>
336	Officer Brett Makemson	<i>PERRY</i>
337	Officer Katie Brown	<i>PERRY</i>
338	Officer Drake Hayes	SHELBY
339	Officer Shawn Nixon	
340	Sergeant Jason McHenry	
341	Officer Christopher Hill	
342	Vacant	
343	Officer Nick Cochran	LOWNDES
DIST	RICT IV email: dcnr.d4wf	f@dcnr.alabama.gov
401	CAPTAIN HEATH WALLS, SUPERVISOR	_
	3520 Plaza Drive, Enterprise 36330	
	Fax (334) 347-9030	Office (334) 347-9467
402	Lieutenant Randall Lee, Assistant Supervisor	
403	Lieutenant Grady Myers, Assistant Supervisor	
405	Officer Wes Croy	LEE
406	Vacant	<i>LEE</i>
407	Officer Shane Jerkins	
407		
408	Vacant	ELMORE
408 409	Vacant Officer Blair Sistrunk	ELMORE MACON
408 409 410	Vacant Officer Blair Sistrunk Sergeant Keith Mann	ELMORE MACON MACON
408 409 410 411	VacantOfficer Blair SistrunkSergeant Keith MannOfficer Kirk Smith	BLMOREMACONMACONMONTGOMERY
408 409 410 411 412	Vacant	BLMOREMACONMACONMONTGOMERYMONTGOMERY
408 409 410 411 412 413	Vacant	ELMOREMACONMACONMONTGOMERYMONTGOMERYRUSSELL
408 409 410 411 412 413 414	Vacant	ELMOREMACONMACONMONTGOMERYMONTGOMERYRUSSELLRUSSELL
408 409 410 411 412 413 414 417	Vacant	ELMOREMACONMACONMONTGOMERYMONTGOMERYRUSSELLRUSSELLBULLOCK
408 409 410 411 412 413 414 417 418	Vacant Officer Blair Sistrunk Sergeant Keith Mann Officer Kirk Smith Sergeant Vance Wood Officer Aaron Green Officer J. Mark Jolly. Officer Howard Andrade Sergeant William Freeman	ELMOREMACONMONTGOMERYMONTGOMERYRUSSELLRUSSELLBULLOCKBULLOCK
408 409 410 411 412 413 414 417 418 420	Vacant	ELMOREMACONMONTGOMERYMONTGOMERYRUSSELLRUSSELLBULLOCKBULLOCKBULLOCKCRENSHAW
408 409 410 411 412 413 414 417 418 420 421	Vacant	ELMOREMACONMONTGOMERYMONTGOMERYRUSSELLRUSSELLBULLOCKBULLOCKBULLOCKPIKE
408 409 410 411 412 413 414 417 418 420 421 424	Vacant	ELMOREMACONMACONMONTGOMERYMONTGOMERYRUSSELLRUSSELLBULLOCKBULLOCKBULLOCKPIKEBARBOUR
408 409 410 411 412 413 414 417 418 420 421 424 425	Vacant Officer Blair Sistrunk Sergeant Keith Mann Officer Kirk Smith Sergeant Vance Wood Officer Aaron Green Officer J. Mark Jolly Officer Howard Andrade Sergeant William Freeman Officer Brad Gavins Officer K. Blake Nowling Officer Johnny Johnson Jr Officer Dan Quincey	ELMOREMACONMONTGOMERYMONTGOMERYRUSSELLRUSSELLBULLOCKBULLOCKCRENSHAWPIKEBARBOURBARBOUR
408 409 410 411 412 413 414 417 418 420 421 424 425 427	Vacant Officer Blair Sistrunk Sergeant Keith Mann Officer Kirk Smith Sergeant Vance Wood Officer Aaron Green Officer J. Mark Jolly Officer Howard Andrade Sergeant William Freeman Officer Brad Gavins Officer K. Blake Nowling Officer Johnny Johnson Jr Officer Dan Quincey Officer Ryan Rhodes	ELMOREMACONMONTGOMERYMONTGOMERYRUSSELLBULLOCKBULLOCKCRENSHAWPIKEBARBOURBARBOURCOVINGTON
408 409 410 411 412 413 414 417 418 420 421 424 425 427 429	Vacant	ELMOREMACONMONTGOMERYMONTGOMERYRUSSELLBULLOCKBULLOCKCRENSHAWPIKEBARBOURBARBOURCOVINGTONCOFFEE
408 409 410 411 412 413 414 417 418 420 421 424 425 427	Vacant Officer Blair Sistrunk Sergeant Keith Mann Officer Kirk Smith Sergeant Vance Wood Officer Aaron Green Officer J. Mark Jolly Officer Howard Andrade Sergeant William Freeman Officer Brad Gavins Officer K. Blake Nowling Officer Johnny Johnson Jr Officer Dan Quincey Officer Ryan Rhodes	

DIST	RICT IV (Cont.)	
433	Officer Tim Ward	GENEVA
437	Vacant	DALE
438	Officer Joe Carroll	HENRY
442	Officer Stacy Lush	HOUSTON
DIST	RICT V email: dcnr.	d5wff@dcnr.alabama.gov
501	CAPTAIN DON REAVES, SUPERVISOR	wii(a)deiii.aiabaiiia.gov
301	30571 Five Rivers Blvd., Spanish Fort 36527	
	Fax (251) 621-1489	Office (251) 626-5474
502	Lieutenant Daniel Boutwell, Assistant Supervisor	MONROF
503	Lieutenant Jimmy Postma, Assistant Supervisor	
505	Vacant	
506	Vacant	
507	Vacant	
510	Vacant	
511	Vacant	
512	Officer Wes Weaver	
514	Officer Anthony Hinson	
515	Officer Jonathan Howard	
517	Officer Bill Spinks	
518	Sergeant Micky Tait	
520	Officer Corey Price	
521	Sergeant Kevin Hill	
526	Vacant	
527	Officer Isaac Ward	
530	Officer Adam Johnson	
533	Vacant	
534	Sergeant Jim Daugherty	
536	Officer Harley Busby	
537	Officer Wayne Leonard	
538	Officer Jeffrey Nimmer	
539	Officer Nate Foster	BUILER
HUN	TER EDUCATION	
755	MARISA FUTRAL, COORDINATOR	
, , ,	64 North Union Street, Suite 514, Montgomery, 361	30
	Fax: (334) 242-3032	
756	Stuart R. Goldsby, Distreit Coordinator	
, 00	1000 23rd Street S.W., Cullman, 35057	
	Office: (256) 737-8732	
757		DISTRICT 2
757	4104 Alabama Hwy 21 North., Jacksonville, 36265	
	Office: (256) 435-1642	
758	Vacant, District Coordinator	DISTRICT 3
750	8211 McFarland Blvd. West, Northport, 35476	
	Office: (205) 339-5716	
759	Michael Bloxom, District Coordinator	DISTRICT 4
, 57	64 North Union Street Suite 514, Montgomery, 361	
	Office: (334) 242-3868	50
760	Daniel Musselwhite, District Coordinator	DISTRICT 5
, 00	30571 Five Rivers Blvd., Spanish Fort, 36527	DISTRICT J
	Office: (251) 626-5474	
	Office. (231) 020-37/7	

SPEC	CIAL TASK FORCE		
106	Officer Darryl Askew	111	Officer Johnny Johnson
246	Officer James Altiere	247	Officer Joel Glover
422	Officer Jerry Jinright	435	Officer Lowell Williams
436	Officer Mike Heath	439	Officer Larry Doster
525	Officer Steve Schrader		
FEDERAL GAME AGENTS Matt Haney, U.S. Fish & Wildlife Service, LE 1208 B Main Street, Daphne 36526 Telephone(251) 441-5787			
	<u>USDA - WII</u>	LDLIFE DA	MAGE
	Ken Gruver		
	602 Duncan Drive, Aubur	n University	36849
	Telephone		(334) 844-5674

FISHERIES SECTION

MONTGOMERY OFFICE

64 North Union Street, Suite 551 Montgomery, Alabama 36104 Office: (334) 242-3471

Fax: (334) 242-2061

CHRIS GREENE

CHIEF

DAMON ABERNETHY

ASSISTANT CHIEF (RESEARCH)

MATTHEW MARSHALL

ASSISTANT CHIEF (MANAGEMENT)

<u>DISTRICT I</u>		
PHIL EKEMA, SUPERVISOR		
21453 Harris Station Rd., Tanner 35671		
Fax: (256) 340-0402 Office: (256) 353-2634		
Heath Haley, Biologist II		
Ken Wood, Biologist AideOffice: (256) 353-2634		
MUSSEL MANAGEMENT		
JEFF GARNER, SUPERVISOR		
350 Co. Road 275, Florence 35633Office: (256) 767-7673		
DISTRICT II		
MICHAEL HOLLEY, SUPERVISOR		
1930 Fish Hatchery Road, Eastaboga 36260		
Fax: (256) 831-2686 Office: (256) 831-6860		
Nathan Aycock, Biologist IIOffice: (256) 831-6860		
Kevin Baswell, Biologist AideOffice: (256) 831-6860		
DISTRICT III		
CHRIS MCKEE, SUPERVISOR		
8211 McFarland Blvd, Northport, 35476		
Fax: (205) 333-2900Office: (205) 339-5716		
VACANT, Biologist IIOffice: (205) 339-5716		
VACANT, Biologist AideOffice: (205) 339-5716		
DISTRICT IV		
KEN WEATHERS, SUPERVISOR		
3520 Plaza Drive, Enterprise 36330		
Fax: (334) 347-9030		
Rob Andress , Biologist II Office: (334) 347-9467		
Graves Lovell, Biologist IIOffice: (334) 844-8959		
Rob McCarter, Biologist AideOffice: (334) 347-9467		

VACANT, SUPERVISOR	
30571 Five Rivers Blvd., Spanish Fort 36527	1
Fax: (251) 621-1489	
Thomas Purcell, Biologist II	
Lindsay Daw, Biologist Aide	
•	011100 (201) 020 0100
HATCHERIES SUPERVISOR	INTIGOR
BRIAN RINEHARD, HATCHERIES SUPE	RVISOR
1930 Fish Hatchery Road, Eastaboga 36260	0.00 (0.50) 0.21 (0.60
Fax: (256) 831-2686	Office: (256) 831-6860
EASTABOGA FISH HATCHERY	
SPENCER TRUITT, BIOLOGIST AIDE SE	ENIOR
1930 Fish Hatchery Road Eastaboga 36260	
Fax: (256) 831-2686	Office: (256) 831-6860
Nathan Ford, Biologist Aide	
Brad Reaves, Biologist Aide	Office: (256) 831-6860
MARION FISH HATCHERY	
BILL STARK, ASSISTANT HATCHERY SU	IPERVISOR
36 Bass Drive, Marion 36756	TERVISOR
Fax: (334) 683-4289	Office: (334) 683-6550
Brad Bamberg, Biologist Aide Sr	
Don Boyle, Biologist Aide Sr	
Thomas Pope, Biologist Aide	
Richard Devours, Biologist Aide	
Wade Taylor, Biologist Aide	
Blake Bamberg, Biologist Aide	Office: (334) 683-655(
Maurice Winton, Biologist Aide	
Sylvia Pitts, Biologist Aide	
	011100. (33 1) 003 0330
CARBON HILL FISH HATCHERY	
KYLE BOLTON, BIOLOGIST II	
368 Second Ave., Carbon Hill 35549	
Boake Wilds, Utility Laborer	Office: (334) 239-1050
STATE LAKES	
VACANT, SUPERVISOR	
64 North Union Street, Suite 551, Montgome	ery 36104
Fax: (334) 242-2061	
Jonathan Brown, Biologist II	
William Parrett, Carpenter	
Rodney McVay, Biologist Aide	
ALABAMA AQUATIC BIODIVERSITY CENTER	<u> </u>
PAUL JOHNSON, SUPERVISOR	
2200 Hwy 175, Marion 36756	Off (224) (22 500)
Fax: (334) 683-5082	
Michael Buntin, Biologist II.	
Jesse Holifield, Biologist Aide Sr	
Thomas Tarpley, Biologist Aide Sr	Office: (334) 683-5000

DISTRICT V

ENVIRONMENTAL AFFAIRS
TODD FABIAN, SUPERVISOR
64 North Union Street, Suite 546, Montgomery 36104
Fax: (334) 242-2061
FISHERIES DEVELOPMENT
KEITH HENDERSON, SUPERVISOR
64 North Union Street, Suite 551, Montgomery 36104
Fax: (334) 242-2061 Office: (334) 353-748
Steve E. Taylor, Building Maint.Spvr Office: (334) 683-645
Michael Hale, Equipment Operator IIIOffice: (334) 683-645
David Bell , CarpenterOffice: (334) 683-645
AQUATIC EDUCATION
Kasie McKee, Biologist II Office: (205) 339-571
8211 McFarland Blvd., Northport 35476
Brandon Holloway, Biologist AideOffice: (205) 339-571
RIVERS AND STREAMS FISHERIES
STEVEN J. RIDER, SUPERVISOR
64 North Union Street, Suite 551, Montgomery 36104
Fax: (334) 242-2061 Office: (334) 850-612
Jason Dattilo, Biologist IIOffice: (334) 296-046
Travis Powell, Biologist Aide Sr Office: (334) 850-250
Greg Miles, Biologist AideOffice: (334) 202-844
AOUATIC NUISANCE SPECIES
DAVE ARMSTRONG, SUPERVISOR
21453 Harris Station Road, Tanner, 35671
Fax: (256) 340-0402
VACANT, Biologist AideOffice: (256) 353-26.
• Fichiti, Diviogist Aide

WILDLIFE SECTION

MONTGOMERY OFFICE 64 North Union Street, Suite 584 Montgomery, Alabama 36104 Office: (334) 242-3469 Fax: (334) 242-3032

W. KEITH GAULDIN CHIEF

CHRIS SMITH

ASSISTANT CHIEF OPERATIONS

AMY SILVANO

ASSISTANT CHIEF RESEARCH

	DISTRICT I	
150	JUD EASTERWOOD, SUPERVISING WILDLIFE BIOLOGIST	
	21453 Harris Station Road, Tanner, 35671-9716	
	Fax: (256) 340-0402(256) 353-26	634
155	Kevin Pugh, Area Wildlife Biologist	HY
	21453 Harris Station Road, Tanner, 35671-9716 BLACK WARRIO	OR
	Office: (256) 353-2634	
	Courtenay Conring, Area Wildlife BiologistFREEDOM HIL	
	4200 White Pike, Cherokee, 35616-3911 <i>LAUDERDALE, RIVERT</i>	
	Office: (256) 353-2634 & SEVEN-MILE ISLA	
	Drew Able, Area Wildlife BiologistSWAN CRE	EK
	21453 Harris Station Road, Tanner, 35671-9716 MALLARD-FOX CRE	EK
	Office: (256) 353-2634	
	DISTRICT II	
	STEVE BRYANT, SUPERVISING WILDLIFE BIOLOGIST	
	4101 Alabama Highway 21 North, Jacksonville, 36265	
	Fax: (256) 435-2143Office: (256) 435-54	422
255	Brandon Howell, Area Wildlife Biologist MARTIN CHA, LITTLE RIV	
	1639 Joseph Springs Rd, Anniston, 36027 CHOCCOLOCCO	
	Office: (256) 435-5422	
	Austin LeCroy, Supervising Wildlife Biologist JACKSON CO AR	<i>EA</i>
	234 County Road 141, Hollywood, 35752 Crow Creek SC)A
	Office: (256) 437-2788	
	Brae Buckner, Area Wildlife BiologistJAMES D. MARTIN - SKYLI	NE
	37 County Road 243, Scottsboro, 35768-5222	
	Office: (256) 587-3114	
	Landon Johnson, Area Wildlife Biologist	
	444 Chapman Rd., Goodwater, 35072 COC)SA
	Office: (256) 435-5422	

	DISTRICT III
	JEFF MAKEMSON, SUPERVISING WILDLIFE BIOLOGIST
	8211 McFarland Boulevard West, Northport, 35476
	Fax: (205) 333-2900Office: (205) 339-5716 Drew Tincher , Area Wildlife Biologist
	10949 County Rd. 50, Moundville, 35474
	Office: (205) 371-6375
	Dalton Bray, Area Wildlife Biologist
	227 Ridgeland Farm Road, Lowndesboro, 36752
	Office: (205) 339-5716
370	Chas Moore, Area Wildlife Biologist
	P O Box 318, Calera, 35040 <i>CAHABA RIVER</i> Office: (205) 339-5716
	Justin Gilchrist, Area Wildlife Biologist
	1105 Bailey Drive, Demopolis, 36732 Cedar Creek SOA
	Office: (334) 289-8030 Portland Landing SOA
	Dalton Bray, Biologist Aide SrCHARLES D. KELLEY- AUTAUGA
	2119 Co Rd 57, Prattville, 36067
	Office: (205) 339-5716
	DISTRICT IV
	ADAM PRITCHETT, SUPERVISING WILDLIFE BIOLOGIST
	3520 Plaza Drive, Enterprise, 36330
451	Fax: (334) 347-9030
151	3520 Plaza Drive, Enterprise, 36330 Uchee Creek SOA
	Office: (334) 347-1298
460	Griff Johnson, Area Wildlife Biologist
	1119 Forest Area Road, Kinston, 36453 GENEVA & BOGGY HOLLOW
	Office: (334) 898-7013 Carl Childree, Biologist Aide Sr
	188 Christa Drive, Midway, 36053
	Office: (334) 529-3222
	<u>DISTRICT V</u> CHRIS NIX, SUPERVISING WILDLIFE BIOLOGIST
	30571 Five Rivers Boulevard, Spanish Fort, 36527
	Fax: (251) 621-1489Office: (251) 626-5474
	Jared Knight, Area Wildlife Biologist GRAND BAY, UPPER DELTA
	30571 Five Rivers Boulevard, Spanish Fort, 3652 MOBILE-TENSAW
560	Office: (251) 626-5474 Thomas Harms, Area Wildlife Dialogist PERDIDO RIVER
300	Thomas Harms , Area Wildlife Biologist
	Office: (251) 626-5474
575	Bruce Todd, Area Wildlife BiologistFred T. Stimpson SOA
	P O Box 933, Jackson, 36545 Upper State SOA
	Office: (251) 626-5474
	CONSERVATION OUTREACH
	MARIANNE HUDSONMONTGOMERY
	64 North Union Street, Suite 584, Montgomery, 36130
	Office: (334) 242-3469

FOREST MANAGEMENT Sandy Harris, Forester
Office: (334) 242-3469 Mark Bales, Forester
NON-GAME WILDLIFE Carrie Threadgill, COORDINATOR 64 North Union Street, Suite 584, Montgomery, 36104 Office (334) 242-3469 Roger Clay, Wildlife Biologist
Office: (256) 308-2517 Mercedes Bartkovich, Wildlife Biologist
TECHNICAL ASSISTANCE VACANT, COORDINATOR 501-B 4 th Street S W, Cullman, 35055 Office: (256) 280-5009 Matt Brock, Wildlife Biologist
Office: (334) 549-3032 Brian Grice, Wildlife Biologist
Office: (334) 321-1541 Amber Baker, Wildlife Biologist
VACANT, Wildlife Biologist
1177 Andrews Ave. Suite B-2. Ozark, 36360 Office: (334) 850-1746
DEER PROGRAM Chris Cook, COORDINATOR 8211 McFarland Blvd. West, Northport, 35476 Office: (205) 339-5716 Fax: (205) 333-2900

MIGRATORY GAME BIRD PROGRAM

Seth Maddox, *COORDINATOR* P. O. Box 301457, Montgomery, 36130

Office: (334) 242-3469 Fax: (334) 242-3032

UPLAND GAME BIRD PROGRAM

Steven Mitchell, COORDINATOR
P. O. Box 301457, Montgomery, 36130

Office: (334) 242-3469 Fax: (334) 242-3032

STATE LANDS DIVISION

MONTGOMERY OFFICE 64 North Union Street, Suite 464 Montgomery, Alabama 36104 Office: (334) 242-3484 Fax: (334) 242-0999

VACANT CHIEF

1220	Officer Trent Danley, North Alabama (334) 239-1476
1233	Officer Brandon Hunnicut, North Alabama (256) 947-8387
1229	Officer Shaun Powell, Central Alabama (251) 202-1249
1232	Officer David Hopper, Central Alabama (205) 288-5978
1260	Officer Bill Mason, Lawley Forver Wild Field Trial Area (334) 624-9952
1211	Officer Kris Drobisch, South Alabama (334) 534-1842BALDWIN
1231	Officer Jeremy Doss, South Alabama (251) 404-3919
1230	Officer Collin Roberts, South Alabama (251) 424-0881BALDWIN

"... THE COMMISSIONER ... SHALL PUBLISH IN PAMPHLET FORM FOR GENERAL DISTRIBUTION ALL LAWS TOGETHER WITH SUCH RULES AND REGULATIONS RELATING TO GAME, BIRDS, FISH, FURBEARERS, SEAFOODS AND OTHER MATTERS OVER WHICH SUCH COMMISSIONER . . . HAS AUTHORITY OR SUPERVISION. SUCH PAMPHLET SO PUBLISHED SHALL BE RECEIVED IN EVIDENCE WITHOUT FURTHER PROOF OF SUCH RULES AND REGULATIONS IN ANY COURT OF THIS STATE "

Code of Alabama 1975, Section 9-2-8

<u>NOTE</u>: For convenience, Game and Fish Laws and Game, Fish, Furbearer and Other Wildlife Regulations are available online at outdooralabama.com.

GAME AND FISH DIVISION NAME CHANGE TO DIVISION OF WILDLIFE AND FRESHWATER FISHERIES

Act No. 99-637, passed by the Alabama Legislature, renamed the Game and Fish Division of the Department of Conservation and Natural Resources, the Division of Wildlife and Freshwater Fisheries. Pursuant to this Act, wherever reference is made in these regulations to the Game and Fish Division or the Division of Game and Fish, the reference should be construed to refer to Division of Wildlife and Freshwater Fisheries.

DEFINITION OF HUNTING

Hunting includes pursuing, shooting, killing, capturing and trapping wild animals, wild fowl, wild birds, and all lesser acts, such as disturbing, harrying or worrying, or placing, setting, drawing, or using any device used to take wild animals, wild fowl, wild birds, whether they result in taking or not, and includes every act of assistance to any person in taking or attempting to take wild animals, wild fowl, or wild birds.

REGULATIONS OF THE DEPARTMENT OF CONSERVATION AND NATURAL RESOURCES

DIVISION OF WILDLIFE AND FRESHWATER FISHERIES

STATE OF ALABAMA

MONTGOMERY COUNTY

Pursuant to the provisions of Section 9-2-8, Code of Alabama 1975, I do hereby publish the official 2020-2021 pamphlet of the following regulations of the Division of Wildlife and Freshwater Fisheries of the State of Alabama, Department of Conservation and Natural Resources. These regulations have been promulgated pursuant to the authority of Title 9 of the Code of Alabama 1975, or other laws of the State of Alabama. Any person, firm, corporation or association so violating or attempting to violate any of these regulations or any part of same, shall, upon conviction, be subject to the penalty or penalties as provided for by the Code of Alabama, 1975, Section 9-1-4, or as otherwise specifically provided for by the laws of the State of Alabama.

Christopher M. Blankenship Commissioner

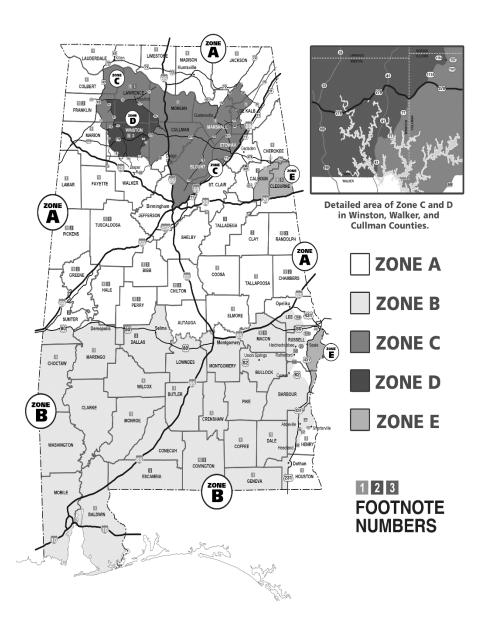
Department of Conservation and Natural Resources

220-2-.01 **2020-2021 Hunting Seasons**

The following 2020-2021 hunting seasons, in accordance with the below-stated times, places, manner, and means, are hereby established:

(A) DEER

- **ANTLERED BUCKS** are defined as those male deer with bare antlers visible above the natural hairline.
- **UNANTLERED DEER** are defined as all deer without bony antlers visible above the natural hairline.
- WHITE-TAILED ANTLERED BUCK LIMIT Three for each hunter during all combined seasons, one for each day. One of the three must have at least 4 antler points 1" or longer on one antler (except for Barbour County). A point is defined as an antler projection of at least one inch in length from base to tip. Main beam tip shall be counted as a point regardless of length. EXCEPTIONS:
 - (1) BARBOUR COUNTY ANTLER RESTRICTION white-tailed deer antlered bucks must have a minimum of three points on one side (except on the statewide special youth deer hunting dates during which any antlered buck may be taken).
 - (2) WILDLIFE MANAGEMENT AREA (WMA) BONUS BUCK One for each hunter during all combined bonus buck hunt dates will be allowed to be harvested from a selected collection of WMA's on specific hunt dates depicted on the WMA map permits that will not count towards a hunter's State three buck limit. Must be validated at WMA check station by WFF personnel.
- WHITE-TAILED UNANTLERED DEER LIMIT During the Unantlered Deer Gun, Special Muzzleloader, Bow and Arrow, and Special Youth (under 16) Seasons, one unantlered deer may be taken each day in addition to one antlered buck each day. See Special Exception #3 for selected areas with one deer each day limit on U.S. Forest Service Lands.
- SPECIAL YOUTH (UNDER 16) DEER HUNTING Statewide, (includes all Privately Owned, Leased Lands and Open Permit Public Lands (except Wildlife Management Areas) in Zones A, B & C November 13 16 and in Zones D & E October 30 November 2. Dog hunting in those counties or parts of counties where and how it is allowed during the regular dog deer hunting season. Same legal arms and ammunition apply as in Deer season, in accordance with Rule 220-2-.119. See the 2020 2021 Wildlife Management Area Map Permits for youth deer hunting dates and other information.
- SPECIAL EXCEPTIONS: If notes 1, 2 or 3 appear by the county listed, see the special exceptions at the end of this chart. Note (1) relates to dog deer hunting. Note (2) relates to U.S. Corp of Engineers Lands. Note (3) relates to National Forest Service Lands.



DEER SEASON ZONES:

ZONE A (see map): Those areas with the following boundaries: beginning at the intersection of the Alabama/Mississippi state line and US Hwy 80 in Sumter County follow US Hwy 80 east to the US Hwy 80 Bypass and Alabama River; upstream along the Alabama River to I- 65; south along I-65 to the intersection with I-85; north along I-85 to AL Hwy 169 (exit 60); south along AL Hwy 169 to AL Hwy 1/US Hwy 431; south along AL Hwy 1/US Hwy 431 to AL Hwy 26; west along AL Hwy 26 to Russell County Rd 65; south along Russell County Rd 65 to Russell County Rd 4; west along Russell County Rd 4 to Russell County Rd 49; south along Russell County Rd 49 to US Hwy 82; east along US Hwy 82 to the Chattahoochee River; south along the Chattahoochee River to AL Hwy 10; west along AL Hwy 10 to Henry County Rd 57; south along Henry County Rd 57 to Henry County Rd 99; south along Henry County Rd 99 to US Hwy 431; south along US Hwy 431 to Ross Clark Circle (bypass around Dothan); east along Ross Clark Circle to US Hwy 231 to the Alabama/Florida state line; East along Alabama/Florida state line to Chatahoochee River; north along Chattahoochee River to US Hwy. 82; west on US Hwy. 82 to US Hwy. 431; north on US Hwy. 431 to US Hwy. 280; east on US Hwy. 280 to Alabama/Georgia state line; north along Alabama/Georgia state line to Interstate 20; west on Interstate 20 to AL Hwy. 21; north along AL Hwy. 21 to US Hwy. 278; east along US Hwy 278 to Alabama/Georgia state line; north along Alabama/Georgia state line to Alabama/Tennessee state line; west along Alabama/Tennessee state line to Alabama/Mississippi state line; south along Alabama/Mississippi state line ending at US Hwy. 80.

ZONE B (see map): Those areas south or west of a line described as: Beginning at the intersection of the Mississippi state line and US Hwy 80 in Sumter County follow US Hwy 80 east to the US Hwy 80 Bypass and Alabama River; upstream along the Alabama River to I-65; south along I-65 to the intersection with I-85; north along I-85 to AL Hwy 169 (exit 60); south along AL Hwy 169 to AL Hwy 1/US Hwy 431; south along AL Hwy 1/US Hwy 431 to AL Hwy 26; west along AL Hwy 26 to Russell County Rd 65; south along Russell County Rd 65 to Russell County Rd 4; west along Russell County Rd 4 to Russell County Rd 49; south along Russell County Rd 49 to US Hwy. 82; east along US Hwy 82 to US Hwy. 431; south along the US Hwy. 431 to US Hwy. 82; east along US Hwy. 82 to the Chattahoochee River; south along the Chattahoochee River to AL Hwy 10; west along AL Hwy 10 to Henry County Rd 57; south along Henry County Rd 57 to Henry County Rd 99; south along Henry County Rd 99 to US Hwy 431; south along US Hwy 431 to Ross Clark Circle (bypass around Dothan); east along Ross Clark Circle to US Hwy 231; south along US Hwy 231 to the Alabama/Florida state line; west along the Alabama/Florida state line to the Alabama/Mississippi state line, north along the Alabama/Mississippi state line ending at US Hwy. 80.

ZONE C (see map): Those areas of Blount, Colbert, Cullman, Dekalb, Etowah, Jackson, Jefferson, Lawrence, Morgan, Marshall, St. Clair, Walker and Winston Counties with the following boundaries: beginning at the intersection of US Hwy. 431 and AL Hwy. 79 in Marshall County; north on US Hwy. 431 to Paint Rock

River; Paint Rock River (Marshall County/Madison County line) West to Tennessee River; west on Tennessee River to US Hwy 43; south on US Hwy 43/13; continue south on AL Hwy 13 to the intersection of AL Hwy. 195 in Haleyville (Winston County); north on AL Hwy 195 to Winston County Road 93; north on Franklin County Road 93 to Franklin County Road 81; north on Franklin County Road 81 to Franklin County Road 83; north on Franklin County Road 83 to AL Hwy. 24; east on Alabama Hwy. 24 to intersection with AL Hwy. 157 at Moulton; south on AL Hwy. 157 to Cullman County Road 1114; south on Cullman County Road 1114 to US Hwy. 278 in Jones Chapel; west on US Hwy. 278 to Helicon Road (Winston County Road 77); west on Helicon Road (Winston County Road 77) to Winston County Road 41 in Arley; south on Winston County Road 41 to Sipsey Fork; south on Sipsey Fork to US Hwy. 69; north on US Hwy. 69 to Interstate 65; south on Interstate 65 to Interstae 59; north on Interstate 59 to US Hwy. 11; north on US Hwy. 11 to AL Hwy. 68; west on AL Hwy. 68 to AL Hwy. 227; north on AL Hwy. 227 to AL Hwy. 75; north on AL Hwy. 75 to AL Hwy. 35; north on AL Hwy. 35 to US Hwy. 72; west on US Hwy 72 to AL Hwy. 279; south on AL Hwy. 279 to AL Hwy. 79; south on AL Hwy. 79; ending at the junction of US Hwy. 431 and AL Hwy. 79.

ZONE D (see map): Those areas of Cullman, Franklin, Lawrence, Morgan and Winston Counties with the following boundaries: beginning at the intersection of AL Hwy. 157 and AL Hwy. 24 at Moulton (Lawrence County); south on AL Hwy. 157 to Cullman County Road 1114; south on Cullman County Road 1114 to US Hwy. 278 in Jones Chapel; west on US Hwy. 278 to Helicon Road (Winston County Road 77); west on Helicon Road (Winston County Road 77) to Winston County Road 41 in Arley (Winston County); south on Winston County Road 41 to the Winston/Walker County line; West along the Winston/Walker County Line to AL Hwy. 5; north on AL Hwy. 5 to AL Hwy. 13 at Natural Bridge (Winston County); north on AL Hwy. 13 to AL Hwy. 195 in Haleyville (Winston County); north on AL Hwy. 195 to Winston County Road 93; north on Franklin County Road 93 to Franklin County Road 81; north on Franklin County Road 83 to AL Hwy. 24; east on AL Hwy. 24 ending at intersection with AL Hwy. 157 at Moulton (Lawrence County).

ZONE E (see map): Those areas of Barbour and Russell Counties with the following boundaries: begin at the intersection of US Hwy. 82 and US Hwy. 431 in Eufaula (Barbour County); north on US Hwy. 431 to US Hwy. 280; east on US Hwy. 280 to Chattahoochee River; South on Chattahoochie River to US Hwy. 82; west on US Hwy. 82 ending at intersection with US Hwy. 431; and those areas of Calhoun, Cherokee, and Cleburne Counties with the following boundaries: begin at the intersection of Interstate 20 and AL Hwy. 21: north on AL Hwy. 21 to US Hwy. 278; east on US Hwy. 278 to Alabama/Georgia state line; south along Alabama/Georgia state line to Interstate 20; west on Interstate 20 ending at intersection with AL Hwy. 21.

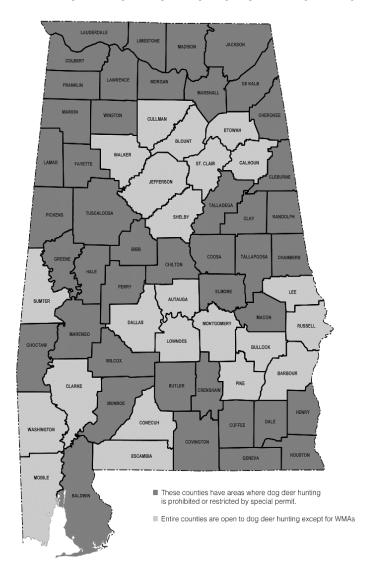
ZONE A		
Bow and Arrow-Stalk Hunting	Either Sex	Oct. 15, 2020 - Feb. 10, 2021
Special Muzzleloader and Air Rifle		
Privately Owned or Leased Lands and USFS Stalk Hunting Only (No Dogs)	Either Sex	Nov. 16, 2020 - Nov. 20, 2020
Gun Deer-Stalk Hunting		
Privately Owned or Leased Lands Only	Either Sex	Nov. 21, 2020 - Feb. 10, 2021
Open Permit Public Lands	Antlered Bucks Only	Nov. 21, 2020 - Feb. 10, 2021
	Either Sex	Dec. 12, 2020 - Jan. 1, 2021
Gun Deer-Dog Deer Hunting: Where Allowed		
Privately Owned or Leased Lands Only	Either Sex	Nov. 21, 2020 - Jan. 15, 2021
Open Permit Public Lands where Allowed	Antlered Bucks Only	Nov. 21, 2020 - Jan. 15, 2021
	Either Sex	Dec. 12, 2020 - Jan. 1, 2021

SPECIAL EXCEPTION: CALHOUN, CLAY, AND TALLADEGA COUNTIES

Other than Piney Woods/vory Mourtain area where dog hunting is prohibited in its entirety, no dog deer hunting on Monday, Tuesday or Wednesday of each week unless Thanksgiving Day, Christmas Day or New Year's Day falls on a Monday, Tuesday, or Wednesday, No other state or federal holidays are included in this exception. Dog deer hunting on Thursday and Friday until 2:00 p.m.; on weekends during legal shooting hours where allowed on USFS land in these counties. For a discription of the Piney Woods/vory Mountain area and further restrictions and information on hunting USFS lands, see special exception 3, page 25.

ZONE B		
Bow and Arrow-Stalk Hunting	Antlered Bucks Only	Oct. 15, 2020 - Oct. 24, 2020
	Either Sex	Oct. 25, 2020 - Feb. 10, 2021
Special Muzzleloader and Air Rifle		
Privately Owned or Leased Lands and USFS Stalk Hunting Only (No Dogs)	Either Sex	Nov. 16, 2020 - Nov. 20, 2020
Gun Deer-Stalk Hunting	T-200000 7000	
Privately Owned or Leased Lands Only	Either Sex	Nov. 21, 2020 - Feb. 10, 202
Open Permit Public Lands	Antlered Bucks Only	Nov. 21, 2020 - Feb. 10, 202
Com Door Door Book Househour Whose Allowed	Either Sex	Dec. 12, 2020 - Jan. 1, 202
Gun Deer-Dog Deer Hunting: Where Allowed Privately Owned or Leased Lands Only	Either Sex	Nov. 21, 2020 - Jan. 15, 202
Open Permit Public Lands where Allowed	Antiered Bucks Only	Nov. 21, 2020 - Jan. 15, 202
Open remiter abite canas where Anowed	Either Sex	Dec. 12, 2020 - Jan. 1, 202
ZONE C	Ertifici Sex	Dec. 12, 2020 3011. 1, 202
Bow and Arrow-Stalk Hunting	Either Sex	Oct. 15, 2020 - Feb. 10, 202
Special Muzzleloader and Air Rifle	Either Sex	Oct. 15, 2020 - Peb. 10, 202
Privately Owned or Leased Lands and USFS Stalk Hunting Only (No Dogs)	Either Sex	Nov. 16, 2020 - Nov. 20, 2020
Gun Deer-Stalk Hunting		
Privately Owned or Leased Lands Only	Antlered Bucks Only	Nov. 21, 2020 - Feb. 10, 202
	Either Sex	Nov. 21, 2020 - Nov. 29, 2020 and Dec. 19, 2020 - Jan. 1, 202
Open Permit Public Lands	Antlered Bucks Only	Nov. 21, 2020 - Feb. 10, 202
	Either Sex	Dec. 19, 2020 - Jan. 1, 202
Gun Deer-Dog Deer Hunting: Where Allowed		
Privately Owned or Leased Lands Only	Antlered Bucks Only	Nov. 21, 2020 - Jan. 15, 202
	Either Sex	Nov. 21, 2020 - Nov. 29, 2020 and Dec. 19, 2020 - Jan. 1, 202
Open Permit Public Lands where Allowed	Antiered Bucks Only	Nov. 21, 2020 - Jan. 15, 202
ZONE D	Either Sex	Dec. 19, 2020 - Jan. 1, 202
ZONE D		
Bow and Arrow-Stalk Hunting	Antlered Bucks Only	Oct. 1, 2020 - Jan. 27, 202
Special Muzzleloader and Air Rifle	Either Sex	Oct. 1, 2020 - Jan. 15, 202
Privately Owned or Leased Lands and USFS Stalk Hunting Only (No Dogs)	Either Sex	Nov. 2, 2020 - Nov. 6, 2020
Gun Deer-Stalk Hunting		
Privately Owned or Leased Lands Only	Antlered Bucks Only	Nov. 7, 2020 - Jan. 27, 202
	Either Sex	Nov. 21, 2020 - Nov. 29, 2020 and Dec. 19, 2020 - Jan. 1, 202
Open Permit Public Lands	Antlered Bucks Only	Nov. 7, 2020 - Jan. 27, 202
	Either Sex	Dec. 19, 2020 - Jan. 1, 202
Gun Deer-Dog Deer Hunting: Where Allowed		
Privately Owned or Leased Lands Only		
	Antlered Bucks Only	
	Either Sex	Nov. 21, 2020 - Nov. 29, 2020 and Dec. 19, 2020 - Jan. 1, 202
Open Permit Public Lands where Allowed	Either Sex Antiered Bucks Only	Nov. 21, 2020 - Nov. 29, 2020 and Dec. 19, 2020 - Jan. 1, 202 Nov. 7, 2020 - Jan. 1, 202
	Either Sex	Nov. 21, 2020 - Nov. 29, 2020 and Dec. 19, 2020 - Jan. 1, 202 Nov. 7, 2020 - Jan. 1, 202
ZONE E	Either Sex Antlered Bucks Only Either Sex	Nov. 21, 2020 - Nov. 29, 2020 and Dec. 19, 2020 - Jan. 1, 202 Nov. 7, 2020 - Jan. 1, 202 Dec. 19, 2020 - Jan. 1, 202
ZONE E	Either Sex Antlered Bucks Only Either Sex Antlered Bucks Only	Nov. 21, 2020 - Nov. 29, 2020 and Dec. 19, 2020 - Jan. 1, 202 Nov. 7, 2020 - Jan. 1, 202 Dec. 19, 2020 - Jan. 1, 202 Oct. 1, 2020 - Jan. 27, 202
ZONE E Bow and Arrow-Stalk Hunting	Either Sex Antlered Bucks Only Either Sex	Nov. 21, 2020 - Nov. 29, 2020 and Dec. 19, 2020 - Jan. 1, 202 Nov. 7, 2020 - Jan. 1, 202 Dec. 19, 2020 - Jan. 1, 202 Oct. 1, 2020 - Jan. 27, 202
ZONE E Bow and Arrow-Stalk Hunting Special Muzzleloader and Air Rifle	Either Sex Antlered Bucks Only Either Sex Antlered Bucks Only Either Sex	Nov. 21, 2020 - Nov. 29, 2020 and Dec. 19, 2020 - Jan. 1, 202 Nov. 7, 2020 - Jan. 1, 202 Dec. 19, 2020 - Jan. 1, 202 Oct. 1, 2020 - Jan. 27, 202 Oct. 1, 2020 - Jan. 15, 202
ZONIE E Bow and Arrow-Stalk Hunting Special Muzzleloader and Air Rifle Privately Owned or Leased Lands and USFS stalk Hunting Only (No Dogs)	Either Sex Antlered Bucks Only Either Sex Antlered Bucks Only	Nov. 21, 2020 - Nov. 29, 2020 and Dec. 19, 2020 - Jan. 1, 202 Nov. 7, 2020 - Jan. 1, 202 Dec. 19, 2020 - Jan. 12, 202 Oct. 1, 2020 - Jan. 15, 202
ZONE E Bow and Arrow-Stalk Hunting Special Muzzleloader and Air Rifle Privately Owned or Leased Lands and USFS stalk Hunting Only (No Dogs) Gun Deer-Stalk Hunting	Either Sex Antiered Bucks Only Either Sex Antiered Bucks Only Either Sex Either Sex	Nov. 21, 2020 - Nov. 29, 2020 and Dec. 19, 2020 - Jan. 1, 202 Nov. 7, 2020 - Jan. 1, 202 Dec. 19, 2020 - Jan. 1, 202 Oct. 1, 2020 - Jan. 27, 202 Oct. 1, 2020 - Jan. 15, 202
ZONE E Bow and Arrow-Stalk Hunting Special Muzzleloader and Air Rifle Privately Owned or Leased Lands and USFS stalk Hunting Only (No Dogs)	Either Sex Antlered Bucks Only Either Sex Antlered Bucks Only Either Sex Either Sex Either Sex Antlered Bucks Only	Nov. 21, 2020 - Nov. 29, 2020 and Dec. 19, 2020 - Jan. 1, 202 Nov. 7, 2020 - Jan. 1, 202 Dec. 19, 2020 - Jan. 1, 202 Oct. 1, 2020 - Jan. 27, 202 Oct. 1, 2020 - Jan. 15, 202 Nov. 2, 2020 - Nov. 6, 202
ZONIE E Bow and Arrow-Stalk Hunting Special Muzzleloader and Air Rifle Privately Owned or Leased Lands and USFS stalk Hunting Only (No Dogs) Gun Deer-Stalk Hunting Privately Owned or Leased Lands Only	Either Sex Antlered Bucks Only Either Sex Antlered Bucks Only Either Sex Either Sex Antlered Bucks Only Either Sex Either Sex	Nov. 21, 2020 - Nov. 29, 2020 and Dec. 19, 2020 - Jan. 1, 202 Nov. 7, 2020 - Jan. 1, 202 Dec. 19, 2020 - Jan. 2, 202 Oct. 1, 2020 - Jan. 15, 202 Oct. 1, 2020 - Jan. 15, 202 Nov. 2, 2020 - Nov. 6, 202 Nov. 7, 2020 - Jan. 27, 202 Nov. 7, 2020 - Jan. 27, 202
ZONE E Bow and Arrow-Stalk Hunting Special Muzzleloader and Air Rifle Privately Owned or Leased Lands and USFS Stalk Hunting Only (No Dogs) Gun Deer-Stalk Hunting	Either Sex Antlered Bucks Only Either Sex Antlered Bucks Only Either Sex Either Sex Either Sex Antlered Bucks Only	Nov. 21, 2020 - Nov. 29, 2020 and Dec. 19, 2020 - Jan. 1, 202 Nov. 7, 2020 - Jan. 1, 202 Dec. 19, 2020 - Jan. 1, 202 Oct. 1, 2020 - Jan. 27, 202 Oct. 1, 2020 - Jan. 15, 202 Nov. 2, 2020 - Nov. 6, 202
ZONE E Bow and Arrow-Stalk Hunting Special Muzzleloader and Air Rifle Privately Owned or Leased Lands and USFS Stalk Hunting Only (No Dogs) Gun Deer-Stalk Hunting Privately Owned or Leased Lands Only Open Permit Public Lands	Either Sex Antlered Bucks Only Either Sex Antlered Bucks Only Either Sex Either Sex Antlered Bucks Only Either Sex Antlered Bucks Only Either Sex Antlered Bucks Only	Nov. 21, 2020 - Nov. 29, 2020 and Dec. 19, 2020 - Jan. 1, 202 Nov. 7, 2020 - Jan. 1, 202 Dec. 19, 2020 - Jan. 1, 202 Oct. 1, 2020 - Jan. 27, 202 Oct. 1, 2020 - Jan. 15, 202 Nov. 2, 2020 - Nov. 6, 202
ZONE E Bow and Arrow-Stalk Hunting Special Muzzleloader and Air Rifle Privately Owned or Leased Lands and USFS stalk Hunting Only (No Dogs) Gun Deer-Stalk Hunting Privately Owned or Leased Lands Only	Either Sex Antlered Bucks Only Either Sex Antlered Bucks Only Either Sex Either Sex Antlered Bucks Only Either Sex Antlered Bucks Only Either Sex Antlered Bucks Only	Nov. 21, 2020 - Nov. 29, 2020 and Dec. 19, 2020 - Jan. 1, 202 Nov. 7, 2020 - Jan. 1, 202 Dec. 19, 2020 - Jan. 1, 202 Oct. 1, 2020 - Jan. 27, 202 Oct. 1, 2020 - Jan. 15, 202 Nov. 2, 2020 - Nov. 6, 202 Nov. 7, 2020 - Jan. 27, 202 Nov. 7, 2020 - Jan. 27, 202 Nov. 7, 2020 - Jan. 27, 202 Dec. 19, 2020 - Jan. 27, 202
ZONE E Bow and Arrow-Stalk Hunting Special Muzzleloader and Air Rifle Privately Owned or Leased Lands and USFS stalk Hunting Only (No Dogs) Gun Deer-Stalk Hunting Privately Owned or Leased Lands Only Open Permit Public Lands Gun Deer-Dog Deer Hunting: Where Allowed	Either Sex Antlered Bucks Only Either Sex Antlered Bucks Only Either Sex Either Sex Antlered Bucks Only Either Sex Antlered Bucks Only Either Sex Antlered Bucks Only Either Sex	Nov. 7, 2020 - Jan. 1, 202 Nov. 21, 2020 - Nov. 29, 2020 and Dec. 19, 2020 - Jan. 1, 202 Nov. 7, 2020 - Jan. 1, 202 Dec. 19, 2020 - Jan. 27, 202 Oct. 1, 2020 - Jan. 15, 202 Oct. 1, 2020 - Jan. 15, 202 Nov. 2, 2020 - Jan. 15, 202 Nov. 7, 2020 - Jan. 15, 202 Nov. 7, 2020 - Jan. 15, 202 Dec. 19, 2020 - Jan. 15, 202 Nov. 7, 2020 - Jan. 17, 202 Dec. 19, 2020 - Jan. 1, 202 Nov. 7, 2020 - Jan. 1, 202

DOG DEER HUNTING RESTRICTIONS AT A GLANCE



(1) DOG DEER HUNTING RESTRICTIONS:

Dog Deer Hunting Prohibited Except by Special Permit from the Department:

BALDWIN; CHAMBERS; CHOCTAW (that area south of AL Hwy. 10 and west of AL Hwy. 17 and north of County Road 18 from AL Hwy. 17 to County Road 14 then north of County Road 14 to the Mississippi state line); COLBERT (that area inside the following boundaries: from the intersection of the Natchez

Trace Parkway and US Hwy. 72 west along US Hwy 72 to the Mississippi State line, north along the Mississippi State line to the Tennessee River, east along the Tennessee River to the intersection of the Natchez Trace Parkway, south along the Natchez Trace Parkway to the intersection of US Hwy. 72); COOSA; COVINGTON (north of US Hwy. 84); ELMORE (that area inside the following boundaries: from the Coosa County/ Elmore County line at the east bank of Lake Jordan, to AL Hwy. 9, south along AL Hwy. 9 to the intersection of US Hwy. 231, south along US Hwy. 231 to the intersection of AL Hwy. 14, west along AL Hwy. 14 to the east bank of the Coosa River, north along the east bank of the Coosa River to Lake Jordan, back to the Coosa County/Elmore County line); GENEVA; HENRY; MACON (that area inside the following boundaries: from County Road 24 at the Lee County line, west and south to County Road 26, west to County Road 10, southeast to County Road 5, south to County Road 47, south to County Road 2, east to the Russell County line); MARENGO; MONROE; PICKENS (north of US Hwy. 82); TALLAPOOSA and WILCOX counties. Individual property owners in CHAMBERS and COOSA counties may hunt with dogs on their own property without special permit. No dog deer hunting allowed on Open Permit-Public Land (see 220-2-.85).

By Stalk Hunting Only (No Dogs):

BIBB; PERRY: (that area inside the following boundaries: east of AL Hwy. 219, south of US Hwy. 82 and north of AL Hwy. 183); BUTLER (that area south of AL Hwy. 106 and east of I-65); CHEROKEE; CHILTON; CLEBURNE; **COFFEE** (that area inside the following boundaries: AL Hwy. 134 from the Covington County Line, east to County Road 460, south to the Geneva County line, east to the Dale County line, north to AL Hwy. 134, west to AL Hwy. 87, north to US Hwy. 84, west to AL Hwy. 189, south to AL Hwy. 141, north to US Hwy. 84, west to the Covington County line); CRENSHAW (north of AL Hwy. 10 and that area inside the following boundaries, from the east city limit of Luverne, US Hwy. 29 east to the junction of County Road 57, County Road 57 south to the junction of Davis Road, Davis Road west to County Road 41, County Road 41 south to US Hwy. 331, US Hwy. 331 north to County Road 41, County Road 41 north to County Road 39, County Road 39 north to the Luverne city limit); **DALE** (that area inside the following boundaries: Judy Creek south to Dale County Road 36, east to AL Hwy. 27, north to the Henry County line, north to the Barbour County line, west to Judy Creek); **DEKALB**; **ELMORE** (that area inside the following boundaries: east of US Hwy. 231, south of AL Hwy. 14, west of Tumkeehatchee Creek and north of the Tallapoosa River); FAYETTE (that area inside the following boundaries: west of US Hwy 43 and north of AL Hwy. 18); FRANKLIN; HALE; PERRY: (that area inside the following boundaries: from Hale County Road 32 at the Hale County Line, west to the intersection of AL Hwy. 25, AL Hwy. 25 north until it intersects with the Talladega National Forest boundary, following the boundary south until it intersects the Perry County line, following the National Forest boundary east to Perry County Road 23, south to the intersection of Perry County Road 29, south to the Spring Hill Church Road, Spring Hill Church Road west to the junction of Perry County Road 23 and AL Hwy. 14, west to the Hale County line); GREENE; PICKENS; TUSCALOOSA: (that area inside the following boundaries: in Pickens County from the intersection of US Hwy. 82 and County Road 63, south on County Road 63 to Benevola, County Road 2 (commonly known as the Romulus Road) east through Greene County to US Hwy. 82 in Tuscaloosa County); HOUSTON; JACKSON; LAMAR; LIMESTONE; MADISON; LAUDERDALE; LAWRENCE; MARION; MARSHALL; MORGAN; RANDOLPH; TUSCALOOSA (that area north of US Hwy. 82); and WINSTON (that area east of AL Hwy. 5 from the Walker County line to Natural Bridge and all that area north of US Hwy. 278).

(2) U.S. CORP OF ENGINEERS LANDS:

On U.S. Army Corp of Engineers (USACE) Lands in Alabama, the special muzzleloader, air rifle, and unantlered deer seasons are allowed the same as privately owned or leased lands in those counties if USACE does not further restrict. Be aware to consult USACE regulations regarding hunting activities and boat ramp use prior to hunting USACE regulated areas. Special Permits from the USACE may be required and some USACE areas are closed to hunting.

For complete information concerning hunting on USACE lands, visit the USACE Mobile District website at the following:

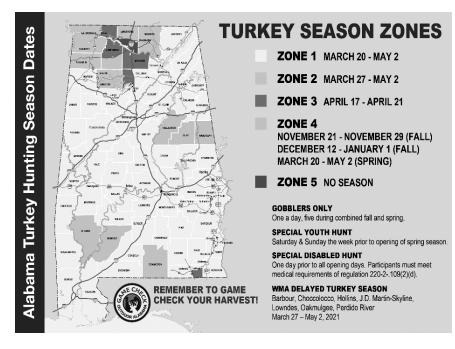
https://www.sam.usace.army.mil/Missions/Civil-Works/Recreation/Hunting.

(3) U. S. FOREST SERVICE (USFS)

*STALK HUNTING - same season dates as open permit for county except Wildlife Management Areas - one deer each day.

*DOG DEER HUNTING - no Dog Deer hunting on USFS lands except those in Calhoun, Clay, and Talladega Counties. Other than Piney Woods/Ivory Mountain area where dog hunting is prohibited in its entirety, no dog deer hunting on Monday, Tuesday, or Wednesday of each week unless Thanksgiving Day, Christmas Day, or New Year's Day falls on a Monday, Tuesday, or Wednesday. No other state or federal holidays are included in this exception. Dog deer hunting on Thursday and Friday until 2:00 p.m.; on weekends during legal shooting hours where allowed on USFS land in these counties.

*DOG DEER HUNTING ON THE PINEY WOODS/IVORY MOUNTAIN AREA IS PROHIBITED. The borders of this area are as follows: bounded by the Cleburne County line to the north running east and west, then to the west by Clay CR3 running south to Ste Rte. 49; The south border is Clay CR 66 running east and west from State Rte. 49 to Hwy. 9; the eastern border is Hwy. 9 running north from Clay CR 66 to the Cleburne County line.



(B) TURKEY:

GOBBLERS ONLY—Limit One a Day, Five During Combined Fall and Spring Seasons.

SPECIAL YOUTH HUNT: SATURDAY & SUNDAY THE WEEK PRIOR TO OPENING OF THE SPRING SEASON, IN ACCORDANCE WITH RULE 220-2-.119.

SPECIAL DISABLED HUNT: ONE DAY PRIOR TO ALL OPENING DAYS. Participants must meet medical requirements of regulation 220-2-.109(2)(d)

WMA DELAYED SPRING TURKEY SEASON: Barbour, Choccolocco, Hollins, J.D. Martin – Skyline, Lowndes, Oakmulgee and Perdido River.

March 27 - May 2

TURKEY SEASON ZONES:

ZONE 1: Autauga; Baldwin; Barbour; Bibb; Blount; Bullock; Butler; Calhoun; Chambers; Cherokee; Chilton; Choctaw; Cleburne; Coffee; Conecuh; Coosa; Crenshaw; Cullman (except north of Lewis Smith Lake and north of Cullman County Road 437 and west of I-65.); Dale; Dallas; DeKalb; Elmore; Escambia; Etowah; Fayette; Geneva (except south of AL Hwy. 52, east of AL Hwy. 167, west of Houston County line and north of the Florida line); Greene; Hale; Henry; Houston; Jackson; Jefferson; Lamar; Lee; Lowndes; Macon; Marengo; Marion; Marshall; Mobile; Montgomery; Perry; Pickens; Pike; Russell; Shelby; St. Clair; Sumter; Tallapoosa; Tuscaloosa; Walker; Washington; and Wilcox.

SPRING SEASON (decoys permitted):

March 20 - May 2

ZONE 2: Colbert; Franklin, Lauderdale (west of US Hwy. 43); Lawrence (south of AL Hwy. 24); Limestone (north of US Hwy. 72); Madison and Winston.

SPRING SEASON (decoys permitted):

March 27 – May 2

ZONE 3: Cullman (north of Lewis Smith Lake and north of Cullman County Road 437 and west of I-65.); Geneva (south of AL Hwy. 52, east of AL Hwy 167, west of Houston County line and north of the Florida line); Lawrence (north of AL Hwy 24) Lauderdale (east of US Hwy. 43); and Morgan.

SPRING SEASON (decoys permitted):

April 17 – April 21

ZONE 4: Clarke; Clay; Covington; Monroe; Randolph; and Talladega.

FALL SEASON (decoys not permitted): November 21 – November 29

December 12 - January 1

SPRING SEASON (decoys permitted):

March 20 - May 2

(C) MOURNING and WHITE-WINGED DOVE:

Shooting on opening day in each zone starts at 12:00 noon until sunset.

NORTH ZONE: All counties except those listed below in South Zone.

Split Season with Shooting Hours: 12 O'clock noon until Sunset (Afternoon Shooting Only)

One-half hour before Sunrise until Sunset (All Day)
One-half hour before Sunrise until Sunset (All Day)
One-half hour before Sunrise until Sunset (All Day)

September 6 – October 25 November 21 – November 29 December 12 – January 10

Limit 15 a Day – (90 Days)

September 5

SOUTH ZONE: Baldwin; Barbour; Coffee; Covington; Dale; Escambia; Geneva; Henry; Houston; and Mobile.

Limit 15 a Day – (90 days)

Split Season with Shooting Hours:

12 O'clock noon until Sunset (Afternoon Shooting Only) One-half hour before Sunrise until Sunset (All Day) One-half hour before Sunrise until Sunset (All Day) One-half hour before Sunrise until Sunset (All Day) September 12 September 13 –November 1 November 21 – November 29 December 12 – January 10

(D) BOBWHITE QUAIL: Limit 8 a Day-8 in Possession November 7 – February 28

(E) RABBIT: Limit 8 a Day–8 in Possession

September 12 – March 7

(F) SQUIRREL: Limit 8 a Day-8 in Possession

September 12 – March 7

(G) RACCOON:

No Bag Limit – Private Owned and Leased Lands Limit 5 For each Party – Open Permit-Public Land May be hunted daytime and nighttime hours. No Closed Season No Closed Season

*Check with USFS for further restrictions.

(H) OPOSSUM: No Bag Limit

No Closed Season

May be hunted daytime and nighttime hours. *Check with USFS for further restrictions.

(I) ALLIGATOR (2020):

By Special Limited Quota Permit Only

Must apply on-line at www.outdooralabama.com between June 2 (8:00 a.m.) and July 8 (8:00 a.m.). Must be an Alabama resident or an Alabama lifetime hunting license holder to apply.

West Central Zone: Dallas; Monroe (north of US Hwy 84) and Wilcox (nighttime only)

Coastal Zone: the private and public waters in **Baldwin** and **Mobile** that lie South of I-10 (nighttime only)

Southwest Zone: Baldwin; Clarke; Mobile; Monroe (east of US Hwy. 43 and south of US Hwy.84); and Washington counties (nighttime only)

Sunset August 13 – Sunrise August 16 Sunset August 20 – Sunrise August 23 Southeast Zone: the private and public waters in Barbour, Coffee, Covington, Dale, Geneva, Henry, Houston, and Russell counties (nighttime only)

Sunset August 8 – Sunrise September 7

Lake Eufaula Zone: The public Alabama state waters only in the Walter F. George Reservoir (Lake Eufaula) and its navigable tributaries, south of Hwy. 208, Omaha Bridge, (excluding Eufaula National Wildlife Refuge) (daytime and nighttime)

Sunset August 14 – Sunrise October 5

(J) BOBCAT: No Bag Limit – Daylight Hours Only

No Closed Season

See 220-2-.07 for legal hunting hours.

See tagging requirement under regulation 220-2-.30

Trapping is limited to legal furbearer season.

*Check with USFS for further restrictions.

(K) COYOTE: No Bag Limit – Daylight Hours Only

No Closed Season

See 220-2-.07 for legal hunting hours. Trapping by landowner or his agent.

*Check with USFS for further restrictions.

(L) FERAL SWINE: No Bag Limit–Daylight Hours Only

No Closed Season

See 220-2-.07 for legal hunting hours.

Upon capture, it shall be unlawful to release any live feral swine.

See regulation 220-2-.86. Trapping by landowner or his agent.

Privately owned and leased lands only

Special Nighttime Season May 1 – August 31

No Bag Limit – May be hunted daytime or nighttime hours

Dogs only – no firearms allowed. *Check with USFS for further restrictions.

(M) FOX: No Bag Limit

No Closed Season

May be hunted daytime and nighttime hours.

Nighttime hours with dogs only.

*Check with USFS for further restrictions.

(N) BEAVER, NUTRIA, AND GROUNDHOG: No Bag Limit – Daylight Hours Only No Closed Season

(O) STARLINGS, CROWS, AND ENGLISH SPARROWS:

No Closed Season

No Bag Limit – Daylight Hours Only

(P) BEAR, MOUNTAIN LION AND RUFFED GROUSE

No Open Season

(Q) WOODCOCK: Limit 3 a Day

Shooting Hours-One-half hour before Sunrise to Sunset

December 18 – January 31

Note: Contingent upon federal register.

(R) SNIPE: Limit 8 a Day

November 14 – February 28

Shooting Hours – One-half hour before Sunrise to Sunset

Note: Contingent upon federal register.

(S) CLAPPER RAIL, VIRGINIA RAIL, SORA, AND GALLINULE:

Limit 15 a Day. Shooting Hours – One-half hour before Sunrise to Sunset.

September 12 – September 27 November 27 – January 19

Note: Contingent upon federal register.

(T) BULLFROG AND PIG FROG:

No Closed Season

Limit 20 frogs in aggregate for each person from 12 Noon to 12 Noon the following day.

May be hunted daytime or nighttime hours

(U) TRAPPING:

BOBCAT, FOX, MINK, MUSKRAT, OTTER, AND STRIPED SKUNK:

October 31 – February 28

Note: See tagging requirements for Bobcat and Otter under Rule 220-2-.30 Note: Permit may be obtained through your local District Office for the trapping of nuisance furbearers outside the dates of trapping season.

BEAVER, COYOTE, NUTRIA, RACCOON, OPOSSUM, AND FERAL SWINE: No Closed Season

Note: All bobcat and otter, regardless of method of harvest, are required to be tagged by a representative of the Wildlife and Freshwater Fisheries Division within 14 days of harvest or may be left with a taxidermist with a completed tagging form, and the taxidermist is required to have the bobcat or otter tagged within 14 days of receipt.

220-2-.77 2020-2021 Duck, Coot, Merganser, Goose, Teal and Sandhill **Crane Hunting Seasons**

- (1) The following 2020-2021 hunting seasons for duck, coot, merganser, goose, teal and sandhill crane, in accordance with the below-stated times, places, manners, and means, are hereby established:
 - (a) Duck, Coot, and Merganser:

November 27 – November 28 December 5 - January 31

Duck: 6 ducks a day and may include no more than 4 Mallards (no more than 2 of which may be female), 3 Wood Ducks, 1 Mottled Duck, 2 Black Duck, 2 Rehead, 1 Pintail, 2 Canvasback and 1 Scaup. The possession limit is three time the daily bag limit. **Merganser:** 5 a day, only 2 may be a Hooded Merganser. The possession limit is three times the daily bag limit.

Coot: 15 a day. The possession limit is three times the daily bag limit.

(b) Goose:

All Geese Statewide:

September 1 – September 30

The aggregate bag limit of 5 dark geese (Canada, White-fronted, Brant) shall not include more than 1 Brant. Additionally, an aggregate bag limit of 5 light geese (Snow, Blue, Ross's) may be harvested per day. The possession limit is three times the daily bag limit.

Dark Geese (Canada, White-Fronted, & Brant):

October 10 – October 24

November 27 – November 28

December 5 – January 31

Limit 5 a day, shall no include more than 3 Canada Geese and 1 Brant, all five may be White-Fronted Geese. The possession limit is three time the daily bag limit.

Light Geese (Snow, Blue, And Ross's):

October 10 – October 24 November 27 – November 28 December 5 – January 31

The aggregated bag limit shall be 5 a day. The possession limit is three times the daily bag limit.

(c) Sandhill Crane

December 4 – January 3 January 11 – January 31

By Limited Quota Permit only. Must apply online at www.outdooralabama.com. Must be sixteen (16) years of age or older and an Alabama resident or an Alabama lifetime hunting license holder to apply.

Hunting Zone will be that area North of Interstate 20 from the Georgia state line to the interchange with 65, then East of Interstate 65 to the interchange with Interstate 22, then North of Interstate 22 to the Mississippi state line. Excludes the remainder of the state.

Limit 3 per person per permit. Shooting hours: Sunrise to Sunset. Legal arms and ammunition are same as waterfowl.

(d) Regions and Times for Hunting Duck, Coot, Merganser, and Goose: Mobile-Tensaw Delta Waterfowl Management Zone:

That area of the Mobile-Tensaw Delta known as Big Bateau Bay and Bay Grass shall be closed to the operation of all gas-powered motors from the second Saturday in November through the second Saturday in February.

That area of the Mobile-Tensaw Delta encompassed by Interstate 10 from the intersection of Highway 90 (Mobile Causeway), East to the western channel of the Apalachee River as marked by boundary signs, North to the intersection of Highway 90 (Mobile Causeway), West along Highway 90 (Mobile Causeway) to the intersection of Interstate 10 depicts the Apalachee Refuge boundaries and is closed to hunting and the operation of all gas-powered motors from the second Saturday in November through the second Saturday in February.

That area north of Highway 90 (Battleship Parkway), west of Alabama Highway 225, south of CSX Railroad tracks, and east of the west bank of the Mobile River, shooting days and hours for the regular waterfowl season shall be:

Monday and Tuesday: Closed to Waterfowl Hunting.

Wednesday through Sunday: shooting hours shall be one-half hour before sunrise to 1:00 P.M.

(For special early teal and goose seasons, shooting days and hours shall be Monday – Sunday, 30 minutes before sunrise to sunset.)

Remainder of the State:

Shooting hours shall be from one-half hour before sunrise to sunset each day.

(e) Special Early Teal Season:

September 12 - 27

6 a day; The possession limit is three times the daily bag limit. Shooting hours shall be from one-half hour before sunrise to sunset each day.

(f) Special Youth, Active Military, and Military Veteran's Waterfowl Hunting Days:

November 21, 2020, & February 6, 2021, in accordance with regulations. Same shooting hours, bag limits, and legal arms and ammution apply as in regular waterfowl season, in accordance with Rule 220-2-.119.

(g) Non-toxic shot:

The use of non-toxic shot, either (1) steel shot T size or smaller, or (2) other shot and sizes approved by the U. S. Fish and Wildlife Service, is required in Alabama for waterfowl hunting.

(h) Duck Stamps:

State and Federal Duck Stamps shall be required when Hunting Migratory Waterfowl. All licensed hunters are also required to have a Harvest Information Program permit.

220-2-.60 Airboat Regulation

- (1) It shall be unlawful for any person to use an airboat on any of the public waters of this State in Baldwin or Mobile counties between November 15th of each year and the end of the waterfowl seasons.
- (2) The prohibition prescribed in Paragraph (1) above shall not apply to the use of airboats by law enforcement personnel, state aquatic plant management personnel, oil and gas exploration crews, or utility company personnel while operating air boats in their official capacities.

220-2-.119 Special Youth Hunting Day Regulations for Deer, Turkey, and Waterfowl

This rule applies to Special Youth Hunting Days, as established by Rule 220-2-.01 and Rule 220-2-.77. The regular season shooting hours, bag limits, and legal arms and ammunitions apply to the special youth hunting days. Individuals shall comply with the following rules to participate in the scheduled youth hunts:

- (1) Youth means an individual who has not reached his [or her] sixteenth birthday.
- (2) Adult Supervisor means an individual 21 years old or older or the parent of the youth. An adult supervisor shall be in possession of all required state hunting licenses (and state and federal waterfowl stamps if required to hunt waterfowl).
- (3) Up to two (2) youth participants shall be accompanied by an adult supervisor. The adult supervisor shall remain within 30 feet of each youth at all times.
- (4) Only one firearm will be allowed per youth. Only the youth hunters will be permitted to utilize firearms for hunting. The adult supervisor shall

review the rules of firearm safety with each youth under his [or her] supervision and ensure they are followed.

220-2-.06 Game Animals Designated

The following animals are hereby designated as game animals: Bear, Beaver, Coyote, Deer, Opossum, Eastern Cottontail and Swamp Rabbit, Raccoon, Squirrel, Nutria, Fox, Mountain Lion (Cougar), Groundhog, Bobcat, Red Wolf, Feral Swine (Wild Hog or Wild Pig), and Alligator.

220-2-.86 Feral Swine Regulation

- (1) The seasons and methods for taking feral swine will be as provided in Rule 220-2-.01.
- (2) Upon taking or capturing or having in possession any feral swine it shall be unlawful to release said feral swine alive or to transport said live feral swine. All feral swine taken by trap or dogs or otherwise must be killed on site. Furthermore, it shall be unlawful to release any live domestic swine into the wild.

220-2-.07 Legal Hunting Hours for Game Animals

It shall be unlawful to hunt all protected animals during nighttime hours except as otherwise provided by law or rule promulgated by the Commissioner of Conservation and Natural Resources. Legal hunting hours for all game animals during the open season for same shall be daylight hours only, except fox may be hunted during nighttime hours with light and dogs only, and raccoon and opossum may be hunted during nighttime hours with the use of a light and legal arms and ammunition as provided in rule 220-2-.02 when hunter or hunters are accompanied by dog or dogs free of leash.

220-2-.04 Game Birds Designated

Resident Game Birds: Bobwhite Quail, Ruffed Grouse, Wild Turkey; **Migratory Game Birds:** Wild Duck, Wild Goose, Brant, Virginia and Clapper Rail, Sora, Coot, Wilson Snipe, Woodcock, Mourning and White-Wing Dove, Gallinule, Merganser and Sandhill Crane.

220-2-.05 Legal Hunting Hours for Game Birds

Legal hunting hours for game birds during the open season shall be daylight hours only, except as otherwise provided by law or regulation.

220-2-.23 <u>Licenses and Migratory Bird Hunting Stamp Must be in Possession</u>

Every person hunting, trapping or fishing in the State, who is required by law to have a hunting, fishing or trapping license and migratory bird hunting stamp, must have said license or licenses in his or her possession at all times when hunting, fishing or trapping, and such license or licenses must be presented for inspection to any authorized officer of the Department of Conservation and Natural Resources upon demand.

220-2-.118 Migratory Bird Harvest Information Program

Any person hunting migratory birds (woodcock, dove, rails, sora, Wilson's snipe, coots, gallinule, merganser, ducks, geese or sandhill crane) required to be licensed should have completed a free Migratory Bird Harvest

Information Program survey card providing information for the preceding season prior to hunting any species of migratory bird. Each person required to be licensed hunting migratory birds in Alabama should have the survey completion stamp on their person while hunting migratory birds.

It shall be a violation of this regulation for any person required to be licensed, having been warned by a law enforcement officer, to continue to hunt migratory birds without the survey completion stamp on their person.

220-2-.12 Game Bag, Hunting Coat, Etc., Shall be Open to Inspection

(1) Pursuant to the Code of Alabama, 1975, Sections 9-11-259 and 9-11-85, which provided in effect that all game birds, animals or fish taken or killed in this State must at all times be carried or transported openly and that all game birds, animals or fish carried or transported in an illegal manner shall be confiscated and disposed of under regulations by the Commissioner; any live box, holding box, game bag, hunting coat, camping equipment, or like receptacles, or any automobile or boat used for the carrying or holding of any fish, game birds, or game animals or any gun or fishing tackle used in hunting or fishing shall be subject to inspection by officers of the Department of Conservation and Natural Resources at all times upon proper identification of said officer. Any person who refuses to allow inspection of the above named articles shall be in violation of this regulation and shall be punished as provided by law.

220-2-.13 Reasonable Effort Must Be Made to Retrieve Crippled Birds, Animals and Fish

It shall be illegal for any person, firm, or corporation to kill or cripple any species of game bird, game animal or game fish without making a reasonable effort to retrieve same and include it in his daily bag or creel limit. Nothing in this regulation permits or requires a person to enter upon the land or waters of another for the purpose of retrieving game or fish without the permission of the landowner.

220-2-.15 Destroying Sex of Deer or Wild Turkey Prohibited

It is hereby made unlawful for any person who kills, captures, or possesses a deer or wild turkey, in order to evade or attempt to evade any law or regulation, to destroy or attempt to destroy the evidence of sex, or to mutilate the carcass of such deer or wild turkey so as to make the determination of the legal status of the deer or turkey uncertain. Nothing in this regulation is intended to prevent any person from dressing for consumption any deer or wild turkey which has been killed legally. This regulation is designed to prohibit the killing or capturing of illegal deer and wild turkey hens.

220-2-.18 Possession Limit

- (1) It shall be unlawful to take or attempt to take or have in possession more than the daily bag limit of any game bird, game or furbearing animals except as listed in paragraphs (1)(a) and (1)(b) of this rule.
 - (a) Possession limit does not apply on deer and/or turkey provided not more than the daily bag limit on deer and/or one (1) turkey is taken on any one day. All deer and/or turkeys in possession, beyond 48 hours from harvest or in the possession of any other person that did not harvest the deer or turkey, must have accompanying Game Check confirmation numbers.

(b) Possession limit of one day bag does not apply on legally taken game birds or game animals after they have been packaged and/or prepared for storage. All deer and/or turkeys in possession, beyond 48 hours from harvest or in the possession of any other person that did not harvest the deer or turkey, must have accompanying Game Check confirmation numbers.

220-2-.146 <u>Game Check System – Deer and Turkey Harvest</u> <u>Record and Reporting Requirement</u>

- (1) For the purpose of this regulation:
 - a. "Deer" shall be defined as a white-tailed deer.
 - b. "Antlered Deer" shall be defined as a white-tailed deer with antlers visible above the natural hairline.
 - c. "Unantlered Deer" shall be defined as all other white-tailed deer.

(2) DEER AND TURKEY HARVEST RECORD FORM:

- (a) Any person hunting deer or turkey, whether required to be licensed or not, shall maintain and have in his/her possession either:
 - 1. A "Deer and Turkey Harvest Record" which shall be in substantially the following form and contain the same information.

HARVEST RECORD

Name:					UNANTLERED DEER			
LICENSE NO. (IF AP			_					
ANTLERED DEER— One of the three must have 4 pts, 1" or longer on one side						USE BACK OR ATTACH HANDWRITTEN VERSION TO RECORD ADDITIONAL UNANTLERED DEER.		
Harvest Date	Poin	ts	Confirmation #	ŧ	Har	vest Date	Confirmation #	
/_/	<u>R:</u>	<u>L:</u>						
/_/	<u>R:</u>	<u>L:</u>						
					/_/_			
NOTE: For Barbour County — minimum of 3 points, 1" or longer, on one antler for all antlered deer. Further restrictions apply on certain management areas. See Wildlife Management Area nformation.						/ / / /		
TURKEY								
Harvest Date	/					/_/		
Confirmation #								

2. The State of Alabama, Department of Conservation and Natural Resources ("DCNR") approved App on a hand-held device capable of recording the harvest in the Game Check System as set forth in paragraph (3).

NOTE: Harvest Record must be in possession when hunting. See paragraph 2(a). Hunter must record before field dressing or moving carcass. See paragraph 2(b).

Hunter must obtain confirmation number within 48 hours. See paragraph 3.

(b) All deer or turkey harvested shall be recorded completely on either the harvest record form as identified in paragraph (2)(a) above or the DCNR approved App by the hunter harvesting the deer or turkey before the deer or turkey is moved or field dressed; provided however, that confirmation numbers for each deer or turkey harvested shall be obtained by following the procedures set forth in

- paragraph (3) hereof, and shall be entered on the harvest record within forty-eight (48) hours of harvest.
- (c) Any person who harvests a deer or turkey shall have in their possession either the completed harvest record form as identified in paragraph (2)(a) above or the DCNR approved App. In addition, any other person who is in possession of a deer or turkey not harvested by that person shall have in their possession either: (1) written documentation including the name and Conservation Identification Number (CID) of other person(s) who harvested the deer or turkey, as well as the date(s) of harvest and Game Check confirmation number(s) of all deer and/or turkeys in their possession or (2) a DCNR Transfer of Possession Certificate available at www.outdooralabama.com/hunting/hunter-resources.

(3) DEER AND TURKEY HARVEST REPORTING REQUIREMENT:

- (a) All hunters shall report to the DCNR, Division of Wildlife and Freshwater Fisheries, their harvest of each and every deer or turkey within forty-eight (48) hours of harvest, by using one of the following methods, as further described herein:
 - (1) the DCNR "Game Check" reporting site at www.OutdoorAlabama.com/Gamecheck; or (2) the *OutdoorAlabama* App on a hand-held device.
- (b) Online reporting shall be done by: (1) accessing the web site stated above; (2) using the *OutdoorAlabama* App on a hand-held device; or (3) by any other means of accessing the DCNR "Game Check" reporting site on the internet.

On the Deer Harvest Reporting page, the hunter shall be required to provide: (1) his or her 16-digit hunting license number or lifetime license number or other authorized identification number; (2) whether the deer is an "antlered deer" or an "unantlered deer;" (3) whether the harvest location is public or private land; (4) date of the harvest; and (5) the county of harvest.

On the Turkey Harvest Reporting page, the hunter shall be required to provide: (1) his or her 16-digit hunting license number or lifetime license number or other authorized identification number; (2) the turkey's age (whether a jake or adult); (3) whether the harvest location is public or private land; (4) the date of the harvest; and (5) the county of harvest.

A confirmation number shall be provided which shall be entered in the appropriate corresponding space on the harvest record form within forty-eight (48) hours of harvest or the DCNR approved App. Once data is submitted and a confirmation number provided, the data cannot be changed.

(4) It shall be a violation of this regulation for any person to fail to comply with the requirements of this regulation. Further, it shall be a violation of this regulation to present an incomplete deer and turkey harvest record for inspection, or to intentionally enter false information into the deer and turkey harvest record form provided in paragraph (2) hereof or into the deer and turkey harvest reporting database provided in paragraph (3) hereof.

220-2-.85 <u>Hunter Orange Requirement for Hunting and Definition of Open Permit-Public Land</u>

- (1) During dates and in areas open by regulation to gun deer season, including youth deer season and muzzleloader deer season, all persons hunting any wildlife species, except foxes, raccoons and opossoms during legal nighttime hours or turkey or migratory birds (including crows), are required to wear an outer garment above the waist with a minimum of 144 square inches of hunter orange or either a full size hunter orange hat or cap. Hunters are not required to wear hunter orange when hunting from a stand elevated twelve (12) feet or more from the ground, when hunting in an enclosed box stand, when traveling in an enclosed vehicle, or when traveling on foot no more than twenty feet directly between an operating enclosed vehicle and a stand where the hunter is exempt from the hunter orange requirement. The hunter orange must be worn when traveling on foot between an operating enclosed vehicle and exempt stand when the distance is more than a direct distance of twenty feet. A small logo and/or printing is permitted on the front of hunter orange caps; otherwise, hunter orange must be of solid color and visible from any angle. Only hunter orange, commonly called blaze orange, ten mile cloth, etc., is legal. The various shades of red as well as camo orange are not legal.
- (2) "Open Permit-Public Land" is defined as governmentally owned land open for public hunting and/or lands made available to the public on an individual basis whether for a fee or not. Examples of such lands would be national forest lands, lands owned by lumber companies and utility companies available for use by hunters either through free permits, fee permits or no permit requirement.

220-2-.02 <u>Legal Arms, Ammunition, and Equipment for Hunting</u>

(1) GENERAL PROHIBITIONS:

- (a) It shall be unlawful for any person to use any method or have in their possession any weapon or ammunition contrary to this regulation while hunting or attempting to hunt game birds and animals or other species provided for herein unless expressly provided for by duly enacted laws of the State of Alabama.
- (b) It shall be unlawful for any person to refuse to submit firearms and ammunition or any device, instrument or accessory used in hunting to Conservation Enforcement Officers for inspection.
- (c) Except as otherwise provided by Rule 220-2-.03 for laser type range finders with computational capabilities on bows and by (d) listed below, it shall be unlawful for any person to hunt with a bow or gun that has a light source attached that is capable of casting a beam of light (including a laser sight) forward of said bow or gun or to possess such a light source adapted for attachment to said bow or gun while hunting.
- (d) Legally blind hunters may use laser sighting devices to take game, subject to all other regulations, if the following conditions are met:
 - The person in accompanied by a sighted person who is a member of the immediate family or at least 16 years of age;
 - The sighted person possesses proof of a current hunting license, or legal exemption (under no circumstances shall the sighted person be a holder of a "supervision required" license)

- The sighted person shall not discharge any gun or bow with laser sighting device.
- The legally blind person possesses the appropriate hunting license and proof of impairment (a physician's signed statement or equal).

"Legally blind", as used in this regulation, shall mean central vision that does not exceed 20/200 in the better eye with corrective lenses or a visual field that subtends an angle no greater than 20 degrees.

- (e) It shall be unlawful to possess any equipment that uses electronics to increase the ability to see in the dark (night vision equipment) while hunting any species of wildlife, both protected or unprotected species.
- (f) It shall be unlawful to possess fully automatic firearms while hunting any species of wildlife.

(2) **DEER:**

- Rifles using centerfire, mushrooming ammunition.
- Pre-charged pneumatic air powered guns, .30 caliber or larger.
- Pre-charged pneumatic arrow shooting rifles using an arrow equipped with a broadhead which has a minimum cutting diameter of 7/8 inch and 2 sharpened edges.
- Shotguns, 10 gauge or smaller using buckshot, slugs, or single round ball.
- Muzzle-loaders and Black Powder Handguns--.40 caliber or larger.
- Long bows, compound bows, or crossbows in conformance with 220-2-.03.
- Handguns or pistols using centerfire, mushrooming ammunition.

(3) TURKEY:

- (a) Shotguns, 10 gauge or smaller using standard No. 2 shot or smaller.
 - Long bows, compound bows or crossbows in conformance with 220-2-.03.
 - Pre-charged pneumatic arrow shooting rifles using an arrow equipped with a broadhead which has a minimum cutting diameter of 7/8 inch and 2 sharpened edges.
- (b) Nothing in this section is intended to prohibit the possession of rifles, shotgun/rifle combinations (drilling) or buckshot and slugs when the hunter is stalk hunting both deer and turkey provided no person shoots or attempts to shoot turkey with the rifle or shotgun using buckshot or slugs.

(4) MIGRATORY BIRDS:

- Shotguns, 10 gauge or smaller, plugged with a one piece filler incapable of removal without disassembling the gun or otherwise incapable of holding more than 3 shells using standard No. 2 shot or smaller, except waterfowl must be hunted with steel shot or other shot compositions and shot sizes that are approved by the U.S. Fish and Wildlife Service.
- Waterfowl hunters shall not possess any other size shot or any size lead shot.
- Long bows, compound bows, or crossbows.
- Raptors by properly permitted falconers.

(5) RACCOON & OPOSSUM:

- Nighttime hunting--Shotguns using No. 6 shot or smaller;
 .22 caliber rimfire firearms.
- Daytime hunting See "(7) OTHER GAME BIRDS OR ANIMALS"

(6) BOBCAT, GROUNDHOG, UNPROTECTED WILDLIFE, FOX, COYOTE & FERAL SWINE:

- Rifles of any caliber.
- Handguns or pistols.
- Shotguns, 10 gauge or smaller.
- Pre-charged pneumatic air powered guns, .30 caliber or larger.
- Long bows, compound bows, or crossbows.
- Muzzleloaders and black powder handguns of any caliber.
- Pre-charged pneumatic arrow shooting rifles using an arrow equipped with a broadhead which has a minimum cutting diameter of 7/8 inch and 2 sharpened edges.
- Spear or sharpened blade.
- Raptors by properly permitted falconers.

(7) OTHER GAME BIRDS OR ANIMALS:

- Rifles using rimfire ammunition or those operated by air.
- Muzzleloaders and black powder handguns of any caliber.
- Long bows, compound bows, or crossbows.
- Shotguns, 10 gauge or smaller, using standard No. 4 shot or smaller.
- Handguns or pistols.
- Blowguns using darts propelled by the hunter's breath only.
- Sling shots.
- Raptors by properly permitted falconers.

(8) BULL FROG AND PIG FROG:

- Air powered rifles .25 caliber or smaller.
- Gig or spear.
- Long bows, compound bows, or crossbows.
- · Hand or dip net.
- (9) **FALCONRY** [NOTE: Special rules and regulations apply to the use of Raptors for hunting. For a complete copy of the Falconry regulation,

visit: www.outdooralabama.com/wildlife-management-areas/legal-methods-hunting-alabama

220-2-.03 <u>Legal Specifications for Bow and Arrow</u>

- A legal bow for hunting is defined as either a long bow, a recurve bow, a compound bow or a crossbow.
- (2) It shall be unlawful, except as otherwise provided by law or regulation, for any person to hunt deer and turkey with bow and arrows that are not in conformance with the following specifications:
 - (a) Bows must have a minimum peak tension (within the user's normal draw length) of 30 pounds. Crossbows must have a minimum peak tension of 85 pounds at normal draw length.
 - (b) Arrows shall be equipped with a broadhead which has a minimum cutting diameter of 7/8 inch and 2 sharpened edges.
- (3) Crossbows must be equipped with a working safety.
- (4) There shall be no electronic or electrically assisted devices attached to

The bow except:

- (a) Illuminated sight pins/beads/markings,
- (b) sights with magnification on crossbows, or
- (c) laser type range finders with somputational capabilities.

220-2-.10 The Possession of Firearms by Bow Hunters Prohibited

It shall be unlawful for any person to possess both gun and bow while hunting any species of game, bird or animal, except during and in areas of the either sex gun deer season. This prohibition shall not apply to the possession of handguns by lawfully authorized persons for their personal protection, provided the handguns are not used to hunt or take or to attempt to take wildlife except as otherwise provided by law or regulation.

220-2-.08 Hunting of Raccoon, Opossum, Squirrel, Rabbit and Deer During Closed Gun Season

It is hereby made lawful to run raccoon, opossum, squirrel, and rabbit with dogs during the closed gun season on raccoon, opossum, squirrel, and rabbit by licensed hunters, provided, however, that under no circumstances shall anyone take, kill or have in his possession any raccoon, opossum, squirrel, or rabbit, or possess any device that could aid in capturing or killing other than light in conjunction with the running of raccoon, opossum, squirrel, and rabbit as permitted under this regulation during the closed gun season. Provided, further, that deer may be run with dogs only from the period October 1 until the opening of gun deer season in counties having a scheduled gun dog deer season. In addition it is also provided further that each cast participating in a raccoon night hunt field trial having a permit issued pursuant to Rule 220-2-.17 may possess one raccoon squaller during the closed season on raccoons. Nothing in this regulation prohibits the possession of handguns by lawfully authorized persons for personal protection, provided the handguns are not used to hunt or take or to attempt to take wildlife in violation of law.

220-2-.16 Period for Training Bird Dogs

Any licensed dog trainer may train bird dogs and any licensed hunter may train his own bird dog during the closed hunting season. Any licensed dog trainer, any licensed hunter may train his bird dogs with the aid of a recovery pen to recover the pen raised quail used in training bird dogs. Provided all pen raised quail used shall be banded and any unbanded birds taken in the recovery pen shall be immediately released.

Under no circumstances, however, shall such training be accomplished or allowed with the use of a gun during the closed hunting season other than as outlined below. Such trainer or owner may train such dogs by using a pistol loaded with blanks only. The training of bird dogs through the use of shotguns and live ammunition shall be allowed at any time of the year, provided that such training be restricted to a specific location predesignated to and approved by the Conservation Officer assigned to the area where the training is to take place; that the dogs being so trained be controlled by leash in a manner restricting them to the specified training area; that only unprotected birds be involved and that written permission for such training be obtained from said Conservation Officer assigned to such area.

220-2-.17 Organized Field Trials

It shall be unlawful for any resident or nonresident of this State to participate in any organized field trial without a hunting license unless approved in writing by the Department of Conservation and Natural Resources and conducted pursuant to a valid permit from the Department. In the process of such organized field trial events, no guns using live ammunition shall be used nor shall any game animals or birds be taken or killed. Further, during the course of approved hunting dog field trials (which trials shall only be conducted pursuant to possession of a valid permit from the Department of Conservation and Natural Resources), only properly marked pen-raised quail or mallard ducks may be shot. Provided the organization receives a permit as provided for herein, the shooter, or person bearing the gun, will not be required to have a hunting license. Only one person at a time may possess a gun during the course or stations of a permitted field trial where such quail or ducks will be shot. An organized field trial permit where such quail or ducks are taken will only be issued for a predesignated marked course or hunting dog trial stations. Approval of the local conservation officer (or Commissioner's designee) will be required prior to the issuance of a hunting dog field trial permit where such quail or ducks are to be taken. Permits for organized field trials will be limited to three permits per organization per year and will only be issued for periods from September 1 through May 15. These date restrictions do not apply to raccoon or fox field trials. An administrative fee of Fifty Dollars (\$50) will be required for each permit to cover the Department's costs associated with organized field trial activities. Applicants will be required to submit the name of the organization, name of the organization's mangaer, as well as additional addresses, phone numbers, and e-mail addresses. Applicants will also be required to provide the physical address or GPS coordinates of the location of the field trial, and the date and type of field trial event. Organized field trials on Wildlife Management Areas and Open Permit-Public Land (as defined in rule 220-2-.85(2), such as national forests lands, will not be approved under field trial permits. Notwithstanding the foregoing, organized field trials may be held at the Barnett Lawley Field Trial Facility managed by State Lands Division.

220-2-.25 <u>Imported Game Birds, Game Animals and Raw Furs Subject to State Laws</u>

- (1) All wildlife, game or fur-bearing animals, game birds, or the dead bodies or parts thereof transported into the State of Alabama from any other state, territory or foreign country for use, consumption, sale or storage in the State of Alabama shall, upon arrival, be subject to the operation and effect of the laws and regulations of the State of Alabama enacted in the exercise of its police powers to the same extent and in the same manner as though such animals or birds had been produced or taken in the State of Alabama.
- (2) The importation of body parts and/or the possession of imported body parts of any member of the family Cervidae is prohibited from all states, territories, or possessions of the United States of America. Importation of body parts and/or the possession of imported body parts is also prohibited from all foreign countries. The family Cervidae includes but is not limited to white-tailed deer, mule deer, elk, moose, caribou, fallow deer, axis deer, sika deer, red deer, and reindeer.

(3) This regulation shall not apply to the importation or possession of: meat from the species listed in (2) above that has been completely deboned; cleaned skull plates with attached bare antlers, if no visible brain or spinal cord tissue is present; unattached bare antlers or sheds; raw capes, if no visible brain or spinal cord tissue is present; upper canine teeth, if no root structure or other soft tissue is present; and finished taxidermy products or tanned hides.

220-2-.101 Hunting of Captive Bred Mallard Ducks and Non-Native Game Birds on Commercial Fowl Hunting Preserves

- (1) Captive bred mallard ducks, properly marked in accordance with federal regulations, shall be legal fowl to be hunted on a licensed commercial fowl hunting preserve. Such hunting shall be conducted in accordance with all applicable laws, rules and regulations.
- (2) Any private commercial shooting preserve that is licensed by the Department of Conservation and Natural Resources may, by obtaining a special letter permit from the Commissioner of Conservation and Natural Resources, hunt any species of exotic or non-native birds at any time of the year when such exotic or non-native birds have been stocked on said hunting preserves. Provided, however, that this regulation shall not apply to any bird or animal that appears on the U.S. Department of the Interior's and State of Alabama's "Endangered Species" list.
- (3) Native game birds and animals other than species listed on hunting preserve licenses may be taken only on licensed hunting preserves during legal hunting seasons and when taken by properly licensed hunters abiding by any bag limits and other regulations that may be promulgated by the Department of Conservation and Natural Resources or established by law.

220-2-.11 Prohibited Methods and Devices for Hunting

- (1) It shall be unlawful to concentrate, drive, rally, molest or to hunt, take, capture or kill or attempt to hunt, take, capture or kill any bird or animal from or by the aid of:
 - Any automobile, motorcar, airplane, train, motorboat, sailboat or any type mechanically propelled device, or any other device being operated in conjunction with any of the above mentioned devices of transportation. Provided, however, that nothing in this regulation shall prevent hunting from a floating craft (except a sinkbox), including those propelled by motor, sail and wind, or both, when the motor of such craft has been completely shut off and/or the sails furled, as the case may be, its progress therefrom has ceased, and it is drifting, beached, moored, resting at anchor, or it is being propelled by paddle, oars or pole, and provided further that nothing in this regulation shall prevent the taking of game birds and game animals from any stationary motor vehicle or stationary motor driven land conveyance provided any forward motion is ceased and engine is shut off. Nothing in this regulation allows the hunting, taking or killing or attempting to hunt, take or kill any bird or animal from any vehicle on a public road.
 - (b) Any electrically amplified turkey, dove, or waterfowl calls or sound whether real or imitation. Nothing in this regulation shall prevent the use of electrically amplified crow calls. The possession of any electrical device and/or records capable of producing real or imitation

- turkey, dove or waterfowl calls of any type in the woods, field, or on the waters of this State shall be a violation of this regulation.
- (c) Fire or smoke whether man-made or natural.
- (d) Any live decoys, except when hunting unprotected birds or animals, provided that banded live pen raised quail may be used in a recovery pen as a call bird when such recovery pen is used to recover pen raised quail as provided for in Regulation 220-2-.16.
- (e) It shall be unlawful for any person while engaged in hunting turkey in this State to use or have in his possession a decoy which has mechanical or electronic parts which makes the decoy capable of movement or producing sound or which can be manipulated to produce movement or sound. Mechanical parts include, but are not limited to, decoys attached to wepons or handheld and manipulated to produce movement such as fanning or reaping. It is further provided, however, that no turkey decoys shall be lawful except during spring turkey season in the area of use.
- (f) From floodwater. It shall be a violation of this regulation to hunt or attempt to hunt or take any species of resident bird or animal taking refuge in, swimming through, flying over, or resting in a tree, bush, or log standing or floating in any floodwaters or backwaters or taking refuge on any island less than forty acres in size created by any such flood or backwaters. Provided, however, that nothing in this regulation shall prevent the taking of migratory waterfowl from such areas.
- (g) Any area where feeding has taken place, until all the feed has been removed or consumed for at least 10 days prior to such hunting.
- (h) Gasoline or any noxious chemical or gaseous substance to drive wildlife from their burrows, dens, or retreats.
- (2) Except as otherwise provided by Rule 220-2-.03 for laser type range finders with computational capabilities on bows and conditional use of laser sighting devices by legally blind hunters, it shall be unlawful for any person to hunt with a bow or gun that has a light source attached that is capable of casting a beam of light (including a laser sight) forward of said bow or gun or to possess such a light source adapted for attachment to said bow or gun while hunting.

220-2-.157 Definition of Area Regulation

For purposes of Section 9-11-244, Code of Alabama 1975, and Rule 220-2-.11, Alabama Administrative Code, as it applies to the hunting of deer and feral swine, there shall be a rebuttable presumption that any bait or feed (as defined in Section 9-11-244) located beyond 100 yards from the hunter and not within the line of sight of the hunter, is not a lure, attraction or enticement to, on or over the area where the hunter is attempting to kill or take the deer or feral swine. For the purpose of this regulation, "not within the line of sight" means being hidden from view by natural vegetation or naturally occurring terrain features. This regulation shall not apply on public lands.

220-2-.160 Definition of Immediate Family

For the purposes of Section 9-11-44(d), Code of Alabama 1975, "immediate family" is defined as: a landowner's spouse, children, parents, brothers, and sisters.

220-2-.112 <u>Dog Deer Hunting</u>

- (a) It shall be unlawful to cast, release, or otherwise place, a dog, for the purpose of hunting deer, from, upon, or onto, a public right-of-way, without the permission of the landowners whose land adjoins the rightof-way within 50 feet of the location of such dog.
- (b) It shall be unlawful for any person to utilize a dog for the purpose of deer hunting without the person placing and maintaining on said dog a collar containing the following information clearly stated thereon: the name, address, and telephone number of the person utilizing the dog.

220-2-.139 Hunting or Discharging a Firearm Near a Dwelling, etc.

It shall be unlawful for any person to hunt or attempt to hunt within 100 yards of any dwelling belonging to another, whether occupied or not, without the permission of the owner or lessee of said dwelling. Provided further, it shall be unlawful for any person to discharge a firearm while hunting in such a manner that any projectile strikes any dwelling or building used for human occupation, whether occupied or not, or any commercial vessel, without the permission of the owner or lessee of said dwelling, building or vessel. This regulation shall not apply to a landowner or member of his or her immediate family hunting on his or her own property provided that no projectile strikes any of the above stated property of another without the permission of the owner or lessee of said property.

220-2-.114 Normal Agricultural Planting and Hunting of Dove

It shall be unlawful to hunt mourning dove or white winged doves over fields that are planted or prepared outside of or contrary to the recognized practices or methods prescribed by the most recent Alabama Cooperative Extension System publications, available through the Alabama Cooperative Extension System.

Rule 220-2-.114, as previously adopted, is hereby repealed in its entirety.

220-2-.73 The Alabama Cooperative Deer Management Assistance Program

- (1) The Division of Wildlife and Freshwater Fisheries of the Alabama Department of Conservation and Natural Resources shall administer a program entitled "The Alabama Cooperative Deer Management Assistance Program" to improve management of white-tailed deer through cooperative agreements with landowners and hunting clubs.
- (2) Each prospective participant shall submit an application on a form to be supplied by the Division of Wildlife and Freshwater Fisheries. Each application must be accompanied by two copies of a map of the area to be included in the Deer Management Program that are of sufficient detail to allow the area's boundaries to be readily determined. Approval of the application shall be at the discretion of the Division of Wildlife and Freshwater Fisheries. Each landowner/club approved shall be termed a "cooperator."
- (3) Each cooperator shall designate a person with authority to represent all parties with a controlling interest in hunting activities on the land to serve as the cooperator's contact with the Division of Wildlife and Freshwater Fisheries.
- (4) The Division of Wildlife and Freshwater Fisheries shall designate a Wildlife Biologist, knowledgeable in deer management, as the agency's contact with each cooperator.

- (5) Cooperators must abide by all hunting laws and regulations. Failure to do so shall be cause to terminate participation in the Deer Management Assistance Program.
- (6) Each cooperator shall make a written statement of its deer management objectives. Those objectives must be within the capabilities of the harvest and management strategies that can be applied.
- (7) Each cooperator shall collect specified biological information from deer harvested and submit the data to the Division of Wildlife and Freshwater Fisheries as directed. Failure to do so shall be cause to terminate participation in the Deer Management Assistance Program.
- (8) Information concerning past harvest, existing conditions and deer management objectives will be considered in the development of a deer management and harvest strategy for each cooperator. Harvest of unantlered deer will be prescribed as appropriate.
- (9) Harvest of unantlered deer outside the regular Hunter's Choice hunting season will be allowed only where appropriate to meet the deer management objectives of the cooperator. The number of unantlered deer to be taken, dates of harvest and bag limits will be designated and shall be by written permit as approved by the Division of Wildlife and Freshwater Fisheries Director based on recommendations submitted by the Wildlife and Enforcement Sections. The regular Hunter's Choice hunting season shall not apply to the extent of its conflict with the provisions of said permits.
- (10) Any person hunting on areas included in the Deer Management Program shall comply with all applicable laws, rules, and regulations, including those relating to the wearing of hunter orange.
- (11) The Division of Wildlife and Freshwater Fisheries shall provide the cooperator a report based on the biological information submitted.
- (12) The penalty for violation of any of the provisions of this regulation shall be as provided by law.
- (13) This regulation shall become effective the 36th day after filing with the Legislative Reference Service.

220-2-.29 Open Trapping Seasons on Fur-Bearers

The open seasons during which fur-bearing animals may be trapped in Alabama during 2020-2021 are hereby established:

BOBCAT, FOX, MINK, MUSKRAT, OTTER AND STRIPED SKUNK: October 31 – February 28

NOTE: See tagging requirements for Bobcat and Otter under Rule 220-2-.30.

NOTE: Permit may be obtained through your local District Office for the trapping of nuisance furbearers outside the dates of trapping season.

BEAVER, COYOTE, NUTRIA, RACCOON, OPOSSUM & FERAL SWINE: No Closed Season

NOTE: All bobcat and otter, regardless of method of harvest, are required to be tagged by a representative of the Wildlife and Freshwater Fisheries Division within 14 days of harvest or may be left with a taxidermist with a completed tagging form, and the taxidermist is required to have the bobcat or otter tagged within 14 days of receipt.

220-2-.30 <u>Fur-Bearing Animals Designated/Trap Specifications/ And</u> Prohibited Devices/Tagging Requirement

The following shall be named and designated as fur-bearing animals in Alabama:

Beaver, Bobcat, Fox, Mink, Muskrat, Nutria, Opossum, Otter, Raccoon, Striped Skunk, Coyote, and Feral Swine.

- (1) Trap Specifications –It shall be unlawful for any person to set or use a leg hold trap on land that has an inside diameter jaw spread greater than six (6) inches as measured at the widest point perpendicular to the frame and parallel to the trap dog and for those traps without a dog, at the widest point parallel with the pan shank. Leg hold trap having teeth or serrated edges along the inside of one or both jaws are prohibited. All body gripping traps with jaw width exceeding 5 inches as measured from the inside of the main jaw at the trigger assembly to the inside of the opposing jaw across the entrance window, and snares (except powered foot snare with a maximum loop of 5 1/2 inches) are prohibited for use in trapping fur bearing animals on land. It shall be unlawful for any person to trap in the State of Alabama without identifying each trap with a metal tag bearing the name and address or Conservation Identification Number (CID) of the owner. Instructions for obtaining a CID are available at www.outdooralabama.com.
- (2) Any person trapping fur-bearing animals, except for feral swine, in the State of Alabama must carry a choke stick while running traps. When trapped fur-bearing animals are dispatched with a firearm, only standard .22 caliber rimfire firearms may be used. However, feral swine may be dispatched by any firearm or sharpened blade.
- (3) Tagging Bobcat/Otter Pelts Persons taking bobcat and otter must have the fur or pelts tagged by representatives of the Division of Wildlife and Freshwater Fisheries within 14 days of taking and before the fur or pelt is sold or otherwise disposed of.
 - (a) However, a licensed fur catcher may sell untagged bobcat and otter to an authorized resident fur dealer and leave a completed signed fur tag report with said dealer. The dealer must then have the bobcat and otter tagged by a representative of the Division of Wildlife and Freshwater Fisheries within 14 days of purchasing bobcat or otter pelts.
 - (b) Legally acquired bobcat and otter pelts or carcasses may be delivered untagged to a resident taxidermist for mounting if the owner leaves a completed, signed fur tag report with said taxidermist. The taxidermist must then have the bobcat and otter tagged by a representative of the Division of Wildlife and Freshwater Fisheries within 14 days of taking delivery of said pelts and transmit the completed fur tag report to the Division of Wildlife and Freshwater Fisheries representative at the time the pelt or carcass is tagged.
 - (c) Tags may be removed from bobcat and otter pelts when processed by a taxidermist for mounting. However, the removed tag must remain with the mounted specimen when it is returned to its owner and until the mount and pelt are destroyed.
 - (d) It shall be unlawful for anyone to ship, transport, or export bobcat and otter pelts from this state unless said bobcat and otter pelts are tagged by a representative of the Division of Wildlife and Freshwater Fisheries.
 - (e) All bobcat and otter pelts shipped or imported into this state must be officially tagged by the state of origin.
- (4) It shall be illegal to set a trap on top of a post or stake elevated above ground level.

- (5) It shall be unlawful for any person to posses a furbearer alive beyond the confines of the trap without permit from the Commissioner of the Department of Conservation and Natural Resources or his designee. Except for feral swine, all furbearers shall be immediately dispatched or released at the trap site. All feral swine must be killed at the site of capture in accordance with rule 220-2-.86.
- (6) It shall be unlawful for any person to disturb a legally set trap or to remove a furbearing animal from a trap without permission of the owner.

220-2-.31 <u>Unlawful to Hang or Suspend Bait</u>

It shall be unlawful to hang or suspend bait over or within 25 feet of a steel trap.

220-2-.33 Fur Dealers

All persons, firms, associations, or corporations dealing in storing, buying or transporting or otherwise shipping furs, skins or pelts of fur-bearing animals shall provide and keep for regular inspection:

The name and address of each person from whom furs, skins and pelts of fur-bearing animals have been received or purchased.

The fur catcher license number of the catcher from whom the furs, skins or pelts of fur-bearing animals have been received or purchased.

The number and classification of furs, skins or pelts of fur-bearing animals with reference to kind of fur, skin or pelt.

And the dates such furs, skins or pelts were sold, the person, firm, association or copororation to whom said furs, skins or pelts were sold and the gross amount in dollars and cents received from said sales.

220-2-.24 Possession of Carcass, Untanned Hides or Skins

It shall be a violation of this regulation to have in possession the carcass, untanned hide, or skin of any bird or animal, or any part of said bird or animal if it has been taken, caught or killed in violation of the laws and regulations of this State. It shall be unlawful to have in possession any freshly killed bird or animal protected by law or regulation of this State except during the open season for the taking of same.

220-2-.147 <u>Deer Enclosure Regulation</u>

- (1) The season for hunting all species of deer shall be closed within any enclosure capable of confining deer, where: (1) there exists or has existed any man-made point of access that allows deer to enter the enclosure but restricts their ability to exit the enclosure, including, but not limited to, any man-made ramp, platform, funnel, maze, or one-way gate; or (2) any bait has been placed so as to lure deer through any man-made opening into any such completed enclosure.
- (2) The deer season shall be closed within any such enclosure from the date the owner or operator of the enclosure is notified by Wildlife and Freshwater Fisheries Division Enforcement personnel. The deer season shall remain closed for two years after such devices are removed or such conditions no longer exist. The owner or operator shall notify any persons who may hunt within the enclosure of the closed deer season.

220-2-.138 Licensed Game Breeders

For further information, visit:

www.outdooralabama.com/licenses/commercial-licenses-permits

220-2-.156 Release of Captive Raised Cervidae

It shall be unlawful for any person, firm or corporation licensed under 9-11-30 or 9-11-261, or any buyer or recipient from any of such persons, to knowingly or intentionally release any captive raised member of the family Cervidae into the wild except those areas bounded by enclosures which effectively restrict the egress of such animals.

220-2-.142 Turtle Dealer/Farmer Regulation

- (1) Definitions:
 - "Division" Wildlife and Freshwater Fisheries Division of the Alabama Department of Conservation and Natural Resources.
 - "Director" The Director of the Wildlife and Freshwater Fisheries Division of the Alabama Department of Conservation and Natural Resources.
 - "Turtle Farmer" Any person, firm, or corporation engaged in the business of propagating legally acquired captive indigenous turtles or turtle eggs for commercial purposes.
 - "Turtle Dealer" Any person, firm, or corporation who purchases, imports or exports turtles or turtle eggs for resale or stocking purposes or who sells, offers for sale, or trades for anything of value legally acquired live turtles.
- (2)(a) No person shall take, attempt to take, sell or possess any turtle egg or turtle or parts thereof from the wild in this state, to include public and private waters, for commercial purposes, except those turtle farmers who may take nuisance turtles from privately constructed farm ponds for use as breeder turtles only under specially issued permits from the Direcetor or his designee. Turtles taken under the specially issued nuisance permits shall not be sold or bartered. This is not to prohibit the operations of properly permitted "Turtle Farmers" or "Turtle Dealers" as defined in paragraph (1) as long as those turtles are not taken from the wild.
 - (b) This is not to prohibit the removal of turtles from a privately constructed farm pond by the landowner or his agent while controlling nuisance animals as long as the turtles are not sold or traded for anything of value.
 - (c) Nothing in this regulation prohibits the taking for personal use of up to two legal turtles per day by hand, dip net or hook and line however, no person shall take more than two turtles per day from the wild in this state, to include public and private waters.
- (3)(a) Any person, firm, or corporation engaged in the business of propagating captive turtles or incubating and hatching turtle eggs for restocking, sale, or other commercial purposes must first obtain a turtle farmer's permit from the Director. Each turtle farmer permittee must agree to meet designated standards for enclosure construction and animal care prior to being permitted. Each permittee will file an annual report on forms provided by the Division prior to renewal of their farmer permit. This report will provide the information required by subsection (c) of this regulation. Any person, firm or corporation engaged in the import,

- export, sale or trade of live turtles or turtle eggs must first obtain a "Turtle Dealers" permit from the Director or his designee.
- (b) No person, firm or corporation shall import or cause to be imported, any nonindigenous turtle species for the purpose of propagation. Nonindigenous turtle species may not be propagated within the state.
- (c) All turtles imported into or exported out of the state of Alabama for commercial purposes shall be accompanied by a bill of lading which provides the following information: (1) name of person importing/ exporting the turtles; (2) permit number of person importing/ exporting the turtles; (3) date of shipment; (4) quantity and species of turtles; (5) origin (state and body of water) of shipment; (6) destination of shipment; (7) total value of shipment; and (8) signature of owner/transporter. A copy of the bill of lading shall remain with the shipment and a copy sent to the Division.
- (d) Each turtle farmer report required in this regulation must be filed with the Division prior to renewing their annual permit and must include the following and any other information specified by the Director: (1) permit holder's name and permit number; (2) buyer/seller's name and address; (3) date of transaction; (4) origin (state) of turtles purchased/sold; (5) quantity and species of turtles purchased/sold; (6) amount received/paid for turtles and; (7) signature of permit holder. The Director or other persons as designated for such purposes shall have the power and authority to inspect and examine the books, records, turtles or facilities of each permit holder.

220-2-.154 <u>Standards of Care for Wildlife Used for Public Exhibition Purposes</u>

For further information, visit:

www.outdooralabama.com/licenses/commercial-licenses-permits

220-2-.96 Alligator Farming Regulations

For further information, visit:

www.outdooralabama.com/licenses/commercial-licenses-permits

220-2-.95 Alligator Nuisance Control Hunter Regulations

<u>NOTE</u>: One part of this regulation generally prohibits the feeding or enticement with feed, of any wild American alligator. For other provisions and the full text of the regulation, visit: <u>www.outdooralabama.com/hunting</u>

220-2-.27 <u>Permit to Take Protected Wildlife Causing Crop Damage,</u> <u>Property Damage, or Concern for Human Safety</u>

Protected wildlife causing crop damage, property damage, or a reasonable concern for human safety, may be taken at times and by means otherwise unlawful by first procuring a permit from the Department of Conservation and Natural Resources. Permits for the removal of protected wildlife will be issued by the Commissioner of the Department of Conservation and Natural Resources or his designee if after investigation it has been determined that such protected wildlife should be removed for human safety, or to protect agricultural crops or other property from excessive damage. Feral swine and coyotes are species for which the necessity of demonstrating specific damage is not required. Such permits will only be issued to the person owning the land or his/her official agent or to any person

who has a lease on such lands, provided the lessee has the permission of the landowner to remove protected wildlife. Except for feral swine, permits shall not be issued to take, capture or kill protected wildlife causing damage to crops planted for wildlife management. All wildlife taken shall be disposed of as directed by the issuing agent, and except for feral swine it may not be utilized personally. All feral swine taken under permit must be killed on site in accordance with 220-2-.86.

The means, methods and times for which a permit is valid may be stipulated.

Any person, firm or corporation engaging in the business of wildlife damage control shall obtain a permit from the Department prior to taking, capturing or killing wildlife and shall conduct wildlife damage control only under terms and conditions as specified by the Commissioner or his designee.

A property owner or tenant shall be allowed to take one squirrel, rabbit, raccoon, opossum, beaver or skunk per incident that is causing damage to said individual's property without a permit. A property owner or his agent may take blackbirds without permit when found causing damage or posing a nuisance or health threat.

Persons taking, capturing or killing wildlife under the provisions of this regulation shall abide by all state and local laws and ordinances. Live caught animals may not be relocated across a county line or major river drainage.

220-2-.92 Protected Nongame Species

(1) It shall be unlawful to take, capture, kill, or attempt to take, capture or kill; possess, sell, trade for anything of monetary value, or offer to sell or trade for anything of monetary value, the following nongame wildlife species (or any parts or reproductive products of such species) without a scientific collection permit or written permit from the Commissioner, Department of Conservation and Natural Resources, which shall specifically state what the permittee may do with regard to said species:

(a) FISHES

Common Name

- Cavefish, Alabama
- Cavefish, Southern
- · Chub, Shoal
- Chub, Spotfin
- Darter, Bankhead
- Darter, Blotchside
- Darter, Bluebreast
- Darter, Boulder
- Darter, Brighteye
- Darter, Coldwater
- Darter, Crystal
- Darter, Goldline
- Darter, Halloween
- Darter, Holiday
- Darter, Lipstick
- Darter, Lollipop
- Darter, Rush
- Darter, Scaly Sand
- Darter, Slackwater

Scientific Name

Speoplatyrhinus poulsoni

Typhlichthys subterraneus

Macrhybopsis hyostoma

Erimonax monachus

Percina sipsi

Persina burtoni

Etheostoma camurum

Etheostoma wapiti

Etheostoma lynceum

Etheostoma ditrema

Crystallaria asprella

Percina aurolineata

Percina crypta

Etheostoma brevirostrum

Etheostoma chuckwachatte

Etheostoma neopterum

Etheostoma phytophilum

Ammocrypta vivax

Etheostoma boschungi

Darter, Slenderhead Percina phoxocephala Darter, Snail Percina tanasi Darter, Trispot Etheostoma trisella Darter, Tuscumbia Etheostoma tuscumbia Darter, Vermilion Etheostoma chermocki Darter, Watercress Etheostoma nuchale Logperch, Blotchside Percina burtoni Madtom, Frecklebelly Noturus munitus Madtom, Mountain Noturus eleutherus Minnow, Suckermouth Phenacobius mirabilis Sculpin, Pygmy Cottus paulus Shad, Alabama Alosa alabamae Shiner, Blackmouth Notropis melanostomus Shiner, Blue Cyprinella caerulea Shiner, Bluestripe Cyprinella callitaenia Pteronotropis euryzonus Shiner, Broadstripe Shiner, Cahaba Notropis cahabae Shiner, Dusky Notropis cummingsae Shiner, Ironcolor Notropis chalybaeus Shiner, Palezone Notropis albizonatus Elassoma alabamae Sunfish, Spring Pygmy Scaphirvnchus suttkusi Sturgeon, Alabama Sturgeon, Gulf Acipenser oxyrhynchus desotoi Sturgeon, Lake Acipenser fulvescens Common Name Scientific Name Amphiuma, One-toed Amphiuma pholeter Frog, Gopher Lithobates capito Frog, Mississippi Gopher Lithobates sevosa

(b) AMPHIBIANS

- Frog, River
- Frog, Wood
- Hellbender, Eastern
- Salamander, Reticulated Flatwoods
- Salamander, Eastern Tiger
- Salamander, Green
- Salamander, Red Hills
- Salamander, Seal
- Salamander, Seepage
- Salamander, Small-mouth
- Salamander, Southern Dusky
- Salamander, Southern Red-backed *Plethodon serratus*
- Salamander, Tennessee Cave
- Treefrog, Pine Barrens
- Waterdog, Black Warrior

(c) REPTILES

Common Name

Lizard, Eastern Slender Glass

Lithobates heckscheri Lithobates sylvaticus Cryptobranchus sp. Ambystoma bishopi

Ambystoma tigrinum

Aneides aeneus

Phaeognathus hubrichti

Desmognathus monticola

Desmognathus aeneus Ambystoma texanum

Desmognathus auriculatus

Gyrinophilus palleucus

Hvla andersonii

Necturus alabamensis

Scientific Name

Ophisaurus attenuates longicaudus

•	Lizard, Mimic Glass	Ophisaurus mimicus
•	Skink, Coal	Plestiodon anthracinus
•	Skink, Southeastern Five-lined	Plestiodon inexpectatus
•	Snake, Pine	Pituophis melanoleucus spp.
•	Snake, Eastern Indigo	Drymarchon couperi
•	Snake, Eastern King	Lampropeltis getula getula
•	Snake, Eastern Coral	Micrurus fulvius
•	Snake, Gulf Salt Marsh	Nerodia clarkii clarkii
•	Snake, Prairie King	Lampropeltis calligaster calligaster
•	Snake, Rainbow	Farancia erytrogramma
•	Snake, Black "Speckled" King	Lampropeltis nigra
•	Snake, Southern Hognose	Heterodon simus

Snake, Southern Hognose
 Terrapin, Diamonback
 Tortoise, Gopher
 Turtle, Alabama Red-bellied
 Turtle, All Map
 Turtle, Flattened Musk
 Heterodon simus
 Malaclemys spp.
 Gopherus polyphemus
 Pseudemys alabamensis
 Graptemys spp.
 Sternotherus depressus

Turtle, Alligator Snapping
 Turtle, Razor-backed Musk
 Macrochelys temminikii
 Sternotherus carinatus

Informational Note: See Section 9-11-269, Code of Alabama 1975, relating to protection of the flattened musk turtle (*Sternotherus depressus*).

(d) BIRDS

All nongame birds are protected under the provisions of this regulation except crows, starlings, English sparrows, Eurasian collared doves, pigeons, and other non-native species.

(e) MAMMALS

Common Name Scientific Name

Common 1 tune Selentific 1 tune						
•	Bat, Baraziliam Free-tailed	Tadarida brasiliensis				
•	Bat, Eastern Small-foot Myotis	Myotis myotis leibii				
•	Bat, Gray Myotis	Myotis grisescens				
•	Bat, Indiana	Myotis sodalist				
•	Bat, Little Brown	Myotis lucifugus				
•	Bat, Northern Long-eared	Myotis septentrionalis				
•	Bat, Northern Yellow	Lasiurus intermedius				
•	Bat, Rafinesque's Big-eared	Corynorhinus rafinesquii				
•	Bat, Southeastern	Myotis austroriparius				
•	Bat, Tricolored	Perimyotis subflavus				
•	Gopher, Southeastern Pocket	Geomys pinetis				
•	Manatee, West Indian	Trichechus manatus				
•	Mouse, Alabama Beach	Peromyscus polionotus ammobates				
•	Mouse, Meadow Jumping	Zapus hudsonius				
•	Mouse, Perdido Key Beach	Peromyscus polionotus trissylepsis				
•	Shrew, Pygmy	Sorex hoyi				
•	Shrew, Smoky	Sorex fumeus				
•	Cottontail, Appalachian	Sylvilagus obscurus				
•	Rabbit, Marsh	Sylvilagus palustris				
•	Skunk, Spotted	Spilogale putorius				

Weasel, Long-tailed

Allegheny, Woodrat

Mustela frenata Neotoma magister

(f) Other State or Federally protected nongame species.

- It shall be unlawful for any person to take, capture, kill or possess any bullfrog (Lithobates catesbeianus) or pig frog (Lithobates grylio) from the public waters of this state for commercial purposes. Furthermore it shall be unlawful for any person to take, capture, kill or possess more than twenty (20) bullfrogs and pig frogs in aggregate from the public waters of this state during any twenty-four (24) hour period from 12 noon to the following 12 noon.
- It shall be unlawful for any person to sell, offer for sale or trade anything (3) of value or posses alive any Eastern Diamondback Rattlesnake (Crotalus adamanteus) without a permit from the Commissioner. Nothing herein is intended to prevent the relocation of live Eastern Diamondback Rattlesnakes to suitable habitat when conducted in the same day as capture and with landowner permission.

220-2-.98 **Invertebrate Species Regulation**

(1) It shall be unlawful to take, capture, kill, or attempt to take, capture or kill; possess, sell, trade for anything of monetary value, or offer to sell or trade for anything of monetary value, the following invertebrate species (or any parts or reproductive products of such species) without a scientific collection permit or written permit from the Commissioner, Department of Conservation and Natural Resources, which shall specifically state what the permittee may do with regard to said species:

(a) Common Name

Alabama cave cravfish

Alabama cave shrimp

Alabama creekmussel

Alabama creekshell

Alabama hickorynut Alabama lamp mussel

Alabama moccasinshell

Alabama pearlshell

Alabama rainbow

Alabama spike

American burying beetle

Ample elimia

Angled marstonia

Angular dwarf crayfish

Anthony's riversnail

Armored marstonia

Armored rocksnail

Auger elimia

Black mudalia

Black sandshell

Boxclaw crayfish

Brooch elimia

Burrowing bog crayfish

Cahaba ancylid

Scientific Name

Cambarus ionesi

Palaemonias alabamae

Strophitus connasaugaensis

Anodontoides radiates

Obovaria unicolor

Lampsilis virescens

Medionidus acutissimus

Margaritifera marrianae

Villosa nebulosa

Elliptio arca

Nicrophorus americanus

Elimia ampla

Marstonia angulobasis

Cambarellus lesliei

Athearnia anthonyi

Marstonia pachyta

Lithasia armigera

Elimia teretria

Elimia melanoides

Ligumia recta

Cambarus distans

Elimia broccata

Creaserinus burrisi

Rhodacmea cahawbensis

Cahaba pebblesnail Clappia cahabensis Cajun dwarf crayfish Cambarellus shufeldtii Canoe creek clubshell Pleurobema athearni Capillaceous crayfish Procambarus capillatus Celestial crayfish Procambarus holifieldi Chattahoochee crayfish Cambarus howardi Chipola slabshell Elliptio chipolaensis Choctaw bean Obovaria choctawenis Cobble elimia Elimia vanuxemiana Cockle elimia Elimia cochliaris Cockscomb crayfish Procambarus clemmeri Coosa creekshell Villosa umbrans Coosa moccasinshell Medionidus parvulus Marstonia hershleri Coosa pyrg Coosa River spiny crayfish Faxonius spinosus Corpulent hornsnail Pleurocera corpulenta Cracking pearly-mussel Hemistena lata Creeper Strophitus undulatas Crisscross crayfish Procambarus marthae Cumberland combshell Epioblasma brevidens Cumberland moccasinshell Medionidus conradicus Cumberland monkeyface Theliderma intermedia Cylindrical lioplax Lioplax cyclostomaformis Delicate spike Elliptio arctata Depression crayfish Cambarus rusticiformis Downy rainbow Villosa villosa Epioblasma ahlstedti Duck river dartsnapper Elktoe Alasmidonta marginata Engraved elimia Elimia perstriata Procambarus escambiensis Escambia crayfish Etowah heelsplitter Lasmigona etowaensis Fanshell Cyprogenia stegaria Hamiota altilis Fine-lined pocketbook Fine-rayed pigtoe Fusconaia cuneolus Fire elimia Elimia exusta Fireback crayfish Cambarus pyronotus Flat pebblesnail Lepyrium showalteri Flatnose crayfish Procambarus planirostris Flaxen elimia Elimia boykiniana Flint river crayfish

Fireback crayfish
Flat pebblesnail
Flatnose crayfish
Flaxen elimia
Flint river crayfish
Florida floater
Fuzzy pigtoe
Georgia pigtoe
Greensaddle crayfish
Gulf moccasinshell

Cambarus pyronotus
Lepyrium showalteri
Procambarus planirostris
Elimia boykiniana
Flinta boykiniana
Faxonius cooperi
Utterbackia peggyae
Pleurobema stroadianum
Georgia pigtoe
Pleurobema hanleyianum
Greensaddle crayfish
Cambarus manningi
Medionidus penicillatus

Heavy pigtoe Pleurobema taitiana
Inflated heelsplitter Potamilus inflatus
Inflated spike Elliptio purpurella
Jacknife crayfish Procambarus hubbelli

Kidneyshell

• Lacon exit cave crayfish

• Lacy elimia

Lagniappe crayfish

• Latticed elimia

• Lavender burrowing crayfish

Least crayfish

Lilyshoals elimia

Linear cobalt crayfish

Longnose crayfish

Longsolid

Manitou cavesnail

Mississippi pigtoe

Mobile crayfish

Monkeyface

Moss pyrg

Mountain fork crayfish

• Mountain midget crayfish

Mucket

Muddy rocksnail

Narrow pigtoe

Oblong rocksnail

Ohio pigtoe

Okaloosa crayfish

Orangenacre pocketbook

Oval pigtoe

Ovate clubshell

Oyster mussel

Painted creekshell

Painted rocksnail

• Pale Lilliput

• Panhandle crayfish

Peninsula crayfish

• Phantom cave crayfish

Pheasantshell

Pink mucket

Plicate rocksnail

• Prickly cave crayfish

• Princess elimia

• Prominence riverlet crayfish

Purple bankclimer

Puzzle elimia

Pyramid pigtoe

• Rabbitsfoot

Rayed kidneyshell

Rough hornsnail

Rough pigtoe

Round ebonyshell

Round hickorynut

Ptychobranchus fasciolaris

Cambarus laconensis

Elimia crenatella

Procambarus lagniappe

Elimia mihalcikae

Creaserinus byersi

Cambarellus diminutus

Elimia annettae

Cambarus gentryi

Cambarus longirostris

Fusconaia subrotunda

Antrorbis breweri

Pleurobema beadleianum

Procambarus lecontei

Theliderma matanevra

Marstonia scalariformis

Cambarus diupalma

Cambarus parvoculus

Actinonaias ligamentina

Lithasia salebrosa

Fusconaia escambia

Leptoxis compacta

Pleurobema cordatum

Procambarus okaloosae

Hamiota persovalis

Pleurobema pyriforme

Pleurobema perovatum

Epioblasma capsaeformis

Villosa taeniata

Leptoxis coosaensis

Toxolasma cylindrellus

Procambarus evermani

Procambarus paeninsulanus

Cambarus pecki

Actinonaias pectorosa

Lampsilis abrupta

Leptoxis plicata

Cambarus hamulatus

Elimia bellacrenata

Hobbseus prominens

Elliptoideus sloatianus

Elimia varians

Pleurobema rubrum

Theliderma cylindrica

Ptychobranchus foremanianus

Pleurocera foremani

Pleurobema plenum

Reginaia rotulata

Obovaria subrotunda

Round pigtoe Pleurobema sintoxia Round-ribbed elimia Elimia nassula Round rocksnail Leptoxis ampla Pleurocera alveare Rugged hornsnail Faxonius durelli Saddle crayfish Salt Spring hydrob Pseudotryonia grahamae Sculpin snail Stiobia nana Sculptured pigtoe Cyclonaias infucata Plethobasus cyphyus Sheepnose Shelta cave crayfish Orconectes sheltae Shiny pigtoe Fusconaia cor Shiny-rayed pocketbook Hamiota subangulata Shrimp crayfish Faxonius lancifier Skirted hornsnail Pleurocera pyrenella Pleuronaia dolabelloides Slabside pearlymussel Slackwater crayfish Cambarus halli Slender campeloma Campeloma decampii Slenderclaw crayfish Cambarus cracens Slippershell mussel Alasmidonta viridis Smoothnose crayfish Procambarus hybus Snuffbox Epioblasma triquetra Southeastern prairie crayfish Procambarus hagenianus hagenianus Southern clubshell Pleurobema decisum Southern combshell Epioblasma penita Southern elktoe Alasmidonta triangulata Southern hickorynut Obovaria jacksoniana Southern kidneyshell Ptychobranchus jonesi Southern pigtoe Pleurobema georgianum Southern purple lilliput Toxolasma corvunculus Southern sandshell Hamiota australis Southern White River crayfish Procambarus zonangulus Speckled burrowing crayfish Creaserinus danielae Speckled crayfish Cambarus lentiginosus Spectaclecase Margaritifera monodonta Spike Eurynaia dilatata Spindle elimia Elimia capillaris Leptoxis picta Spotted rocksnail Procambarus lewisi Spur crayfish Squat elimia Elimia variata Stately elimia Elimia dickinsoni Straightedge crayfish Procambarus hayi Striate hornsnail Pleurocera striata Sweet home Alabama cave crayfish Cambarus speleocoopi Tallapoosa crayfish Cambarus englishi Tapered pigtoe Fusconaia burkei Teardrop elimia Elimia lachryma Tennessee bean Venustaconcha trabalis Tennessee bottlebrush crayfish Barbicambarus simmonsi Tennessee clubshell Pleurobema oviforme Tennessee heelsplitter Lasmigona holstonia Tennessee pigtoe Pleuronaia barnesiana Triangular kidneyshell Ptychobranchus greenii Tulotoma Tulotoma magnifica Twisted dwarf crayfish Cambarellus rotatus Vernal crayfish Procambarus viaeviridis Warrior pigtoe Pleurobema rubellum Warty rocksnail Lithasia lima Watercress Snail Fontigens nickliniana White sping cave crayfish Cambarus veitchorum White wartyback Plethobasus cicatricosus Wicker ancylid Rhodacmea elatior Zebra crayfish Cambarus clairitae

(b) Other State or Federally protected invertebrate species. In addition any required federal permits for federally protected species must be obtained.

220-2-.97 Alligator Protection Regulation

Except to the extent otherwise provided by Act No. 89-874, H. 17, 1989 Regular Session, Rule 220-2-.95, Rule 220-2-.96, or any other law or regulation enacted or adopted by the Alabama Legislature or Department of Conservation and Natural Resources, it shall be unlawful to possess, take, capture, or kill, or attempt to possess, take, capture, or kill, any alligator, or the skins, meat, eggs, or parts thereof.

220-2-.34 Game Fish Designated

The following shall be named and designated as game fish:

All members of the sunfish family (Centrarchidae) to include:

Black Bass – largemouth, smallmouth, spotted, Alabama, shoal, and those species formerly known as "redeye" bass, which are now known separately as Coosa, Warrior, Cahaba, Tallapoosa, and Chattahoochee bass, based on their respective drainages. The Alabama bass was formerly known as spotted bass in the Mobile drainage.

Bream – rock bass, flier, shadow bass, warmouth, redbreast, bluegill, longear, and redear (shellcracker).

Crappie – black and white crappie.

All members of the temperate bass family (Moronidae) to include:

Temperate Bass – saltwater striped, white, and yellow bass and any hybrids thereof.

All members of the pike family (Esocidae) to include:

Pickerel - chain, redfin, and grass pickerel.

The following members of the perch family (Percidae):

Perch - sauger (jack), walleye, and yellow perch.

The following members of the trout family (Salmonidae):

Trout - rainbow trout.

220-2-.35 <u>Seasons, Creel and Size Limits for Fish on Public Waters or Banks Thereof</u>

(1) The following seasons for taking fish in accordance with the below stated times, places, manners and restrictions are hereby established. Unless noted

- below, the seasons for all designated game and commercial fish are open continuously.
- (2) It shall be unlawful for any person to take or have in possession more than the daily limit for any fish as established herein. This shall not apply to fish held live for release by the sponsor or its designated agent after a bonafide fishing tournament provided they are released unharmed to the public waters from which they were taken as soon as reasonably possible on the same day they were taken. This does not obligate the sponsor or its designated agent to release dead or dying fish.
- (3) Except as otherwise noted, it shall be unlawful to possess any fish less than or greater than size restrictions as established herein. Size restrictions on all fish are determined by measuring from the front of the mouth to the tip of the tail with both mouth and tail closed. Except as otherwise provided for certain State and Federally owned and/or managed fishing lakes and ponds, the daily creel, possession limits and size restrictions for fish in all public waters of this State shall be as follows:

Daily Creel Limits, Possession Limits and Size Limits

- (c) Sauger 5
 It is illegal to possess any Sauger less than 15 inches in total length.
 (d) White Bass 15
- (e) Yellow Bass 15
- (f) Saltwater Striped Bass, and Hybrids or Combinations ______15 No more than five of the 15 may exceed 22 inches in total length. See exceptions for Lewis Smith, Inland, Yates, and Thurlow reservoirs and
- (g) Crappie 30
 It is illegal to possess any crappie less than nine inches in total length taken from Alabama public waters, including Aliceville Reservoir and Pickwick Reservoir. Waters exempt from the nine-inch crappie limit

Lake Martin.

include impoundments less than 500 surface acres, and the reciprocal waters of the Chattahoochee River and Impoundments and their tributaries, Bear Creek Reservoir (Big Bear Lake of the B.C.D.A. Lakes), Lake Jackson at Florala and Weiss Reservoir. See exception for Weiss Reservoir.

- (h) Yellow Perch No Limit (i) Catfish (under 34 inches) No Limit (j) Catfish (over 34 inches) _____1 This size limit shall not apply to catfish harvested from the Perdido, Conecuh, Blackwater, Yellow, Choctawhatchee, Chipola, Chattahoochee rivers basins. It shall be unlawful to transport live catfish 34 inches in length or greater beyond the boundaries of this state. (k) Bream 50 Rainbow Trout 5 It shall be unlawful to cull from the creel any trout caught from the Sipsey Fork from Lewis Smith Dam downstream to the confluence with the Mulberry Fork. (See paragraph 5). (m) Alligator Gar_____1 All alligator gar caught with commercial or non-game fishing gear must be immediately returned to the water with the least possible harm. (n) Sturgeon Closed Season
- possible harm.

 (o) Paddlefish or Spoonbill. Closed Season

 All paddlefish must be immediately returned to the water with the least possible harm.

All sturgeon must be immediately returned to the water with the least

- (4) **SIZE LIMITS** As provided for above, as posted in State and Federally owned and/or managed public fishing lakes and ponds, and as follows:
 - (a) <u>Chattahoochee River Tributaries</u> It is illegal to possess shoal bass in Little Uchee, Uchee, Osanippa, Halawakee and Wacoochee creeks.
 - (b) Guntersville Reservoir and Its Tributary of Town Creek It is illegal to possess any largemouth or smallmouth bass less than 15 inches in total length.
 - (c) <u>Harris Reservoir</u> It is illegal to possess any largemouth bass between 13 inches and 16 inches in total length.
 - (d) <u>Lake Jackson at Florala</u> Creel limit of five black bass greater than 12 inches in total length. Only one of the five can be over 22 inches in total length.
 - (e) <u>Inland Reservoir</u> It is illegal to possess more than two saltwater striped bass that exceed 22 inches in total length in the daily creel limit and only one of those may exceed 30 inches in total length.
 - (f) <u>Lewis Smith Reservoir</u> It is illegal to possess more than two saltwater striped bass that exceed 22 inches in total length in the daily creel limit. It shall be unlawful to intentionally cull from the creel any saltwater striped bass from June 15th to October 15th. (See paragraph 5)
 - (g) Lewis Smith Reservoir It is illegal to possess any black bass between 13 inches and 15 inches in total length.
 - (h) <u>Little Bear Creek Reservoir of the B.C.D.A. Lakes</u> It is illegal to possess largemouth bass between 13 inches and 16 inches in total length.

- (i) <u>Lake Martin</u> It is illegal to possess more than two saltwater striped bass that exceed 22 inches in total length in the daily creel limit. It shall be unlawful to intentionally cull from the creel any saltwater striped bass from June 15th to October 15th(See paragraph 5)
- Pickwick Reservoir It is illegal to possess any smallmouth bass or largemouth bass less than 15 inches in total length.
- (k) Thurlow Reservoir It is illegal to possess more than two saltwater striped bass that exceed 22 inches in total length in the daily creel limit and only one of those may exceed 30 inches in total length.
- (l) Walter F. George Reservoir (Lake Eufaula) and its Tributaries It is illegal to possess any largemouth bass less than 14 inches in total length.
- (m) Weiss Reservoir It is illegal to possess crappie less than 10 inches in total length.
- (n) West Point Reservoir and its Tributaries It is illegal to possess any largemouth bass less than 14 inches in total length.
- (o) Wheeler Reservoir It is illegal to possess any smallmouth bass less than 15 inches in total length.
- (p) Wilson Reservoir and Its Tributaries of Big Nance and Town Creeks - It is illegal to possess any smallmouth bass less than 15 inches in total length.
- (q) Yates Reservoir It is illegal to possess more than two saltwater striped bass that exceed 22 inches in total length in the daily creel limit and only one of those may exceed 30 inches in total length.
- (r) <u>Chattahoochee River and Impoundments and Tributaries</u> Special creel limits apply in reciprocal waters as specified under regulation 220-2-.122.
- (5) For the purposes of this regulation in paragraph (3)(1), (4)(f), and (4)(i), "culling" shall be defined as removing and releasing a fish from the creel (live well, stringer, basket, bucket, cooler, or other container) whether it is replaced or not.

220-2-.159 Special Duck River Reservoir Daily Creel and Possession Limits for Sport Fish

The following special daily creel and possession limits for taking fish in the Duck River Reservoir are hereby established. All other applicable rules and regulations promulgated by the Department of Conservation and Natural Resources apply.

- (a) **Black Bass**: It is illegal to possess black bass in the Duck River Reservoir.

220-2-.57 Daily Creel Limits - U.S. Forest Service Lands

Effective immediately, the following creel limits shall exist for Open, Buck, Ditch and Otter Ponds, located on U. S. Forest Service lands in Covington County:

A daily creel limit of 20 bream, 2 bass, 5 catfish per person, the limits representing aggregate totals from any or all of the four ponds.

220-2-.61 <u>Creel, Possession and Size Limits for Federally Owned</u> and Managed Ponds and Lakes

The daily creel, possession and size limits for game fish and catfish in Federally owned and managed ponds and fishing lakes in the State of Alabama shall be as posted at each pond or lake. Creel, possession and size limits for fish not posted shall be the same as otherwise provided for all public waters of this State.

220-2-.122 Georgia Reciprocal Fishing Agreement Regulation

- (1) This regulation shall apply to those waters referred to in this regulation which are covered by the reciprocal agreement with the State of Georgia and which are within the jurisdiction of the State of Alabama, Department of Conservation and Natural Resources, Division of Wildlife and Freshwater Fisheries.
- (2) The State of Alabama and the State of Georgia have a reciprocal agreement concerning fishing in certain reciprocal waters, whereby fishing licenses of Georgia and Alabama are mutually recognized for fishing from the banks or on the waters of the Chattahoochee River forming the boundary between Alabama and Georgia and all impoundments thereon as now exists or which may exist in the future, with the exception of that portion of West Point Reservoir lying upstream (north) of Georgia Highway 109 bridge on the Chattahoochee River arm of said reservoir. The waters covered by this agreement do not include other streams or tributaries which flow into the Chattahoochee River or its impoundments.
- (3) For the purpose of this agreement, "sport fishing" shall be defined as the lawful taking by ordinary hook and line, pole, casting reel and rod and use of artificial lures, spinning reel and rod, or fly rod.
- (4) The term "commercial fishing" shall be defined as the legal taking of nongame fish by any person from either state.
- (5) No person shall take, catch, or have in possession on any one day, more than fifty (50) in the aggregate of all of the following species or more than one day's creel limit for any species. The daily creel limit shall be as follows:

(6) Nets shall not be used to take fish from any of the waters covered by this agreement provided, however, minnow seines, dip nets and cast nets meeting the requirements of the respective states for catching minnows for use as live bait are hereby permitted, and provided further that baskets and snaglines may be used for catching and taking non-game fish, upon securing from the proper authority or authorities of the state upon whose side of the boundary line between the states such basket or snagline is used, any license required

- for the use of such basket or snagline, and upon compliance with any other laws or rules of the state governing the use of such baskets or snagline.
- (7) Fish may not be caught or taken by any hook or combination of hooks pulled through the water (snatching); provided however, said hooks may be so used with bait and/or lures to entice fish to strike or bite such bait or lure.
- (8) Snaglines, trotlines and wire baskets may be used for catching and taking fish in any of the waters covered by this agreement according to the laws, rules and regulations of the state in which the fishing takes place.

RECIPROCAL AGREEMENT - MISSISSIPPI

Reciprocal Agreement Pertaining to Sport Fishing on the Tennessee River. Reciprocal agreements are in effect whereby sports fishing licenses of Mississippi and Alabama are mutually recognized for fishing either the water or from the banks of said water of the following part of the Tennessee River or embayment or impoundments.

All that part of the Tennessee River and its embayment and impoundments between the junction of the Tennessee-Alabama-Mississippi line and a north-south line projected across the Tennessee River from the eastern end of the old Riverton Lock, except and exclusive of that part of the Big Bear Embayment lying south of the Southern Railroad bridge.

All that part of the Tombigbee River, its embayments, impoundments and navigation channel, from river mile 322 to the Aliceville Lock and Dam.

Creel limits pertaining to sport fishing of Alabama shall apply to Mississippi licenses when fishing in the State of Alabama and the creel limits pertaining to sport fishing in the State of Mississippi shall apply to Alabama licenses when fishing in the State of Mississippi.

RECIPROCAL AGREEMENT - TENNESSEE

Reciprocal Agreement Pertaining to Tennessee River-Pickwick Lake. A reciprocal agreement is in effect between the Tennessee Wildlife Resources Agency and the Alabama Department of Conservation and Natural Resources to recognize the sport fishing licenses of the two states within the impounded waters of the Tennessee River-Pickwick Lake lying within Hardin County, Tennessee, and Lauderdale County, Alabama, from Pickwick Dam (approximately TRM 207.8) upstream to where the common boundary line of Colbert County, Alabama, and Tishomengo County, Mississippi, meet the Lauderdale County, Alabama, boundary line at approximately TRM 224.8. It is agreed that:

Sport fisherman duly licensed or legally exempt from license requirements by the State of Tennessee may, without further license, fish with ordinary hook and line, pole, casting, spinning, and fly rods and reels, and use artificial lures and natural bait in the area of Pickwick Lake described above.

Likewise, sport fishermen duly licensed or legally exempt from license requirements by the State of Alabama may, without further license, fish with ordinary hook and line, pole, casting, spinning, and fly rods and reels, and use artificial lures and natural bait in the area of Pickwick Lake described above.

Except for licenses and fishing methods covered in this agreement, all creel limits, size limits, and other laws, rules and regulations enacted by the State having jurisdiction must be adhered to while fishing in that state's waters.

220-2-.45 Commercial or Non-Game Fish Designated

The following shall be designated as commercial or non-game fish: Freshwater Drum, Buffalo, Carp, Channel Catfish, all members of the Catfish family, Paddlefish (Spoonbill), Spotted Sucker, all members of the Sucker family including the species known as Red Horse and Black Horse, Bowfin and all members of the Gar family, and mullet taken or attempted to be taken north of the line specified in paragraph (1) of 220-2-.42 subject to the exception provided in paragraph (3) thereof.

220-2-.47 Commercial Fishing Restrictions

- (1) Areas Restricted to Use of Nets and/or Slat Boxes -
 - (a) Public Waters: It is hereby made illegal for any person to place any gill net, trammel net, hoop net or fyke net in the public waters of this State, in such a way that it extends more than half way across any river, creek, stream, slough or bayou and no net shall be placed closer than 50 feet to any other net.
 - (b) Public Impounded Waters: It is hereby made illegal for any person to place any gill net, trammel net, hoop net, fyke net or slat box closer than 25 feet from the water's edge in any public impounded water of this State, and provided further that on the Tennessee River, or its impoundments no person shall place a net closer than 100 feet from the water's edge and no person shall place any net or slat box within 300 feet above or below any tributary of the Tennessee River.
 - (c) It shall be unlawful to use nets of any type for fishing purposes in all impounded public waters and tributaries thereto of Alabama in which Morone saxatilis, commonly known as saltwater striped bass, have been stocked. Nothing in this regulation shall be construed so as to preclude the lawful use of set lines, trot lines, or snag lines for the taking, killing or catching of commercial or non-game fish from said waters. The following lakes have been stocked: Lake Martin, Lake Jordan, Lake Mitchell, Lay Lake, Jones Bluff (name changed to R. E. "Bob" Woodruff Lake), Logan Martin, Neeley Henry and Weiss Lake. (These bodies of water were stocked prior to the original enactment of this regulation dated December 12, 1972.)
 - (d) It shall be unlawful to use nets of any type for commercial fishing purposes in all public impounded waters of Alabama having 3,000 or less surface acres. A list of these lakes is as follows:

MPOUNDMENT	COUNTY
Gantt	Covington
Point A	Covington
01:	Т1

Oliver Tuscaloosa Inland Blount

Thurlow Elmore, Tallapoosa Yates Elmore, Tallapoosa

Opelika City Lake Lee

Purdy Shelby, Jefferson

Thollocco Dale
Oliver Russell
Goat Rock Lee
Columbia Houston
Little Bear Creek Franklin

Upper Bear Creek Marion, Franklin, Winston

Bear Creek Franklin

- (2) It shall be unlawful to set and leave unattended in the public fresh waters of the State of Alabama for more than seven (7) consecutive days all fishing gear, including but not limited to, trot, snag and snare lines, hoop, fyke, gill and trammel nets, and slat traps and/or baskets; provided however, that any set line or bush hook left unattended for 48 hours may be removed by Game and Fish Division personnel and destroyed.
- (3) It shall be unlawful to use nets of any type for commercial fishing purposes in the area of Wheeler Wildlife Refuge between Interstate 65 and U. S. Highway 31 and in the area of Limestone Bay, during the period of October 15 through February 15 of each year.

220-2-.130 Prohibition of Commercial or Non-Game Fish Sales and Commercial Gear Use in Specific Advisory Areas

- (a) It shall be illegal to fish with the aid of commercial gear in any specific portion of the public waters of the State under the jurisdiction of the Division of Wildlife and Freshwater Fisheries as provided in Rule 220-2-.42 where there has been a fish consumption advisory issued by the State Department of Public Health on any commercial or non-game fish species. The provisions of this paragraph shall not apply to persons taking fish pursuant to a valid permit issued pursuant to Section 9-11-231, Code of Alabama 1975.
- (b) In addition, it shall be illegal to sell or offer for sale any fish taken from such waters regardless of the method by which the fish are taken.

220-2-.43 Unlawful to Willfully Waste Paddlefish

No person shall take paddlefish from the public waters of this state, remove the roe and willfully waste the remainder of this fish.

220-2-.46 <u>Legal Methods and Equipment for the Taking of Commercial or Non-Game Fish</u>

The following are hereby designated as legal fishing equipment and methods for the taking of commercial or non-game fish or other unprotected fish in the fresh waters of this State. Any other equipment or methods used in the taking of commercial or non-game fish or other unprotected fish is a violation of this regulation.

- (1) By Licensed or Licensed-Exempt Sport Fishermen -
 - (a) Rod and Reel
 - (b) Hook and Line
 - (c) Trot Line
 - (d) Set Line, including limb lines and jug lines
 - (e) Snag Line or Snare Line
 - It shall be unlawful to fish any trotline, snag or snare line without plastic or metal tag attached containing the owners name and either their address or fishing license number or phone number.
 - 2. It shall be unlawful for any fisherman other than a licensed commercial fisherman to fish one or more trotline, snag or snare line or combination thereof containing more than 100 hooks.
 - (f) Bowfishing with any longbow, recurve bow, compound bow, crossbow equipped with a working safety or sling bow using barbed arrows attached by line to the bow, float, vessel or shooter.
 - (g) Spear or Similar Instruments (underwater) by Special License

- (h) Gigs or Grabbling
 - 1. Grabbling, noodling, or hand fishing by means of hands, stick (reed, pvc pipe, string, or other similar object), or single barbless hook attached to stick (reed, pvc pipe, string, or other similar object).

 2. Treble hooks, multi hooks, or any barbed hooks are prohibited.
- (i) It shall be unlawful to set and leave unattended in the public waters of the State of Alabama for more than seven consecutive days all fishing gear provided, however, that any set line or bush hook left unattended for 48 hours may be removed by Game and Fish Division personnel and destroyed.
- (2) By Licensed Commercial Fishermen (All commercial gear is required to be tagged pursuant to Code of Ala. 1975, § 9-11-22 with the license number of the commercial fisherman owning the equipment imprinted on the tag and have the location of the equipment marked pursuant to Code of Ala. 1975, § 9-11-147.
 - (a) Trot Line
 - (b) Snag Line
 - (c) Set Line, including limb lines and jug lines
 - (d) Hoop and Fyke Nets the mesh of which is not less than 1 1/4 inches from knot to knot with a stretch or spread of not less than 2 1/2 inches after said net has been tarred and/or shrunk.
 - (e) Gill and Trammel Nets the mesh of which is not less than 3 inches knot to knot with a stretch or spread of not less than 6 inches after net has been shrunk.
 - (f) Slat Trap or Slat Basket made entirely of wood or plastic strips or slats in a boxlike or cylinder shape. At least 18 inches of the slat trap opposite the muzzle, including the end, shall be constructed with wood or plastic slats or strips of a width not greater than 3 inches running lengthwise or vertically of the trap and with a space between strips or slats of not less than one and one-eighth inches (1 1/8"), and provided further that any restrictions (which must be wood or plastic) between muzzle and back of trap or basket contain an opening of at least two (2) inches square to permit free passage of fish within said box or basket.

Provided further it shall be legal to use a trap made of round solid plastic, provided at least eighteen inches of the trap opposite the muzzle, including the end, shall have parallel openings a minimum of 1 1/8 inches wide running lengthwise or vertically of the trap. There shall be a maximum of three inches of solid material between the 1 1/8 inch parallel openings. The muzzle of such trap shall be constructed of netting with a mesh of at least 1 ½ inches knot to knot with a stretch of 2 ½ inches. Only a single muzzle may be used and the muzzle shall be attached to the trap with 100% cotton material only. There shall be a minimum opening of two inches square between the muzzle and the back of the fish trap. Any round plastic trap not conforming to these guidelines shall be illegal.

- (3) By Licensed Wire Basket Fishermen Any person who possesses a valid wire basket license may fish such baskets in compliance with Code of Alabama 1975, §§ 9-11-190 through 9-11-198.
 - (a) In the following counties a maximum of 4 wire baskets with a mesh of one (1) inch or larger:

Autauga	Crenshaw	Marion	Wilcox
Barbour	Dale	Monroe	Walker (except
Bibb	Dallas	Perry	Lewis M. Smith
Butler	Escambia	Pickens	Reservoir)
Calhoun	Fayette	Pike	
Chambers	Franklin	Randolph	
Chilton	Greene	Russell	
Choctaw	Hale	St. Clair	
Clarke	Henry	Sumter	
Cleburne	Lamar	Talladega	
Coffee	Lee	Tallapoosa	
Coosa	Lowndes	Tuscaloosa	
Covington	Marengo	Washington	

(b) In Elmore County a maximum of three (3) wire baskets with a mesh of one (1) inch or larger may be fished provided that only one (1) wire basket may be fished in Lake Jordan and only two (2) wire baskets may be fished in Lake Martin. Wire baskets may not be used in any other areas of Elmore County except as listed above.

220-2-.04L Wire Basket Fishing Regulation - Shelby County

Any person who possesses a valid wire basket license may fish such baskets in Shelby County under the provisions as set out by the Code of Alabama 1975, Section 9-11-190 through Section 9-11-198; provided, however, that such baskets shall have a wire mesh of two (2) inches.

220-2-.70 Use of Wire Baskets in Jefferson County

Any person properly licensed under the provisions of Act No. 83-482, Acts of Alabama, Regular Session, 1983, is hereby authorized to take, catch or kill non-game fish from the public waters of Jefferson County (except in municipal parks) by the use of wire baskets having a mesh of one (1) inch or larger. Persons are restricted to four (4) such licenses per person and are restricted to the use of four (4) wire baskets per person and the use of said baskets shall be governed strictly in accordance with the provisions of Act No. 83-482, Acts of Alabama, Regular Session 1983.

220-2-.39 <u>Legal Methods of Taking Minnows, Shad, and Suckers for Bait and Mullet in Freshwater</u>

It is hereby made lawful to take minnows, shad, and the following species of suckers: spotted sucker, Minytrema melanos; black redhorse, Moxostoma duquesnei; golden redhorse, Moxostoma erythrurum; and the blacktail redhorse, Moxostoma poecilurum; by the use of a cast net, minnow jug, minnow basket, not to exceed 24 inches in length, 12 inches in diameter, with funnel entrance not more than one inch in diameter, or dip net or seine, commonly known as a minnow seine, the length of which shall not exceed 25 feet and the width or depth of which shall not exceed 4 feet for the purpose of taking shad, minnows, or the sucker species identified above for the exclusive use as fish bait. However, no seines may be used in un-impounded tributary streams and creeks. Seines are legal gear only in man-made impoundments and in major rivers to include the Alabama, Coosa, Tallapoosa, Tombigbee, Black Warrior, Mobile, Tensaw and Tennessee Rivers. It is illegal to transport suckers caught in the Tennessee River watershed for bait to waters outside the Tennessee River watershed. Further, no suckers caught for bait outside the Tennessee River watershed shall be transported for bait into the Tennessee River watershed. The use of any seine of larger proportions than herein provided is illegal, and the possession of a seine of larger proportions than

herein provided in any public freshwater or on the bank of any such waters shall be prima facie evidence that such net is being used illegally. It is further made lawful to take mullet by cast net in freshwater. The daily creel and possession limit for mullet taken with a cast net will be the same as permitted under Marine Resources Regulation 220-3-.03. All game fish and all commercial or non-game fish, except mullet, as listed under Rules 220-2-.34 and 220-2-.45 taken by nets or seines as allowed under this regulation shall be immediately returned to the water from whence they came with the least possible injury.

220-2-.38 Taking of Suckers Permitted in Certain Counties

It shall be legal for sport fishermen holding a valid sport fishing license to take all species of suckers during any hour of the day or night by the use of gill or trammel nets with a mesh of one inch (1") or more measured from knot to knot (stretch of two inches) in the public waters of Butler, Coffee, Covington, Crenshaw, Dale, Geneva, Henry, Houston, and Pike Counties during the months of January, February and March, provided such nets are checked a minimum of once every 12 hours and marked with buoys of floats visible above the waterline on which the owner's sport fishing license number is listed. Such nets may not be used for taking of suckers or any other fish in the following rivers and impoundments thereof located in the above counties: Conecuh River, Chattahoochee River, Choctawhatchee River, Patsaliga River, Pea River, Sepulga River, and Yellow River. Suckers taken under the provisions of this regulation are for personal use only and may not be sold, traded or bartered.

220-2-.40 Taking Fish in Waterfowl Management Areas and Certain State Lakes

- (1) Whenever the Director of the Wildlife and Freswater Fisheries Division (WFF) of the Department of Conservation and Natural Resources shall announce in writing that a waterfowl feeding pond or lake located on any wildlife management area operated by the Department of Conservation and Natural Resources is to be drained or pumped dry, resulting in the death of fish located in any such pond or lake, such fish of any species may be taken, or attempt to be taken, in any number regardless of creel limits by any holder of a valid fishing license, and in the case of WFF managed state lakes as defined in 220-2.36, possession of a daily permit, by the use of hands, nets, seines, gigs, spears, or snatch hooks. Such fish shall not be taken by the use of explosives, poison, or firearms of any type or description.
- (2) Only those holders of a valid commercial fishing license may sell commercial or non-game fish except catfish. The sale or barter of any game fish or catfish of any species taken by anyone from any area covered under this regulation is hereby prohibited.
- (3) Nothing in this regulation shall be construed or interpreted to legalize any type of fishing equipment for the taking of fish under any circumstances other than those outlined in this regulation. Provided, however, that this regulation shall not apply to the Swan Creek Management Area in Limestone County.
- (4) It shall be unlawful to take fish for commercial purposes and/or to use commercial fishing gear within any dewatering unit within the state during waterfowl season.

220-2-.42 <u>Division of Wildlife and Freshwater Fisheries and Marine</u> Resources Division Jurisdictional Lines for Certain Fishing Licenses and Operations; Use and Possession of Certain Nets

(1) For the purposes of the freshwater fishing licensing requirements of Sections 9-11-53, 53.4, 55, and 56, Code of Alabama 1975, said licenses shall be applicable to such activities as provided for therein which occur north of the below-described line, as well as below said line in those ponds or lakes containing freshwater fish. For the purposes of the saltwater fishing licensing requirements of Sections 9-11-53.1, 53.5, and 55.2, Code of Alabama 1975, said licenses shall be applicable to such activities as provided for therein which occur south of the below-described line. The line is described as follows:

Beginning at the Mississippi State line, a meandering line following U.S. Highway 90 eastwardly to its junction with State Highway 188; State Highway 188 eastwardly to its junction with State Highway 193; State Highway 193 northwardly to its junction with State Highway 163; State Highway 163 northwardly to its intersection with Interstate Highway 10 (except all of the Theodore Industrial Canal); Interstate Highway 10 eastbound lane (except that portion of Interstate Highway 10 which lies north of State Highway 90 Battleship Parkway, in which case the line follows the Battleship Parkway) to Interstate Highway 10's intersection with U.S. Highway 98; U.S. Highway 98 southwardly and eastwardly to its intersection with State Highway 59; State Highway 59 southwardly to its intersection with Baldwin County Highway 20; Baldwin County Highway 20 eastwardly to its intersection with Baldwin County Highway 95; Baldwin County Highway 95 northwardly to its intersection with U.S. Highway 98; U.S. Highway 98 eastwardly to its intersection with the western shore of Perdido Bay; then the western shore of Perdido Bay northwardly to the intersection of the Florida State Line and the mouth of the Perdido River.

- (2) (a) All commercial fishing operations, as well as recreational netting operations, and all gear used in any of such operations, in state jurisdictional waters north of Interstate 10 eastbound lane (except that portion of Interstate Highway 10 which lies north of State Highway 90 Battleship Parkway, in which case the line follows the Battleship Parkway) shall be subject to those laws, rules and regulations of the Division of Wildlife and Freshwater Fisheries of the Department of Conservation and Natural Resources. Provided further, it shall be unlawful to use any net (other than hoop and fyke nets) with mesh size of less than three inches (3") knot toknot with a stretch or spread of less than six inches (6") in the public impounded waters and navigable streams in the state of Alabama north of the line described in this paragraph except as provided for in other regulations or laws of this state.
 - (b) All commercial fishing operations, as well as recreational netting operations, and all gear used in any of such operations, in state jurisdictional waters south of Interstate 10 eastbound lane (except that portion of Interstate Highway 10 which lies north of State Highway 90 Battleship Parkway, in which case the line follows the Battleship Parkway) shall be subject to those laws, rules, and regulations of the

Marine Resources Division of the Department of Conservation and Natural Resources.

- (3) Notwithstanding any provision herein to the contrary, however, from September 1 to December 31, it shall be unlawful to possess a gill net, trammel net, or other entangling net aboard a boat in the Mobile Delta south of L&N Railroad and north of a line running two hundred fifty (250) yards north of and parallel to Highway 90 (Battleship Parkway).
- (4) Notwithstanding any provision herein to the contrary, however, it shall be lawful for any person (provided such person complies with all applicable laws, rules, and regulations) to take, catch, or possess commercial or nongame fish as defined in the laws of Alabama or regulations of the Department of Conservation and Natural Resources, in accordance with the below stated times, places, manners, and means:
 - (a) From January 1 to September 1, in Grass Bay, Chuckfey Bay, Choccolata Bay, Gustang Bay, Big Bay John, Bay Minette Basin and Bay, Little Bay John, Big Bay Bateau, Little Bay Bateau, and John's Bend, Monday through Friday, except official State of Alabama holidays, between the hours of sunrise and sunset, by the use of nets with a mesh size of not less than three inches (3") knot to knot with a stretch or spread of not less than six inches (6"). These nets shall be constantly attended.
 - (b) From January 1 to May 31, in Grand Bay, Polecat Bay, and Bay Delvan, Monday through Friday, except official State of Alabama holidays, between the hours of sunrise and sunset, by the use of nets with a mesh size of not less than the general minimum mesh size for fish other than menhaden for "inside waters" under the jurisdiction of the Marine Resources Division as provided in 220-3-.03; provided that any person in these areas possessing, using, or attempting to use, a gill net with a mesh size less than three inches (3") knot to knot is required to be licensed and permitted under 9-11-141, 9-11-142, and 9-12-113, and shall have such licenses and permit in possession. These nets shall be constantly attended.
- (5) Violations of the provisions of paragraphs (2)(a), (3) and (4) shall be punished as provided by Section 9-11-156, Code of Alabama 1975 or as otherwise provided by law.

220-2-.129 Public Water Stocking

It shall be unlawful to intentionally stock or release any fish, mussel, snail, crayfish or their embryos including bait fish into the public waters of Alabama under the jurisdiction of the Division of Wildlife and Freshwater Fisheries as provided in Rule 220-2-.42 except those waters from which it came without the written permission of a designated employee of the Department of Conservation and Natural Resources authorized by the Director of the Division of Wildlife and Freshwater Fisheries to issue such permit. The provisions of this rule shall not apply to the incidental release of bait into the water during the normal process of fishing.

220-2-.44 Prohibited Methods of Taking Fish

It shall be unlawful:

(1) to drag any hoop net, fyke net, gill net, trammel net or seine, except a legal minnow seine, through any public waters of this State;

- to take, attempt to take, catch or kill any species of fish from public waters by the use of any firearms;
- (3) to take, attempt to take, catch, or kill any species of fish from the public waters by use of any seine, except minnow seine, wire basket, cast net, or any stationary fish trap except as otherwise provided by law;
- (4) to take, attempt to take, catch, or kill any species of fish by means of any trotlines, set lines, snag lines, commercial fishing net, slat box, or wire basket within one-half mile below any lock, dam, or power house on any public water of this State;
- (5) to take, attempt to take, catch, or kill any species of fish by grabbling, noodling, or hand fishing by means of hands with the aid of treble hook, multi hook, or barbed hook:
- (6) to remove or attempt to remove fish from any hoop net, gill net, fyke net, trammel net, slat trap or slat basket, or to move, set or reset any of the said fishing gear listed in this regulation between the hours of sunset and sunrise;
- (7) to fish or attempt to fish in any of the public waters of this State on or from the posted lands of another without first obtaining the permission of the landowner or his agent;
- (8) to fish a slat box or basket without having a metal tag permanently affixed thereto stating thereon the name, address, and license number or tax identification number of the licensee operating and using each slat box.
- (9) to leave any set line or bush hook unattended for more than 48 hours. Further, any set line or bush hook unattended for more than 48 hours may be removed by Game and Fish Division personnel and destroyed.
- (10) to filet a fish while fishing, or to possess filets or to remove the heads of fish while on public waters except when fish are being prepared for immediate cooking and consumption; provided however, that fish may be drawn or gutted with heads left attached.
- (11) to utilize more than three rods and reels or poles or any combination thereof while fishing Weiss Reservoir or Neely Henry Lake.

220-2-.153 Purchase of Game Fish Prohibited

It shall be unlawful for any person to buy or purchase or offer to buy or purchase any game fish that the person knew, or reasonably should have known, was caught or taken from the public fresh waters of this state or any other state.

220-2-.115 Snagging Fish

- (1) For the purpose of this regulation, "snagging" shall be defined as the taking or attempted taking of fish by pulling either a single or group of hooks through the water in any manner which increases the likelihood of impaling fish in body regions other than the mouth.
- (2) It shall be unlawful to take or attempt to take fish by snagging on all waters of the Tennesse River or its impoudments.
- (3) It shall be unlawful to take or attempt to take fish by snagging within 800 feet of any dam on the Coosa River or its impoudments.

220-2-.124 Nonindigenous Aquatic Plant Regulation

For purposes of enforcement of Sections 9-20-1 through 9-20-7, Code of Alabama 1975, enacted by Act No. 95-767, as the "Alabama Nonindigenous Aquatic Plant Control Act", the following list of all nonindigenous aquatic

plants which are prohibited by Section 9-20-3 from being introduced or placed or caused to be introduced or placed into public waters of the state is established:

COMMON NAME

African elodea

alligatorweed

• Brazilian elodea

curlyleaf pondweed

Eurasian watermilfoil

• floating waterhyacinth

• giant salvinia

hydrilla

• hygrophila

limnophila

• parrot-feather

purple loosestrife

rooted waterhyacinth

spinyleaf naiad

• water-aloe

water-lettuce

water chestnut

water spinach

SCIENTIFIC NAME

Lagarosiphon spp

Alternanthera philoxeriodes

Egeria densa

Potamogeton crispus

Myriophyllum spicatum

Eichhornia crassipes

Salvinia molesta

Hydrilla verticillata

Hygrophila polysperma

Limnophila sessiliflora Myriophyllum aquaticum

Lythrum salicaria

Eichhornia azurea

Najas minor

Stratiotes aloides

Pistia stratiotes

Trapa natans

Ipomea aquatica

220-2-.26 Restrictions on Possession, Sale, Importation and/or Release of Certain Animals and Fish

- (1) No person, firm, corporation, partnership, or association shall possess, sell, offer for sale, import, bring, release or cause to be brought or imported into the State of Alabama any of the following live fish or animals:
 - Any Walking Catfish or any other fish of the genus Clarias;
 - Any Piranha or any fish of the genera Serrasalmus, Pristobrycon, Pygocentrus, Catoprion, or Pygopristus:
 - Any Nile Perch, Asian Seabass, Barramundi, or any fish from the genus Lates or Macquaria;
 - Any Giant African Snail or Giant African Land Snail (Lissachtina fulica or Achatina fulica);
 - Any Black Carp of the genus Mylopharyngodon;
 - Any species of sturgeon not native to Alabama;
 - Any species of Chinese perch (Siniperca spp.);
 - Any species of Snakehead fish from the family Channidae (Chanui spp.);
 - Any species of Mud carp (Cirrhinus spp.);
 - Any species of fish "rudd" (Scardinius erythrophthalmus) or "roach" (Rutilus rutilus) or any hybrids of either species;
 - Zander (Sander lucioperca);
 - European Perch (*Perca fluviatilis*);
 - Eurasian Minnow (*Phoxinus phoxinus*);
 - Wels Catfish (Silurus glanis);
 - Prussian Carp (Carassius gibelio);
 - Crucian Carp (Carassius carassisus);
 - Any species of eel from the family of Anguillidae not native to Alabama;

- Amur Sleeper (*Perccottus glenii*);
- Any species of venomous reptile which has never naturally existed in the wild in Alabama including but not limited to venomous snakes of the families Viperidae, Atractaspididae, Elapidae, Hydrophiidae and Colubridae, except for hognose snakes (genus Heterodon);
- Any species of bird, mammal, reptile, or amphibian listed as injurious wildlife under the Lacey Act (18 U.S.C. 42) from the U.S. Fish and Wildlife Service:
- Any species of Tegus (Salvator sp.);
- Any species of Mongoose;
- San Juan Rabbits, Jack Rabbits or any other species of wild rabbit or hare: or

Any of the following from any area outside the state of Alabama: any member of the family Cervidae (to include but not be limited to deer, elk, moose, caribou), species of coyote, species of fox, species of raccoon, species of skunk, wild rodent, or strain of wild turkey, black bear (*Ursus americanus*), mountain lion (*Felis concolor*), bobcat (*Felis rufus*), Pronghorn Antelope (*Antelocapridae*), any nondomestic member of the families *Suidae* (pigs), *Tayassuidae* (peccaries), or *Bovidae* (except bison).

No person, firm, corporation, partnership, or association, shall transport within the state, any member of the above-stated species (whether such member originated within or without the state), except for properly licensed game-breeders pursuant to Section 9-11-31, Code of Alabama 1975, or persons engaged in the interstate transport of any of the above-stated species through the state who are otherwise specifically authorized by permit of the Director of the Division of Wildlife and Freshwater Fisheries or his designee.

- (2) It shall be unlawful to release any tame turkey, or any other turkey, whether wild or tame, into any of the wild areas of this State. The provisions of this regulation shall not apply to any turkeys kept by any farmer or landowner of this State for normal agricultural purposes or for personal consumption.
- (3) Except as authorized by permit issued by the Department prior to the date of this amendment, it shall be unlawful for any person to have in possession any live, protected wild bird or wild animal or live embryo or eggs of these protected wild birds or animals. "Possession" in this section does not include deer restricted by natural or man made barriers as long as the deer remain wild and are not subject to management practices of domesticated animals.
- (4) It shall be unlawful for any person to release any form of mammal, reptile, or amphibian which did not originate from this state, or any captive raised mammal, reptile, or amphibian other than those species raised under a license or permit from the Commissioner.
- (5) It shall be unlawful to release any non-indigenous seafoods, as defined by Section 9-2-80, Code of Alabama, 1975, into any public waters of the state.
- (6) The provisions of this regulation shall not apply to the exceptions provided for in Section 9-2-13(b), Code of Alabama 1975. Accredited educational, research, and rehabilitation facilities shall be exempt from this regulation through the written permission of the Commissioner or his designee.

220-2-.161 Cervid Urine Ban.

- (1) The use or possession of natural cervid urine from cervids outside of Alabama while hunting is prohibited except that cervid urine may be used if produced in a facility that the department determines:
 - (a) complies with a federal or a federally approved chronic wasting disease herd certification program and any federal chronic wasting disease protocols and record requirements;
 - (b) does not allow importation of live cervids;
 - (c) requires that all cervids exported from the facility be tested for chronic wasting disease upon death and the results are reported to the facility;
 - (d) is inspected annually by an accredited veterinarian, including inspection of the herd and applicable records; and
 - (e) maintains a fence at least 8 feet high around the facility and, if the facility is located within 30 miles of a confirmed positive occurrence of chronic wasting disease, is double fenced to prevent direct contact between captive and wild cervids.
- (2) Nothing in this regulation shall prohibit the use, collection, or sale of cervid urine products originating from within the State of Alabama.
- (3) This regulation shall not apply to those urine products which are fully synthetic in composition.

220-2-.162 Wild Baitfish Regulation

Within the jurisdiction of the Alabama Division of Wildlife and Freshwater Fisheries, it shall be unlawful to transport any live baitfish, having been caught or harvested from streams, rivers, public lakes or reservoirs in Alabama, away from the waters in which they are caught. Futher, it is unlawful to import any live baitfish, having been caught or harvested from streams, rivers, public lakes, or reservoirs from any area outside the State of Alabama. For the purposes of this regulation, baitfish are defined as any species of fish or crayfish (Superfamily *Astacoidea*) that are legal to use as bait for recreational or commercial fishing in Alabama

This regulation does not prohibit the possession or the use of live baitfish on or within the waters from which they have been caught or harvested. Nor does it prohibit the possession, importation, or use of live baitfish acquired from commercial producers and bait shops located within or outside the State of Alabama, provided the origin of these fish was not from a wild caught source.

For purposes of this regulation, refer to 220-2-.42(1) for a description of the Alabama Division of Wildlife and Freshwater Fisheries jurisdictional line.

220-2-.163 Restrictions on Certain Species of Asian Carp

No person, firm, corporation, partnership, or association shall possess, sell, offer for sale, release, or cause to be distributed within the State of Alabama any live fish of the genus *Hypophthalmichthys spp*. (silver carp, bighead carp, largescale silver carp) except for holders of valid commercial fishing licenses engaged in harvesting individuals of these species from the public waters of Alabama for sale to licensed fish dealers and/or processors and aquaculture producers holding a valid written permit issued by the Commissioner of Conservation and Natural Resources.

220-2-.36 State-Owned Public Fishing Lakes

 Definition of State-Owned Public Fishing Lakes-The words "state-owned public fishing lakes" shall include and embrace all land and water under the direct supervision of the Fisheries Section of the Game and Fish Division. The lakes are as follows:

- Barbour County Public Lake
- Bibb County Public Lake
- Chambers County Public Lake
- Clay County Public Lake
- Coffee County Public Lake
- Crenshaw County Public Lake
- Dallas County Public Lake
- Dale County Public Lake
- DeKalb County Public Lake
- Fayette County Public Lake
- Geneva County Public Lake
- Leon Brooks Hines Public Lake (Escambia County)
- Lamar County Public Lake
- Lee County Public Lake
- Madison County Public Lake
- Marion County Public Lake
- Monroe County Public Lake
- Pike County Public Lake
- Walker County Public Lake
- Washington County Public Lake (J. Emmett Wood)
- (2) Permit Required to Fish in State-Owned Public Fishing Lakes Any person 12 years old or older who fishes, takes, catches, or attempts to fish, take, or catch fish in or from any state-owned or state-operated public fishing lake must have a valid permit in possession.
- (3) It shall be a violation of this regulation for any person to leave a child under 12 years of age unaccompanied by an adult at any state-owned public fishing lake, and it shall also be a violation of this regulation for any child under 12 years of age to be at any state owned public fishing lake unaccompanied by an adult.
- (4) Daily Creel, Possession Limits and Size Limits for Game Fish in State-Owned Public Lakes The daily creel, possession and size limits for game fish and catfish in state-owned public fishing lakes shall be as posted at each lake. Creel, possession and size limits for fish not posted shall be the same as provided for all public waters of this State.
- (5) Time to Fish Fishing in state-owned fishing lakes shall be limited to daylight hours or as specified by an agent of the Commissioner, Department of Conservation and Natural Resources.
- (6) Fishing in State-Owned Public Fishing Lakes Regulated
 - (a) No method other than hook and line with natural or artificial bait may be used to take or attempt to take fish from state-owned public fishing lakes except by special written permission of the Commissioner of Conservation and Natural Resources. Nothing in the regulation permits the taking of fish by "snagging," "snatching," trot lines, set hooks or jug fishing in the above mentioned areas.
 - (b) A person fishing shall upon demand exhibit his catch, fishing permit and fishing license to any Conservation Officer, concessionaire, or other agent or employee of the Department of Conservation and Natural Resources for inspection.
 - (c) All fish taken from the lake must be counted and weighed by the concessionaire unless the concessionaire is absent.

- (d) No species of fish shall be stocked in the state-owned public fishing lakes unless introduced by the Department of Conservation and Natural Resources.
- (7) Unlawful to Sell Fish Taken from State-Owned Public Fishing Lakes. It shall be unlawful for any person to sell, offer to sell, or use for any commercial purpose any fish, regardless of species or kind, taken from any of the state-owned public fishing lakes unless expressly permitted in writing by the Commissioner of the Department of Conservation and Natural Resources.
- (8) Use of Minnows for Bait in State-Owned Public Fishing Lakes Regulated Live minnows used for bait in any state public fishing lake shall be limited to the following species: Goldfish minnows, commonly called "Indiana" minnows; golden shiners, commonly called "Shiners," and fathead minnows, commonly called "Toughies." No person shall release in any state-owned public fishing lake any minnow whatsoever, either dead or alive, by emptying from a minnow bucket or any other method. All minnow buckets or other receptacles for holding minnows used at state-owned public fishing lakes shall at all times be open to inspection by Conservation Officers, concessionaires, or other agents or employees of the Department of Conservation and Natural Resources.
- (9) It shall be unlawful to operate any size gasoline powered outboard motor on the state-owned public fishing lakes except where expressly permitted as posted. Where gasoline powered outboard motors are allowed, they shall be operated only at slow trolling speed creating no wake. It shall be unlawful to operate such motors at any speed greater than trolling speed.
- (10) No Camping There shall be no camping on state-owned public fishing lake land unless by special permission of the Commissioner of Conservation and Natural Resources.
- (11) No Swimming or Wading There shall be no swimming or wading in the State-owned public fishing lakes.
- (12) Personal Injuries or Accidents The Department of Conservation and Natural Resources shall not be responsible for any accident or injury to any person while on public fishing lake property or when utilizing the public lake facilities. Any person coming within the boundaries of the state-owned public lakes shall, by such entrance or use, waive any claim against the State or its agents for any accident or injury occurring while on or within public lake property.
- (13) It shall be unlawful to use sailboats in public fishing lakes operated by the Game and Fish Division of the Department of Conservation and Natural Resources. It shall be unlawful to use any other type of boat on said lakes for any purpose other than fishing.
- (14) It shall be a violation of this regulation to launch any boat on said lakes without first obtaining a launching permit and such fishing permits as may be required at each lake.
- (15) State Laws Applicable All state laws now in force and laws, which may hereinafter be enacted by the Legislature, shall be maintained in the public lake areas.
- (16) Conduct at State-Owned Public Fishing Lakes Any person, who conducts himself or herself in an unruly or disorderly manner in any public lake area, and any person, who so conducts himself or herself in a manner which will tend to annoy or disturb any visitor or employee, shall be in violation of this

- regulation. Any person in violation of this regulation shall not be entitled to a refund of any fee or rental.
- (17) Soliciting or Advertising in State Lake Areas No person shall solicit, sell or advertise in any public area without the written authorization of the Commissioner of Conservation and Natural Resources.
- (18) Removal of Shrubs or Wild Flowers In order to protect all native, wild or domesticated trees, shrubs, plants, and flowers from destruction and to conserve the same, it is hereby made unlawful for any person to cut, destroy, damage or remove any such tree, bush, shrub, plant or flower growing in any public lake area. Any person, who willfully destroys, cuts, or breaks or removes any such tree, shrub, bush, plant or flower growing in any public lake area, shall be in violation of this regulation unless given special permission to do so from the Commissioner of Conservation and Natural Resources.
- (19) Defacing or Destroying State Property Any person who litters, defaces or destroys any real or personal property in any of the public lake areas of Alabama and any property belonging to the State of Alabama in any of the public lake areas, shall be in violation of this regulation.
- (20) State-Owned Public Fishing Lake Land Designated as Wildlife Sanctuaries It shall be unlawful for any person to hunt, trap, pursue, catch or kill, or attempt to hunt, trap, pursue, catch or kill any wild bird or wild animal or possess any firearm or bow and arrow in any of the places herein mentioned without special permission of the Commissioner of Conservation and Natural Resources.
- (21) Speed Limits for Vehicles The maximum speed limit for any power driven vehicles shall be 25 miles per hour unless otherwise specified by signs. All motorists shall come to a complete stop before crossing any intersection in any public lake area. This maximum speed limit shall be reduced as is reasonable when driving through any congested area; and when any person is driving through any congested area in the public lake area, he shall exercise every caution possible.
- (22) Only licensed vehicles shall be allowed on public lake roads; no off road traffic shall be permitted.
- (23) It shall me unlawful for any person or persons to consume alcoholic beverages at any public fishing lake during the hours of operation.
- (24) It shall be unlawful for any unauthorized person to catch, take or attempt to take or catch fish, by any means whatsoever, in the ponds and lakes located on the fish hatcheries operated by the Game and Fish Division of the Alabama Department of Conservation and Natural Resources; provided however, this provision shall not apply to that lake known as Perry Lake.
 - (a) It shall be a violation of this regulation for any person to harass any such hatchery fish or to stock or release any fish into any such hatchery pond or lake.
 - (b) It shall be unlawful for any person
 - 1. to swim or wade in any pond or lake located on said hatcheries,
 - 2. to camp on said hatcheries without the special permission of the Commissioner of Conservation and Natural Resources.
 - 3. to solicit, sell or advertise in any public area of said hatcheries without the written authorization of the Commissioner of Conservation and Natural Resources,
 - 4. to cut, destroy, damage or remove any tree, shrub, bush, plant or flower growing on any such hatchery,

- 5. to litter, deface or destroy any real or personal property belonging to or operated by the State of Alabama on said hatcheries, or
- 6. to operate any motor vehicle on said hatcheries except as same is permitted by, and in accordance with, signs posted thereon.
- (c) All state-owned and/or operated fish hatcheries are designated as Wildlife Sanctuaries, and it shall be unlawful for any person to hunt, trap, pursue, catch or kill or attempt to hunt, trap, pursue, catch or kill any wild bird or wild animal on any such hatchery without the special permission of the Commissioner of Conservation and Natural Resources.

220-2-.37 Restricted Use of Public Access Areas

- (1) Definition: Unless the context clearly indicates otherwise, in this regulation, the term "public access area" shall include any state-owned, leased, and/or operated boat launching and/or landing access area, parking lot, ramp, pier, and any real or personal property within the boundaries of said areas.
- (2) Picnicking, except at tables provided, and camping are prohibited at all public access areas. Swimming or any other activities, to the extent that swimming or any other activity may interfere with the intended use of any public access area by the public, are forbidden; provided, however, that in any event it shall be unlawful to swim or wade within fifty (50) yards of any ramp or pier at any public access area.
- (3) The mooring of boats, houseboats and other watercraft is forbidden at all public access areas. In addition, the dry-docking, storage, or abandonment of any type of vessel, vehicle, or other personal property item, is prohibited at all public access areas.
- (4) Public access areas are for the use of the pleasure boating, hunting and fishing public in general only. No commercial, industrial or construction equipment such as barges, dredges, etc., are to be loaded or unloaded without the specific written authorization of the Commissioner of Conservation and Natural Resources.
- (5) Persons using public access areas shall park their vehicles and/or trailers in designated parking areas or, when areas are not designated, in such a way so as not to block any part of the ramp or pier or approach to the ramp or pier or interfere with the use of the public access area by other persons.
- (6) It shall be unlawful to discharge firearms on all public access areas.
- (7) Defacing or Destroying State Property -- Any person who defaces or destroys any real or personal property on any of the public access areas or any property belonging to the State of Alabama in any of the public access areas, shall be in violation of this regulation.
- (8) Only licensed vehicles shall be allowed on public access areas, except that mobility-impaired persons may utilize other power-driven mobility devices (subject to the applicable assessment factors) pursuant to and in accordance with the Americans with Disabilities Act of 1990 and 28 CFR 35.137. Off road traffic is prohibited. Nothing in this regulation shall prevent the use of properly licensed motorcycles on public access area roads or parking lots.
- (9) Soliciting or Advertising on Public Access Areas -- No person shall solicit, sell, advertise, or install any sign on any public access area

- without the written authorization of the Commissioner of Conservation and Natural Resources.
- (10) It shall be unlawful for any unauthorized person(s) to build, tend, or maintain any fire at any public access area.
- (11) Except as otherwise permitted by written permission of the Commissioner of the Department of Conservation and Natural Resources, it is hereby made unlawful for any person to cut, destroy, damage or remove any tree, bush, shrub, plant or flower growing at any public access area.
- (12) Personal Injuries or Accidents -- The Department of Conservation and Natural Resources shall not be responsible for any accident or injury to any person while at or in public facilities. Any person coming within the boundaries of the public access areas shall, by such entrance or use, waive any claim against the State of Alabama, its employees, or its agents for any accident or injury to person or property occurring while on or within the said public access area.
- (13) It shall be unlawful for any person or persons to consume alcoholic beverages at any public access area.

220-2-.104 <u>Legal Species of Freshwater Mussels To Be Taken For</u> Commercial Purposes

The following species shall be the only species of freshwater mussels permitted to be legally taken for commercial purposes in the State of Alabama:

- Washboard (Megalonaias nervosa)
- Threeridge (Amblema plicata)
- Pistol Grip (Tritogonia verrucosa)
- Elephant Ear (Elliptio crassidens)
- Mapleleaf (Quadrula quadrula)
- Ebony Shell (Fusconaia ebenus)
- Pink Heel Splitter (Potamilus alatus)
- Three Horn (Obliquaria reflexa)
- Southern Mapleleaf (Quadrula apiculata)
- Bankclimber (Plectomerus dombeyanus)
- Bleufer (Potamilus purpuratus)

It shall be unlawful to take any other species of freshwater mussel for commercial purposes in the State of Alabama.

220-2-.103 Waters Open to the Taking of Freshwater Mussels for Commercial Purposes

Unless specifically prohibited otherwise, the following waters shall be open to the otherwise legal taking of freshwater mussels for commercial purposes:

- (1) Coosa River from Jordan Dam upstream to the Alabama-Georgia State line.
- (2) Alabama River from the mouth to the confluence of Coosa and Tallapoosa Rivers with the exception of the Cahaba River.
- (3) Tombigbee River from mouth to U. S. Interstate 59.
- (4) Black Warrior River from mouth to U. S. Interstate 59.
- (5) Tennessee River and its impoundments with the exception of restricted areas.

It shall be unlawful to take freshwater mussels for commercial purposes from any other waters of the State of Alabama.

220-2-.106 Mussel Fishing Seasons

The season for legal mussel fishing is open year-round except during the prescribed waterfowl hunting season, Swan Creek, Crow Creek, Mud Creek, and Raccoon Creek Wildlife Management Areas shall be closed. The area of the Wheeler Wildlife Refuge between Interstate 65 and U.S. Highway 31 and the area of Limestone Bay shall be closed to mussel harvest during the period of October 15 through February 15 of each year. Mussel fishing in the fresh waters of this State shall be restricted to five (5) days each week (Monday through Friday) and shall be closed on all federal holidays.

220-2-.48 Legal Methods and Equipment for Taking of Freshwater Mussels

The following is hereby designated as legal fishing equipment and methods for taking of freshwater mussels or other freshwater bivalved mollusca in the freshwaters of this State. Any other equipment or methods used in the taking of freshwater mussels or other mollusca is in violation of this regulation.

- (1) By use of brails with hooks and constructed of wire 14 gauge or larger and with prongs not longer than 2 inches from the tip of point to point where prongs are wrapped or joined.
- (2) By hand and/or with the use of diving equipment.
- (3) By the use of a shell bar with a limit of six (6) feet in length.
- (4) Licensed fishermen may use a rake or dip net no wider than 24 inches to collect Asiatic clam <u>Corbicula</u> for fish bait. Harvest of any other species of freshwater bivalved mollusca with such equipment or sale of Corbicula harvested with such equipment will be a violation of this regulation.

220-2-.49 Size Restrictions on Freshwater Mussels or Their Shells

It is hereby made illegal for any person or persons to take, catch, kill, buy, possess or transport for commercial purposes freshwater mussels or any type of freshwater bivalved mollusca listed below or the shells of such mussels or bivalved mollusca, less than the following sizes in diameter:

Washboard (Megalonaias nervosa)	4 inches
Threeridge (Amblema plicata)	2 5/8 inches
Pistol Grip (Tritogonia verrucosa)	2 5/8 inches
Elephant Ear (Elliptio crassidens)	2 5/8 inches
Mapleleaf (Quadrula quadrula)	2 5/8 inches
Ebony Shell (Fusconaia ebenus)	2 3/8 inches
Pink Heel Splitter (Potamilus alatus)	4 inches
Three Horn (Obliquaria reflexa)	1 3/4 inches
Southern Mapleleaf (Quadrula apiculata)	2 5/8 inches
Bankclimber (Plectomerus dombeyanus)	3 inches
Bleufer (Potamilus purpuratus)	3 inches;

with the exception of Asiatic clam Corbicula harvested from below the full pool elevation of impounded waters. All mussels or their shells less than the legal diameter must be immediately released and placed back in the waters from whence they came with the least possible injury. Mussels or their shells shall be measured from their dorsal to ventral surfaces by passing or attempting to pass the mussel or mussel shell by the weight of the mussel or mussel shell through a ring of the appropriate inside diameter. There shall be no allowance for undersize mussels or their shells.

220-2-.50 <u>Harvest of Freshwater Mussels Restricted to Daylight Hours</u> Only

It shall be unlawful to take, catch, kill, or to attempt to take, catch or kill mussels from freshwater between the hours of sunset and sunrise (nighttime).

220-2-.51 Harvest of Freshwater Mussels for Commercial Purposes in all Open Areas Restricted to Five Days a Week

Mussel fishing for commercial purposes in the freshwaters of this State in all open areas shall be restricted to five days each week (Monday through Friday), unless specifically provided otherwise by law or regulation.

220-2-.52 Restricted Areas for the Taking of Freshwater Mussels

It shall be unlawful to take, catch, kill, or attempt to take, catch, or kill mussels in the following areas:

- (1) Wheeler Lake, an impoundment on the Tennessee River, from Guntersville Dam downstream to the mouth of Shoal Creek (approximately 347 miles above the mouth of the Tennessee River).
- (2) Wheeler Lake, an impoundment on the Tennessee River, from the upstream end or head of Hobbs Island downstream to Whitesburg Bridge.
- (3) Pickwick Lake, an impoundment on the Tennessee River, from Wilson Dam downstream to the upper end or head of Seven Mile Island.
- (4) Wilson Lake, an impoundment on the Tennessee River, from Wheeler Dam downstream to the mouth of Town Creek on the South Bank and the mouth of Bluewater Creek on the north bank.
- (5) The Cahaba River.
- (6) The Alabama River from the mouth of Mulberry Creek (RM 220.0) downstream to the Edmund Pettus Bridge (RM 205.3).

220-2-.53 Mussel Buyers Required to Report

Standardized receipts must be completed by all resident and nonresident mussel buyers for all mussels purchased in the state of Alabama, including mussels originating from waters outside of the state of Alabama.

The receipts shall be completed at the time of transaction and include the signature of the buyer. A copy of the receipt shall be issued to the mussel catcher at the time of transaction. Each receipt must be complete and legible, and include the following and any other information specified by the Commissioner: (1) buyer's license number; (2) mussel catcher's license number; (3) mussel catcher's name; (4) date of transaction; (5) body of water from which the mussels originated (in the form of numerical codes provided by the Department); (6) species taken (in the form of alphabetical codes provided by the Department); (7) pounds of each species purchased; (8) total pounds of mussels purchased; and (9) amount paid for the mussels. The same standardized receipts shall be used whether the shells originated from the waters of Alabama or another state.

All mussels imported into the state of Alabama by a person, firm or corporation shall be accompanied by a bill of lading which provides the following information: (1) name of person, firm or corporation importing the mussels; (2) name(s) of person, firm or corporation that sold the mussels being imported; (3) date of shipment of mussels being imported; (4) weight of mussels by species; (5) origin of shipment; and (6) destination of shipment. A copy of the bill of lading shall remain with the importing person, firm or

corporation and made available to authorized Department employees at any reasonable time.

Each person who purchases mussels shall at the time of any purchase have proof on his person of possession of a current mussel buyer's license. Any mussel catcher who exports, or causes to be exported, mussels from the State of Alabama without first going through a buyer shall make payment of 5 cents per pound of mussel shell, with or without meat, to the Division of Wildlife and Freshwater Fisheries before such mussels are exported. Any such shipment shall be accompanied by a bill of lading as prescribed previously in this regulation for mussels imported and a receipt for said payment. A copy of the bill of lading and receipt for payment of tax shall be retained by the mussel catcher for a period of two years and subject to inspection by agents of the Division of Wildlife and Freshwater Fisheries at any reasonable time.

220-2-.131 Establishment of Youth Turkey Hunting Area

- (1) The following area is hereby designated and established as "Youth Turkey Hunting Area":
 - (a) "USA Foundation Hunting Area" as indicated on the attached map.
- (2) It shall be unlawful on any area designated by the Department of Conservation and Natural Resources as a "Youth Turkey Hunting Area":
 - (a) To hunt, trap, use dogs, possess firearms, traps or bow and arrow, without a valid permit. A permit is valid only during scheduled area spring turkey season during legal hunting hours and only with the required hunting license(s) and stamps and only with weapons and ammunition permitted for hunting turkey. See (4) for limited exception for certain lawfully authorized handguns possessed for personal protection.
 - (b) To have in possession any firearms, ammunition or bow and arrow except as allowed by law for the species hunted. See (4) for limited exception for certain lawfully authorized handguns possessed for personal protection.
 - (c) For any person to hunt without having in possession all required hunting licenses.
 - (d) For any person to carry firearms in or on vehicle with ammunition in the magazine, breech or clip attached to firearms, or black powder weapons with primer, cap or flash powder in place.
 - (e) To camp in the area.
 - (f) To kill or willfully molest any species of wildlife except those designated for hunting. However, this regulation shall not apply to bobcat, coyote, or fox, which may be killed during all scheduled area hunts that occur during the dates of the spring turkey season.
 - (g) To discharge fireworks at any time.
 - (h) To discharge firearms for target practice.
 - (i) To use fire to smoke out game.
 - (j) To transport turkey killed from the area before recording pertinent data at the designated check station.
 - (k) For any person except those authorized to operate any motor driven vehicle behind, under or around any locked gate, barricaded road or sign which prohibits vehicular traffic.

- (I) For any person except authorized personnel to block or otherwise stop traffic on any road or at any gate by parking a vehicle in such a way that passage around the vehicle is impossible.
- (m) To damage or remove any trees, crops, or other plants, dirt, gravel or sod without legal authorization.
- (n) To hunt from an elevated platform.
- (o) To hunt without first making a reservation for the particular hunt.
- (p) To hunt more often than two days every week. Failure to cancel a reservation at least 48 hours prior to the hunt dates will be considered the same as if the individual hunted in determining when that person could reserve other dates.
- (3) Individuals must follow the listed rules to participate in the scheduled youth turkey hunts.
 - (a) Each youth participant must be accompanied by an adult supervisor. The adult supervisor is to remain within arms length of the youth at all times.
 - (b) Youth is defined as those individuals who have not reached their sixteenth birthday.
 - (c) Adult is defined as those individuals twenty-five years old or older who are in possession of all state hunting licenses required to hunt turkey on a wildlife management area.
 - (d) Only one firearm will be allowed per youth. Only the youth hunter will be permitted to utilize the firearm for hunting. The adult is to review with the youth the rules of firearm safety and to ensure they are followed.
 - (e) The adult-youth pair is to check in and out at the check station as a single unit.
 - (f) Hunting hours will be daylight until 1:00 P.M. on Saturdays and other dates established by the District Wildlife supervisor of the spring turkey season.
 - (g) All other rules, laws, and regulations are in effect.
- (4) Nothing in this regulation prohibits the possession of handguns by lawfully authorized persons for personal protection, provided the handguns are not used to hunt or take or to attempt to take wildlife in violation of law.

220-2-.134 Special State Park Hunting Regulation

- (1) The following rules and regulations shall apply at any state park area authorized by the Commissioner of Conservation and Natural Resources for hunting:
 - (a) BOW AND ARROW (including crossbows) will be legal on all specially scheduled hunts. Broadhead points only must be utilized. Bow and Arrow equipment must meet the specifications of Rule 220-2-.03. All arrows used must contain the name of the hunter thereon. Bow and Arrow will also be permitted in the park for use during authorized official proficiency testing prior to the hunt;
 - (b) It shall be unlawful:
 - (1) to hunt without a valid permit. Hunters must comply with all terms and conditions of the permit. A permit is valid only during scheduled Special State Park Hunting Seasons for the particular state park area, only during legal hunting hours, only with the

- required hunting license(s) and stamps, and only with weapons and ammunition permitted for hunting the wildlife listed on permit;
- (2) to use dogs for stalk hunting of deer;
- (3) to hunt deer without first presenting his or her required hunting licenses at the checking station;
- (4) to possess any firearms;
- (5) to hunt within one hundred (100) yards of any campground, house, building or enclosed structure, excluding structures on the Oak Mountain State Park golf course;
- (6) to camp on any area except in designated sites. Campfires must be extinguished before departing. No warming fires shall be permitted away from camping area;
- (7) to kill or willfully molest any species of wildlife except those designated for hunting;
- (8) to use fire to smoke out game;
- (9) to transport deer killed during any hunts before being checked at the designated checking station for scientific data;
- (10) for any person except authorized personnel to operate any motor driven vehicle behind, under or around any locked gate, barricaded road or sign which prohibits vehicular traffic;
- (11) for any unauthorized person at any time to operate a motor scooter, motorcycle, trail bike, or any motor driven vehicle except on regularly used roads open for public use by four wheel vehicle traffic and except as otherwise authorized;
- (12) for any person to hunt without wearing an outer garment above the waist containing a minimum of 144 square inches of hunter orange color or either a full size hunter orange hat or cap. Hunters are not required to wear hunter orange when hunting from a stand elevated twelve (12) feet or more above the ground. The hunter orange must be of solid color, except for a small logo and/or printing on the front of the cap, and visible from any angle;
- (13) for any person except authorized personnel to block or otherwise stop traffic on any road by parking a vehicle in such a way that passage around the vehicle is impossible;
- (14) for any person to deposit, distribute or scatter grain, salt, litter, or any other materials on any area maintained by the Department of Conservation and Natural Resources prior to receiving approval from said Department;
- (15) to damage or remove any trees, crops, or other plants, dirt, gravel or sod without legal authorization;
- (16) to erect or use a permanent tree stand or scaffold;
- (17) to cast a light of any kind, either hand held, affixed to a vehicle, or otherwise, between the hours of sunset and sunrise. This paragraph does not apply to the headlights of vehicles traveling in a normal manner on an open established road;
- (18) to hunt from an elevated stand or platform without attaching themselves to the tree or platform with a safety harness capable of supporting their weight; or
- (19) to violate any posted restrictions on entry, hunting, fishing, or other conduct.

220-2-.140 Special State Park Hunting Seasons

There are hereby established Special State Park Hunting Seasons for the following parks:

- (1) Oak Mountain State Park Whitetail Deer Hunt by bow and arrow (including crossbows) only. In a designated area of the park November 2, 2020 January 15, 2021, Monday Friday only, and January 18, 2021 February 4, 2021, every day. Permitted and licensed Alabama resident and non-resident hunters 16 years of age or older only, subject to and in accordance with established registration and eligibility requirements. Stalk hunting only, no dogs. State harvest limits will apply. Hunters will be allowed to take up to three deer per day, only one of which may be an antlered buck. An Adult Mentored Hunt administered by the Department of Conservation and Natural Resources will take place February 5, 2021 February 7, 2021.
- (2) Falconry: The following State Parks will allow falconry in accordance with state laws and regulatuions during squirrel and rabbit hunting seasons as set forth in Rules 220-2-.01 and 220-2-.02: DeSoto State Park, Joe Wheeler State Park, Lake Guntersville State Park, Lakepoint Resort State Park, Chewacla State Park, Bucks Pocket State Park, Lake Lurleen State Park, Monte Sano State Park, Oak Mountain State Park, Paul M. Grist State Park, Wind Creek State Park, Frank Jackson State Park, Cheaha State Park, Cathedral Caverns State Park, Rickwood State Park, Meahar State Park, and Blue Springs State Park.

220-2-.21 Possession of Firearms or Bow and Arrow in Any Sanctuary Prohibited

No person shall take, carry, or possess any firearms or bow of any description whatsoever (except handguns possessed by lawfully authorized persons for personal protection) in any state sanctuaries established as a sanctuary by Rule 220-2-.22; provided, however, that this rule shall not apply to the possession of firearms by State Conservation Officers, state or county enforcement officers, or federal agents, when they are on active duty in the performance of their duties in the enforcement of the laws of this State.

220-2-.22 Wildlife Management Areas and Sanctuaries Established

- (1) The areas and refuges described in paragraph (2) hereof are hereby established as "wildlife management areas." The boundary lines of these areas and refuges shall be as they are described on the revised maps attached hereto and made a part hereof as though set out herein in full.
- (2) The names and counties of these areas and refuges are as follows: Charles D. Kelley Autauga Wildlife Management Area (Autauga); Barbour Wildlife Management Area (Barbour, Bullock); Black Warrior Wildlife Management Area (Winston, Lawrence); Blue Spring Wildlife Management Area (Covington); Boggy Hollow Wildlife Management Area (Covington); William R. Ireland, Sr. Cahaba River Wildlife Management Area (Bibb, Shelby); Choccolocco Wildlife Management Area (Cleburne, Calhoun); Coosa Wildlife Management Area (Coosa); Crow Creek Management Area (Jackson); David K. Nelson Wildlife Management Area (Sumter, Greene, Hale, Marengo); Freedom Hills Wildlife Management Area (Colbert); Geneva State Forest Wildlife Management Area (Geneva, Covington); Grand Bay Savanna Community Hunting Area (Mobile); Hollins Wildlife Management Area (Talladega, Clay); James D. Martin -

Skyline Wildlife Management Area (Jackson); Lauderdale Wildlife Management Area (Lauderdale); Little River Wildlife Management Area (DeKalb, Cherokee); Lowndes Wildlife Management Area (Lowndes); Mallard-Fox Creek Wildlife Management Area (Morgan, Lawrence); Mud Creek Management Area (Jackson); Mulberry Fork Wildlife Management Area (Walker, Tuscaloosa); Oakmulgee Wildlife Management Area (Bibb, Perry, Hale, Tuscaloosa); Perdido River Wildlife Management Area (Baldwin); Raccoon Creek Management Area (Jackson); Riverton Community Hunting Area (Colbert); Sam R. Murphy Wildlife Management Area (Lamar, Marion); Seven Mile Island Wildlife Management Area (Lauderdale); Swan Creek Wildlife Management Area (Limestone); Upper Delta Wildlife Management Area (Baldwin, Mobile); W. L. Holland and Mobile-Tensaw Delta Wildlife Management Areas (Baldwin, Mobile); Forever Wild Gothard-AWF Yates Lake Wildlife Management Area (Elmore); North Sauty Refuge (Jackson); Coon Gulf Tract (Jackson); Crow Creek Refuge (Jackson); Crow Creek Special Opportunity Area (Jackson); Martin Community Hunting Area (Tallapoosa); Cedar Creek Special Opportunity Area (Dallas); Uchee Creek Special Opportunity Area (Russell); Fred T. Stimpson Special Opportunity Area (Clarke); Portland Landing Special Opportunity Area (Dallas); and Upper State Special Opportunity Area (Clarke).

- (3) In addition, the following Federal refuges exist in the State of Alabama: Cahaba River National Wildlife Refuge (Bibb); Choctaw National Wildlife Refuge (Choctaw); Eufaula National Wildlife Refuge (Barbour); Mountain Longleaf National Wildlife Refuge (Calhoun); Wheeler National Wildlife Refuge (Morgan, Limestone, Madison); Bon Secour National Wildlife Refuge (Baldwin, Mobile); Grand Bay National Wildlife Refuge (Mobile); Key Cave National Wildlife Refuge (Lauderdale); and Sauta Cave National Wildlife Refuge (Jackson). The boundary lines and areas for these refuges are established by Federal authorities.
- (4) Rule 220-2-.22, as previously promulgated, is hereby expressly repealed. For WMA maps, please visit: www.outdooralabama.com/wildlife-management-areas

220-2-.55 Wildlife Management Areas, Community Hunting Areas, Public Hunting Areas, and Refuges of Alabama

- (1) It shall be unlawful on ALL WILDLIFE MANAGEMENT AREAS, COMMUNITY HUNTING AREAS, SPECIAL OPPORTUNITY AREAS, PUBLIC HUNTING AREAS, AND REFUGE AREAS, all of which are established as "wildlife management areas" by Rule 220-2-.22 and all of which are hereinafter sometimes collectively referred to herein as "AREAS" or "AREA":
 - (a) To hunt, trap, use dogs, possess firearms, traps, or bow and arrow, except on open designated target ranges and except bow fishing equipment without a valid Wildlife Management Area (WMA) permit or by using the Outdoor Alabama WMA Check-In application. A WMA permit or Outdoor Alabama WMA Check-In application is valid only during scheduled AREA seasons during legal hunting hours and only with the required hunting license(s) and stamps and only with weapons and ammunition permitted for hunting the wildlife listed on permit. See (hh) for limited exception for certain lawfully authorized handguns possessed for personal protection.

- (b) To use dogs for stalk hunting of deer or for turkey hunting. (Leashed dogs may be used for the expressed purpose of retrieving wounded deer, limited to two dogs for each tracking event.)
- (c) To use dogs for hunting of feral swine or small game where dogs are expressly prohibited (except for the scheduled special feral swine dog hunt on W.L. Holland and Mobile-Tensaw Delta WMAs).
- (d) To use dogs for hunting, training, or any other purpose outside any WMA established season.
- (e) To conduct organized man drives during stalk hunts outside the hours of 10:00 AM – 2:00 PM.
- (f) For any person under 16 years of age to hunt on any AREA unless accompanied by an adult who is either 21 years old or older or the parent, and who is in possession of all state hunting licenses required to hunt on a WMA.
- (g) To have in possession any fully automatic rifle or any firearms, ammunition, or bow and aroow except described as below:
 - 1. DEER: Stalk Hunts Cenerfire rifles using mushrooming and/or expanding type ammunition, pre-charged pneumatic arrow shooting rifles using an arrow equipped with a broadhead which has a minimum cutting diameter of 7/8" and 2 sharpened edges, pre-charged pneumatic air powered guns .30 caliber or larger, shotguns using slugs or single round balls, muzzle-loading firearms .40 caliber or larger, centerfire handguns with a minimum of 4 inch barrel length using mushrooming and/or expanding type ammunition. All applicable laws regarding processing and carrying handguns must be followed.
 - 2. DEER: Stalk Hunting Primitive Weapons Hunts using only muzzle-loading rifles, muzzle-loading handguns, muzzle-loading shotguns, pre-charged pneumatic arrow shooting rifles using an arrow equipped with a broadhead which has a minimum cutting diameter of 7/8" and 2 sharpened edges, pre-charged pneumatic air-powered guns .30 caliber or larger, or bow and arrow (including crossbow). Rifles and handguns to be .40 caliber or larger, shotguns to use single round balls only. Firearms must be incapable of holding more than one charge for each barrel.
 - 3. DEER: Dog Hunts Shotguns using buckshot only.
 - 4. FERAL SWINE SPECIAL SEASONS: the same provisions as set out in (1)(g) 1. and (1)(g)2, above, except at Seven Mile Island where Primitive Weapons Stalk Deer Hunt provisions only apply, as set out in (1)(g)2. above, with the addition of shotguns with slugs.
 - 5. TURKEY: Shotguns, using No. 2 shot or smaller and bow and arrow (inclusing crossbows).
 - 6. DOVE, WOODOCK, SNIPE, AND RAIL: Shotguns using No. 2 shot or smaller.
 - 7. WATERFOWL & SANDHILL CRANE: Shotguns using steel shot, T size or smaller. Waterfowl may also be hunted with other U.S. Fish and Wildlife Services approved shot and sizes.
 - 8. QUAIL: Shotguns using No. 4 shot or smaller.
 - SQUIRREL, CROW, AND RABBIT: Shotguns using No. 4 shot or smaller, rimfire firearms, muzzle-loading rifles and muzzleloading handguns .40 caliber or smaller, or rifles operated by air.

- 10. RACCOON AND OPOSSUM Daylight hours: Shotguns using No. 4 shot or smaller or rimfire firearms only. Nighttime hours: Shotguns using No. 6 shot or smaller or .22 caliber rimfire firearms.
- 11. BOBCAT, COYOTE, AND FOX: May be killed during any scheduled AREA hunt within the time period of deer and turkey seasons in that county, when possessing a valid WMA permit and using weapons and ammunition that are legal for such designated hunts during daylight hours only. Only one (1) fox a day may be harvested.
- 12. BOW AND ARROW (including Crossbows) will be legal on all AREA scheduled hunts. Crossbows will be legal during any open bow and arrow season dates for any species (including turkey). All archery equipment used during the bow fishing season of March 1

 August 31 must conform to the provisions of Rule 220-2-.46, relating to bow fishing.
- 13. FALCONRY will be legal on all AREA scheduled hunts for legally permitted falconers. Falconers may take migratory game birds (not more than 3 a day) and resident game birds and animals on dates those seasons are open on each AREA.
- 14. TRAPPING: Standard .22 caliber or smaller rimfire firearms only (no magnums), during daylight hours only – except where expressly forbidden.
- (h) To trap furbearers except as permitted under 220-2-.30.
- (i) For any person to hunt deer with gun without first obtaining the required permit for the specific Wildlife Management Area (WMA), Community Hunting Area (CHA), Physically Disabled Hunting Area (PDHA), or Special Opportunity Areas (SOA).
- (j) For any person 16 years of age or older to hunt on Boggy Hollow, Coosa, Hollins, Choccolocco, Jackson County, James D. Martin Skyline, Little River, Martin Community Hunting Area, Swan Creek, or Mallard-Fox Creek AREAS without possessing a WMA daily permit (obtained from a check station or kiosk self-service boxes located on WMA) or by using the Outdoor Alabama WMA Check-In application. (See map permit for check station and kiosk locations. Possession of the WMA Map Permit is not required if using the Outdoor Alabama WMA Check-In application.) For those not using the Outdoor Alabama WMA Check-In application, the tear-off stub with number matching daily permit must be deposited in return slot of self-service box. The remaining permit portion is to be retained in possession of the hunter while hunting and filled out completely and deposited into self-service box at a check station or kiosk for each day hunted.
- (k) For any person to possess or to carry in or on a vehicle, any of the following: any firearms [including pistols/handguns, except as described in (hh)] with ammunition in the magazine, breech or clip attached to firearms, or black powder weapons with primer, cap or flash powder in place, or cocked crossbows. See (hh) for limited exception for certain lawfully authorized handguns possessed for personal protection.
- (l) For hunters on dog deer hunts to leave stand assigned to them until instructed. The Geneva WMA dog hunt will be limited to 100

- standers, registered and permitted through a permit system selected by an online random selection process. Further, it shall be unlawful for any hunter to release a dog not approved by DCNR personnel on the Geneva WMA during the hunt referenced in the preceding sentence.
- (m) To camp on any AREA except in designated sites. Campers using generators must camp in site designated for generator use. On AREAS located on U. S. Forest Service lands, hunters must camp in designated camping areas, unless excepted by U.S. Forest Service rules specific to a unit – see local Forest Service rules. Individuals or groups may camp on AREAS for a period not to exceed nine (9) days in any thirty (30) day period. Campfires must be extinguished before departing. No warming fires shall be permitted away from camping area. All campers (portable shelters on wheels) must be removed from Barbour or Freedom Hills AREAS by sundown on the first Sunday following the last day of turkey season; otherwise, the camper may be towed from the AREA at the owner's expense; or, may be relocated to another portion of the AREA without AREA personnel being responsible for any damages and the owner assessed a \$10.00 per day storage fee without the State or AREA personnel responsible for any damage, loss, etc. No campers are permitted on Barbour or Freedom Hills AREAS, until Sept. 1, unless approved by special PERMIT issued by the AREA biologist. All campers left unattended overnight must display the owner's contact information to include name, address, and phone numbers.
- (n) To kill or willfully molest any species of wildlife except designated game species while legally hunting.
- (o) To discharge fireworks at any time.
- (p) To discharge firearms for target practice except on designated target ranges in accordance with listed rules during posted times and dates.
- (q) To hunt or discharge firearms within 150 yards of any camping area, dwelling, dam or timber operation, 100 yards of any paved public road or highway, or from within the right-of-way of any developed road (paved or unpaved) which is open for vehicular traffic [provided, however, that standers hunting the WMA roads closed to vehicular traffic (roads closed with gates and/or signage indicating closed to vehicular traffic) on Geneva and Upper Delta AREAS are allowed during scheduled dog deer hunts; hunters using shotguns with No. 5 shot or smaller are allowed to hunt WMA roads and right-of-ways, excluding any named county or state roads]; within a posted safety zone or on Sunday within one/half mile of any church. On AREAS located within U.S. Forest Service lands, hunters must adhere to U.S. Forest Service rules specific to that unit see local U.S. Forest Service rules.
- (r) To transport harvested deer or turkey from any AREA before being checked at the designated checking stations or kiosk or reported as specified for each Area Map Permit.
- (s) For any person except authorized personnel to operate any motor driven vehicle behind, under or around any locked gate, barricaded road or sign which prohibits vehicular traffic. Jackson County Waterfowl Areas open roads are marked on the mandatory map permit, no creating new trails. Individuals with a mobility disability may request authorization in writing to use motorized vehicles or other

- power-driven mobility devices on state-owned lands under the jurisdiction of the Wildlife and Freshwater Fisheries Division. Such request will be evaluated based on the provisions of the Americans with Disabilities Act of 1990, as amended, and 28 C.F.R. §35.137.
- (t) For any unauthorized person to possess and/or operate ANY UNLICENSED MOTOR DRIVEN VEHICLE on Autauga, Black Warrior, William R. Ireland, Sr.-Cahaba River, Choccolocco, Coosa, David K. Nelson, Hollins, Jackson County Waterfowl Areas except Coon Gulf Tract, Little River (within Little River Canyon National Preserve), Lowndes, Martin Community Hunting Area, Mulberry Fork, Oakmulgee, Perdido River, and Forever Wild Gothard-AWF Yates Lake AREAS. Only authorized personnel or persons legally hunting, fishing, or camping in a designated campsite are allowed on W. R. Ireland, Sr. Cahaba River WMA one hour after sunset.
- (u) For any unauthorized person to possess or operate ANY UNLICENSED MOTOR DRIVEN VEHICLE on any AREA, except when utilized for the expressed purpose of hunting or hunting related activity; and when operated only on regularly used roads open for public four-wheel motorized vehicle traffic excluding Geneva State Forest Zone B.
- (v) For any unauthorized person to ride or possess horses on any AREA except: (1) on roads open to four-wheel motorized vehicles, excluding Autauga and Geneva Zone A (where no horses are permitted); and (2) in areas, roads, and trails, designated as open to horses, excluding Autauga and Geneva Zone A (where no horses are permitted). On Coosa horses are not permitted in the campgrounds from October 1 until after the last day of turkey season.
- (w) For any unauthorized person to ride or possess horses on any AREA on days of scheduled gun deer hunts, and during legal hours of turkey hunting, except those portions of AREAS kept open to such activity by the National Park Service, U. S. Forest Service, and except on Freedom Hills, James D. Martin-Skyline, and the Jacinto Port Tract of W. L. Holland and Mobile-Tensaw Delta AREAS where horses are only allowed on designated horse trails. At Freedom Hills and the Jacinto Port Tract of W. L. Holland and Mobile-Tensaw Delta AREAS, horses are only allowed from March 1 to the beginning of turkey season and May 4 to September 14. Riding or possession of horses on any AREA, except those on National Park Service lands, U. S. Forest Service lands, and Geneva State Forest, shall be restricted to holders of a valid Wildlife Management Area license and a valid Wildlife management area permit.
- (x) For any person to hunt any wildlife species (except turkey, migratory birds, and while hunting legally designated species during legal nighttime hours) without wearing the minimum requirement of hunter orange as described in 220-2-.85.
- (y) For any person except authorized personnel to block or otherwise stop traffic on any road or at any gate by parking a vehicle in such a way that passage around the vehicle, or access to the gate, is impeded.
- (z) For any person to possess, deposit, distribute or scatter grain/corn, salt, litter, or any other materials on any AREA maintained by the Department of Conservation and Natural Resources prior to receiving approval from said Department.
- (aa) To damage or remove any artifacts, trees, firewood, plants, dirt, gravel or sod without legal authorization.

- (bb) To erect any permanent tree stand or install any screw-in type steps, spikes, nails or otherwise damage any tree.
- (cc) To intentionally cast a light of any kind, either hand held, affixed to a vehicle, or otherwise, between the hours of sunset and sunrise from motor vehicles except those vehicles traveling in a normal manner on an open established road.
- (dd) To hunt from an elevated stand or platform without attaching themselves to the tree or platform with a full body safety harness capable of supporting their weight.
- (ee) To violate any restrictions viewed on the Outdoor Alabama WMA Check-In application, WMA map permit, daily permit, or posted restrictions on entry, hunting, fishing, or other conduct.
- (ff) To release any animal, bird, fish, or other wildlife on any WMA, Refuge, or Public Lands without first obtaining written permission from the Wildlife and Freshwater Fisheries Division.
- (gg) To possess any open alcoholic beverages outside designated camping areas. Possession of alcoholic beverages shall be prohibited on any AREA in counties that prohibit the possession of alcohol and on campgrounds of Coosa WMA.
- (hh) For any person to possess any firearm while hunting with bow and arrow or crossbow, except on days of either sex gun deer hunts. Nothing in this regulation prohibits or requires a wildlife management area permit for the possession of handguns by lawfully authorized persons for personal protection, provided the handguns are not used to hunt or take or to attempt to take wildlife except as otherwise provided by this regulation.
- (ii) To hunt small game during youth gun deer hunts and primitive weapon hunts except on Grand Bay Savanna, and the W. L. Holland and Mobile-Tensaw Delta AREAS, and except waterfowl in Upper Delta (Zone B) AREAS.
- (2) Individuals must follow the listed rules to participate in the scheduled youth deer or turkey hunts on any AREA.
 - (a) Up to two (2) youth participants must be accompanied by an adult supervisor. The adult supervisor is to remain within 30 feet of the youth at all times.
 - (b) Youth is defined as those individuals who have not reached their sixteenth birthday.
 - (c) Adult is defined as those individuals twenty-one years old or older or the parent of the youth who are in possession of all required state hunting licenses (and state and federal waterfowl stamps if required to hunt waterfowl) and WMA map permit.
 - (d) Only one firearm will be allowed for each youth. Only the youth hunter will be permitted to utilize the firearm for hunting.
 - (e) The adult/youth group is to sign in and out at the AREA checking station as a single unit, except at David K. Nelson, Grand Bay Savanna, Upper Delta, W.L. Holland and Mobile-Tensaw Delta AREAS.
 - (f) Both the adult and youth will be required to wear hunter orange while deer hunting, as defined in 220-2-.85.
- (3) All deer and turkeys harvested must be properly recorded and reported pursuant to paragraph (1)(r) above and through Gamecheck Program requirements pursuant to Regulation 220-2-.146.

- (4) It shall be unlawful on Swan Creek, Crow Creek, Mud Creek and Raccoon Creek AREAS:
 - (a) For any person to leave his or her vehicle parked at the approved launching sites. Hunters must use the designated parking areas. However, physically disabled persons with approved handicapped vehicles may be parked at the designated handicap parking location at the main launch only.
 - (b) For any person to excavate, to hunt or attempt to hunt from any dug-out or excavated area.
 - (c) For all blinds, excluding Swan Creek limited quota blinds, to be left in said areas for more than one day. All such blinds shall be disposed of as deemed advisable by the Wildlife and Freshwater Fisheries Division of the Department of Conservation and Natural Resources.
 - (d) For any person using waterforl decoys on Mud Creek WMA, Crow Creek WMA, and Raccoon Creek WMA to leave said decoys overnight.
 - (e) For any person to access the water in the section of Mud Creek WMA that lies west of the railroad tracks and east of the furthest west Mud Creek WMA boundary 48 hours prior to waterfowl season openings. Persons may enter that area at 3:00 AM on waterfowl season opening days.
- (5) The following shall apply to the dewatering units on Swan Creek, Mud Creek and Raccoon Creek AREAS:
 - (a) All boats and/or boat blinds used for hunting of waterfowl on said dewatering units shall be launched and removed daily or shall be floated to an approved launching site for overnight mooring. [For the Swan Creek AREA, see (7)]
 - (b) It shall be unlawful for any person to use commercial fishing gear within said dewatering units from November 1 through January 31.
 - (c) Temporary blinds may be used for one day only and removed by the hunter. All such blinds, except boat blinds, left in said areas for more than one day shall be disposed of as deemed advisable by the Wildlife and Freshwater Fisheries Division of the Department of Conservation and Natural Resources.
 - (d) All activity is prohibited in said dewatering units, and Crow Creek WMA from 7:00 PM to 3:00 AM during the period of Nov. 1 Feb. 15, and 48 hours prior to waterfowl season openings.
 - (e) It shall be unlawful to use airboats.
 - (f) It shall be unlawful to hunt waterfowl in Mud Creek (Wannville) and Raccoon Creek dewatering units, on Tuesdays, Wednesdays, and Thursdays, except for the last two weeks of waterfowl season. All activity in the Mud Creek (Wannville), and Raccoon Creek dewatering units is prohibited on those days unless authorized by WFF personnel.
 - (g) It shall be unlawful to hunt waterfowl in Swan Creek WMA dewatering unit on Tuesdays, Wednesdays and Thursdays, except for the last two weeks of waterfowl season. All activity in the Swan Creek WMA dewatering unit is prohibited on those days unless authorized by WFF personnel. During the dates between the youth/veteran season and regular season, gates to West Dike Road and the Main Launch Road will be locked. All activity in and around the dewatering unit during this time is prohibited.
 - (h) It shall be unlawful to have more than 25 shotgun shells in the possession of each hunter (excluding youth hunters during the designated youth hunt days) while hunting waterfowl on all Jackson County Waterfowl

- Management Areas (Crow Creek, Mud Creek and Raccoon Creek), Swan Creek WMA and Mallard-Fox AREAS.
- (i) It shall be unlawful to use gasoline-powered motors in Mud Creek (Wannville) dewatering unit and Racoon Creek dewatering unit (North of Hwy 117).
- (j) It shall be unlawful to launch any vessel in Mud Creek (Wannville) and Racoon Creek dewatering units and Crow Creek WMA prior to 3:00 AM daily. All hunters preparing to hunt waterfowl are not allowed in the water prior to 3:00 AM daily.
- (6) It shall be unlawful to operate airboats and air-cooled motors (go-devil type motors) on those portions of Crow Creek and North Sauty Refuges lying north of U.S. Hwy 72 and the Green Tree Reservoir on Mud Creek from November 1 to April 30 of each year.
- (7) It shall be unlawful to construct and/or utilize permanent waterfowl hunting blinds (those using building materials and/or remaining in position overnight) anywhere on the Swan Creek, Mallard-Fox Creek, or Jackson County Waterfowl Area (Mud Creek, Crow Creek, and Raccoon Creek) WMA's, except on the Swan Creek WMA dewatering unit where specified. All such blinds to be placed in the Swan Creek WMA dewatering unit must be registered in accordance with the following conditions:
 - (a) The allocation of blinds will be determined through a limited quota system by random selection for individuals 16 years of age or older. In order to apply, ALL applicants are required to obtain a Conservation Identification Number (CID); those who are 16 to 64 years of age must have a hunting license (All Game, Small Game, or Heritage license), State Duck Stamp, and a WMA license to register for the blind drawing. Applicants will be processed through www.outdooralabama.com. Any violation of the rules, regulations, or law by permit holder or guest while hunting the dewatering unit will result in that individual losing their eligibility for the remainder of the waterfowl season and their bling being disqualified for the remainder of the season. The disqualified blind will have to be removed within 48 hours of notification. All waterfowl hunting blinds of selection applicants must be at Swan Creek WMA between the hours of 8:00 AM - 11:00 AM on the third Saturday of October for inspection. Only thirty (30) selected blinds will be installed at predetermined sites in the dewatering unit. All registered blinds receiving one of the 30 predetermined sites must be installed at the predetermined blind location marker prior to gate closing on the first Saturday in
 - (b) Blinds must meet Selected Blind Specifications established by the Wildlife and Freshwater Fisheries Division and deemed acceptable by an inspecting team in order to be approved for use. For information or a copy of the procedures, call (256) 353-2634.
 - (c) All blinds passing inspection will be tagged by a Wildlife and Freshwater Fisheries employee. The tag must remain attached to the blind for the duration of the blind's stay on the Area. Tags shall not be moved to a different blind. It is the hunter's responsibility to make sure the blind they hunt from is properly tagged. No person may hunt from an untagged blind.
 - (d) The Wildlife and Freshwater Fisheries Division's Blind Governing Committee shall be the final authority in resolving any dispute concerning selected waterfowl blinds. The Blind Governing Committee shall be made up of the following people: District 1 Conservation Enforcement

- Supervisor, two Conservation Enforcement Officers, District 1 Supervising Wildlife Biologist, and the Area Wildlife Biologist for Swan Creek AREA.
- (e) Each selected blind must be completely camouflaged with natural material (cane, oak limbs, or other similar materials) except for the boat entrance and the shooting holes before being placed in the dewatering unit. Camouflaged netting, burlap or other similar materials will not be accepted as camouflage, except when used to cover the boat entrance and/or shooting holes.
- (f) Selected blinds must be anchored within 10 feet of the appropriate blind location marker. Blinds must remain within 10 feet of the blind location marker during the entire waterfowl season. Blind markers shall not be moved or otherwise altered or tampered with. No blind may be attached to the location marker in any way. If a blind is founf to be attached to a marker, all hunters in the blind will be deemed to be in violation of this regulation. If it is determined by the blind governing committee that a blind marker has been moved or otherwise altered or tampered with, that blind shall be subject to disqualification from hunting by the Blind Governing Committee.
- (g) Any blind location that is unoccupied by the selected party 30 minutes prior to legal shottings hours may be utilized by the public.
- (h) The removal of all blinds shall be conducted from the Sunday following the February youth/veteran waterfowl hunt to no later than the third Sunday of February.
- (i) Anyone launching a boat or preparing to hunt waterfowl within the dewatering unit may not depart any launch site or enter the water before 3:00 AM daily and must be out of the water no later than 7:00 PM daily.
- (j) Dewatering area access gates will be closed on the first Saturday in November at sunset and will be opened by 3:00 AM the opening day of waterfowl season. No activity is allowed in or around the dewatering unit during the period gates are closed.
- (k) It shall be unlawful to hunt waterfowl within 150 yards of an occupied or unoccupied blind on Swan Creek WMA Dewatering Unit.
- (1) It shall be unlawful to be within the Swan Creek WMA dewatering unit on youth/veteran waterfowl hunt days unless you are a hunting veteran, a youth hunter, or accompanying a hunting veteran or youth (only the veteran or youth may hunt).
- (m) The committee shall have the authority to disqualify any blind if a dispute occurs and it can not be resolved; or for any violation involving Selected Blind Specifications; or for any violation of any portion of this section of the regulation pertaining to the Swan Creek dewatering area. Any blind that is disqualified by the committee shall be deemed immediately ineligible to be hunted from and shall be removed from the dewatering unit for the remainder of the waterfowl season following notification of the blind owner. The blind owner will have 48 hours in which to move the blind to an approved launch site for mooring and no more than seven-days following notification of disqualification, for its complete removal from the WMA. Should the blind owner of a disqualified blind fail to move the blind to an approved launch for mooring and/or to completely remove any such blinds, trailers, or parts thereof from the WMA within the specified times listed above, the blind shall be deemed to be the property of the Department of Conservation and Natural Resources and shall be utilized

or destroyed as deemed advisable by the Wildlife & Freshwater Fisheries Division.

(8) Hunting on Cedar Creek, Crow Creek, Fred T. Stimpson, Portland Landing, Uchee Creek and Upper State Special Opportunity Areas (SOA) will be permitted through a limited quota permit system by random computerized selection. Participants are required to attain a Conservation Identification Number (CID) and apply through www.outdooralabama.com to register for a limited number of quota permits available for hunts on these AREAS. All successful applicants must attain and have in possession a valid Alabama hunting license, WMA license, and state and federal duck stamps if applicable.

Any violation of any rules, regulations, or laws by permit permit holder or guest while hunting on any SOA will result in that individual forfeiting the remainder of their hunt and losing their eligibility for future SOA hunts. Failure to participate in solicited hunt without providing Wildlife and Freshwater Fisheries 7 days prior notice of cancellation will result in that individual losing their eligibility for future SOA hunts. Hunters and guests shall only hunt and scout in their assigned hunt unit(s). All deer and turkey hunters are required to report all harvests pursuant to the Gamecheck System requirements in regulation 220-2-.146. Other requirements for hunters participating in limited quota hunts on the SOAs include:

(a) On Cedar Creek, Portland Landing and Uchee Creek SOA:

- It shall be unlawful to hunt on any SOA unless selected by random draw for a limited quota permit for specific hunt dates on the assigned SOA and hunt unit(s). The permit holder and one guest may only access (excluding approved scouting days) and hunt the assigned SOA and hunt unit(s) for those permitted days. No substitutions will be allowed.
- 2. Each deer hunt begins at noon on Day 1 and ends on Day 4 of the hunt at noon. On other days of the hunt, hunters may enter the SOA 1½ hour prior to legal sunrise and must exit the AREA by 1½ hour after legal sunset.
- 3. During deer and turkey hunts, travel to and from assigned hunt units shall be from 1½ hour prior to legal sunrise and up to 1½ hour after legal sunset and between 10:00 AM and 2:00 PM.
- 4. Antlered bucks harvested are required to have a minimum main beam spread of 16" (outside the ears) or 18" main beam (3x the length of the ear). One antlered buck and three antlerless deer to a hunter for each permit duration.
- 5. <u>Deer hunters are required</u> to record data of harvest date, sex, lactation presence, weight, and antler measurements on provided data forms at a SOA kiosk, as well as complete the hunter observation data sheet. Deer hunters are also required to extract the jawbone and leave it at SOA kiosk.
- 6. <u>Turkey hunters are required</u> to record the harvest date, weight, spur length, and beard length on provided data forms at a SOA kiosk, as well as complete the hunter observation data sheet.
- 7. <u>Hunters are required</u> to email pictures of their harvest to the managing biologist.

(b) On Crow Creek SOA:

- 1. Waterfowl Hunting:
 - a. It shall be unlawful to hunt on Crow Creek SOA unless selected by random draw for a limited quota permit for specific hunt dates on the assigned hunt unit. The permit holder and four guests may only access (excluding approved scouting days) and hunt the assigned hunt unit for those permitted times and days. No substitutions will be allowed.
 - b. It shall be unlawful to operate any motorized vehicle on the SOA without

- authorization.
- c. It shall be unlawful to use gasoline-powered motors on the SOA.
- d. Unauthorized activity is prohibited in the SOA. In addition, hunters may
 enter the Crow Creek SOA at 4:00 AM; all hunting activity is prohibitied
 after 12:00 noon; all parties should be off the SOA no later than 1:30
 PM
- e. It shall be unlawful to leave assigned hunt unit for any reason except when departing the SOA for the day.
- f. Temporary blinds may be used for the duration of the hunt and removed by permit holder. All such blinds left in said SOA after the hunt will be disposed of as deemed adviseable by Wildlife and Freshwater Fisheries Division of the Department of Conservation and Natural Resources.
- g. It shall be unlawful to have more than 25 shotgun shells in the possession of each hunter while hunting waterfowl on the SOA. This does not apply to Youth Waterfowl Days.
- h. It shall be unlawful for any limited quota permitted hunter to hunt without possessing a daily permit from kiosk self-service box located at entrance. When obtaining permit, the tear-off stub with number matching daily permit must be filld out and deposited in return slot of self-service box. The Harvest Report portion of the permit is to be retained in possession of hunter until the end of the day. The harvest report portion of the permit is to be filled out and deposited in return slot of the self-service box no later than 1:30 PM after each day.

2. Archery Deer Hunts:

- a. It shall be unlawful to hunt on Crow Creek SOA unless selected by random draw for a limited quota permit for specific hunt dates on the assigned hunt unit. The permit holder and one guest may only access (excluding approved scouting days) and hunt the assigned unit for those permitted times and days. No substitutions will be allowed.
- b. Each deer hunt begins at legal shooting hours, hunters may enter Crow Creek SOA 1 ½ hour prior to legal sunrise and must exit the AREA by 1½ hour after legal sunset.
- c. It shall be unlawful to operate any motorized vehicle on the SOA without authorization.
- d. It shall be unlawful to use gasoline-powered motors on the SOA.
- e. Unauthorized activity is prohibited in the SOA.
- f. It shall be unlawful to leave assigned hunt unit for any reason except when departing the SOA for the day.
- g. It shall be unlawful for any limited quota permitted hunter to hunt without possessing a daily permit from kiosk self-service box located at entrance. When obtaining permit, the tear-off stub with number matching daily permit must filled out and deposited in return slot of self-service box. The Harvest Report portion of the permit is to be retained in possession of hunter until the end of the day. The harvest report portion of the permit is to be filled out and deposited in return slot of the self-service box no later than 6:30 PM after each day.
- h. One antlered buck and two unantlered deer to a hunter for each permit duration.

(c) On Fred T. Stimpson SOA:

- 1. Archery Deer Hunts:
 - a. It shall be unlawful to hunt Fred T. Stimpson SOA unless selected by random draw for limited quota permit for specific hunt dates on the

- assigned hunt unit. The permit holder and one guest may only access excluding approved scouting days) and hunt the assigned hunt unit for those permitted times and days. No substitutions will be allowed.
- b. The permit holder accompanied by one properly licensed guest hunter must sign in together. Hunters may sign in at 12:00 noon on Day 1 of the pre-selected hunt. There will be no entry after 3:00 PM. On all other Days sign-in begins at 5:00 AM. Travel to and from assigned hunt unit will only be permitted prior to legal sunrise and after legal sunset, with the exception of the hours between 10:00 AM and 2:00 PM. Only travel to and from hunt unit is permitted. On Days 1-3 hunters must sign out within 1 ½ hours after legal sunset. On Day 4 hunters must check out by 1:30 PM. Scouting is not permitted outside of your assigned hunt dates.
- c. One antlered buck and three unantlered deer to a hunter for each permit duration. All deer must be checked at check station prior to exiting the SOA.

2. Youth Gun Deer Hunts:

- a. The permit holders may be accompanied by two youth guest hunters and a properly licensed supervising adult 21 years old or older or parent of the youth. Hunters may only hunt in their assigned hunt unit on their specified hunt date. Only the youth may hunt.
- b. On the specified 2-day hunt hunters may sign in beginning at 5:00 AM. All hunters must be signed in prior to legal sunrise. All hunters must check out within 1 ½ hours after legal sunset. Travel to and from assigned hunt unit will be allowed between the hours of 10:00 AM and 2:00 PM. Only travel to and from hunt unit is permitted.
- c. One antlered buck and two unantlered deer to a hunter for each permit duration. All deer must be checked out prior to exiting the SOA.

3. Youth Squirrel Hunts:

- a. The permit holders 21 years old or older must be accompanied by one youth hunter and will be allowed to have two additional youth guest hunters and one properly licensed supervising adult 21 years old or older or parent of the youth, for a maximum of 5 hunters to a party for each hunt unit. Hunters are only allowed to hunt in their assigned hunt unit on their assigned hunt date. Both youth and supervisors are allowed to hunt.
- b. Permits will be issued at the check station beginning at 6:00 AM. Permitted hunters must exit the area within 1 hour after legal sunset. All squirrels harvested must be recorded at check station prior to leaving the SOA.
- 4. Turkey hunters are required to record the harvest date, weight, spur length, and beard length on provided data forms at a SOA kiosk, as well as complete the hunter observation data sheet.

(d) On Upper State SOA:

1. Archery Deer Hunts:

- a. It shall be unlawful to hunt on Upper State SOA unless selected by random draw for a limited quota permit for specific hunt dates on the assigned hunt unit. The permit holder and one guest may only access (excluding approved scouting days) and hunt the assigned hunt unit for those permitted times and days. No substitutions will be allowed.
- b. It shall be unlawful for any limited quote permitted hunter to hunt without possessing a daily permit obtained from kiosk self-service

box located at the entrance. When obtaining permit, the tear-off stub with number matching daily permit must be filled out and deposited in slot of self-service box. The Harvest Report portion of the permit is to be retained in possession of hunter until the end of the day. The Harvest Report portion of the permit is to be filled out and deposited in return slot of the self-service box no later than 1½ hours after legal sunset on Days 1-3 of hunt period. On Day 4 Harvest Report portions of the permit must be deposited in self-service box by 6:30 PM. A new permit is required for each day hunted.

- c. Deer hunters are required to record harvest date, sex, evidence of lactation, weight, and antler measurements for bucks, along with hunter observations on data forms located at SOA kiosk.
- d. Each deer hunt begins at noon on Day 1 and ends at noon on Day 4. On days 2-4 hunters may enter the SOA 1½ hours before legal sunrise. On Days 1-3 hunters must exit the area by 1½ hours after legal sunset. After legal sunrise hunters may only travel to and from assigned hunt unit betweem the hours of 10:00 AM and 2:00 PM. The hunt will conclude at 12:00 noon on Day 4 and hunters must exit the area by 6:30 PM. Scouting is not permitted outside of the dates for which you are drawn to hunt.
- e. One antlered buck and three unantlered deer to a hunter for each permit duration. All deer muct be checked at check station prior to exiting the SOA.
- Turkey hunters are required to record the harvest date, weight, spur length, and beard length on provided data forms at a SOA kiosk, as well as complete the hunter observation data sheet.
- (9) A Wildlife Management Area License (required for deer, turkey, and waterfowl), PLUS the applicable Resident or Non-Resident Hunting License [for Alabama residents 16 through 64 years of age and for non-residents 16 years of age and older], PLUS a Wildlife Management Area Permit [free of charge], are required for hunting on AREAS; provided however, that properly licensed persons under the "Wildlife Heritage License" may hunt legal small game except waterfowl on AREAS without the other licenses described herein. PLUS, in order to hunt waterfowl on AREAS, all persons must have, in addition to the otherwise required licenses and permit, a HIP and valid State (ages 16 through 64) and a valid Federal (ages 16 and over) Waterfowl Stamp.

220-2-.56 2020-2021 Wildlife Management Area Hunting Seasons

NOTE: All antiered bucks harvested (excluding those bonus bucks validated by WFF personnel) on all Wildlife Management Areas must be included in each hunter's statewide three antiered buck limit for all combined seasons.

NOTE: As per 220-2-.55 (9) A Wildlife Management Area License (required for deer, turkey and waterfowl), the applicable Resident or Non-Resident Hunting License [for Alabama residents 16 through 64 years of age and for non-residents 16 years of age and older], and a Wildlife Management Area Permit [free or charge], are required for hunting on AREAS; provided however, that properly licensed persons under the "Wildlife Heritage License" may hunt legal small game except waterfowl on AREAS without the other licenses described herein. In order to hunt waterfowl on AREAS, all persons must have, in addition to the otherwise required licenses and permit, a HIP and valid State (ages 16 through 64) and Federal (ages 16 and over) Waterfowl Stamp.

(a) District I 2020-2021 Wildlife Management Area Seasons and Bag Limits

(Northwest Alabama)

1. BLACK WARRIOR WILDLIFE MANAGEMENT AREA

(Lawrence and Winston Counties)

DEER:

Zone A

Gun - Stalk Hunting Hunter's Choice: Nov. 7. One deer a day, either one unantlered deer or one antlered.

Stalk Hunting Antlered Bucks Only: Nov. 12-14, Nov. 26-29, and Dec. 17-20. One antlered buck a day.

Primitive Weapons - Stalk Hunting Hunter's Choice: Nov 2-6. One deer a day, either one unantlered deer or one antlered buck.

Archery - Stalk Hunting Hunter's Choice: Oct. 1 – Jan. 15. One deer a day, either one unantlered deer or one antlered buck.

Stalk Hunting Antlered Bucks Only: Jan. 16 – Feb. 27. One antlered buck a day.

Archery hunting is permitted in zone closed to gun deer hunting. Archery hunters must obtain deer permit on days of gun hunts if hunting in zone open to gun hunt and abide by all gun deer hunt regulations.

Zone B

Gun - Stalk Hunting Antlered Bucks Only: Nov 19-22, Dec. 4-6 and Dec. 11-13. One antlered buck per day. *Antlered buck restrictions apply.

Primitive Weapons - Stalk Hunting Hunter's Choice: Nov. 2-6. One deer a day, either one unantlered deer or one antlered buck. **Antlered buck restrictions apply.*

Archery - Stalk Hunting Hunter's Choice: Oct. 1 – Jan. 15. One deer a day, either one unantlered deer or one antlered buck. **Antlered buck restrictions apply.*

Stalk Hunting Antlered Bucks Only: Jan. 16 – Jan. 27. One antlered buck a day. *Antlered buck restrictions apply.

Archery hunting is permitted in zone closed to gun deer hunting. Archery hunters must obtain deer permit on days of gun hunts if hunting in zone open to gun hunt and abide by all gun deer hunt regulations.

*To be legal for harvest, antlered bucks in Zone B must have at least four (4) antler points (1 inch or longer) on at least one main beam.

Zones A & B

TURKEY:

Youth - Mar. 20 (daylight until 1:00 p.m.). Gobblers only. All hunters must record their harvest at the check station.

Physically Disabled - Mar. 26 (daylight until 1:00 p.m.). Gobblers only. All hunters must record their harvest at the check station.

Regular - Mar. 27 - May 2 (daylight until 1:00 p.m.). Gobblers only. All hunters must record their harvest at the check station.

QUAIL: Nov. 7-Feb. 28. No hunting on days of gun and primitive weapons deer hunts.

RABBIT & SQUIRREL: Sep. 12-Mar. 7. No hunting on days of gun and primitive weapons deer hunts. Fox squirrel season closed.

- **RACCOON & OPOSSUM:** Sep. 1-Feb. 28 (nighttime hours only). No hunting on nights preceding or nights of gun and primitive weapons deer hunts.
- BOBCAT, COYOTE, FERAL SWINE & FOX: Open during any other scheduled WMA Hunting Season using weapons and ammunition approved for those hunts. No dogs allowed. Daylight hours only. One fox per day.
- **CROW**: Sep. 12-Feb. 28. No hunting on days of gun and primitive weapons deer hunts.
- WOODCOCK: State Seasons. No hunting on days of gun and primitive weapons deer hunts.
- **FERAL SWINE (Special Season):** Sep. 1-15 and Mar. 1-14. Permitted firearms and archery equipment and hunter orange requirements same as for gun deer hunts on the WMA. No buckshot. No dogs allowed. Daylight hours only.
- FURBEARER TRAPPING (excluding feral swine): Oct. 31-Feb. 28.

 Trapping permits must be obtained from Area Biologist. All trappers must wear hunter orange while trapping on days of gun deer hunts.

2. FREEDOM HILLS WILDLIFE MANAGEMENT AREA (Colbert County)

DEER: Youth - Stalk Hunting Hunter's Choice: Nov. 14. One deer a day – either one unantlered deer or one antlered buck. Hunters must submit all harvested deer at check station for data collection.

Gun - Stalk Hunting Hunter's Choice: Nov. 26-29 [During the Nov.26-29 deer hunt, all hunters (including archery) shall be issued a hunting permit at the check station prior to hunting each day. Check Station will be open to issue permits on days of hunt from 5:00 AM to 6:00 PM], Dec. 3-6, and Dec. 17-20.

One deer a day – either one unantlered deer or one antlered buck. All deer harvested on Saturday hunts must be presented at check station for data collection. Check station will be open from 7:00 AM to 6:00 PM. *Antlered buck restrictions apply.

Primitive Weapons - Stalk Hunting Hunter's Choice: Nov. 16-20. One deer a day – either one unantlered deer or one antlered buck. All deer harvested must be recorded at check station or hunter information board. **Antlered buck restrictions apply.*

Archery - Stalk Hunting Hunter's Choice: Oct. 15-Feb. 10. One deer a day – either one unantlered deer or one antlered buck. All deer harvested must be recorded at check station or hunter information board. **Antlered buck restrictions apply*. No hunting on days of youth deer hunts. Archery hunters must abide by all gun deer hunt regulations.

- Zone A

 Gun Stalk Hunting Antlered Bucks Only: Jan. 6-10 and Jan. 27Jan. 31. One antlered buck a day. *Antlered buck restrictions
 apply. All deer harvested on Saturdays must be presented at check
 station for data collection. Check station will be open from 7:00
 AM to 6:00 PM.
- Zone B

 Gun Stalk Hunting Antlered Bucks Only: Jan. 13-17 and Feb. 37. One antlered buck a day. *Antlered buck restrictions apply.
 All deer harvested on Saturdays must be presented at check station

for data collection. Check station will be open from 7:00 AM to 6:00 PM.

*To be legal for harvest, antlered bucks must have at least three (3) antler points (1 inch or longer) on at least one main beam.

TURKEY: Physically Disabled - Mar. 26 (daylight until 1 pm). Gobblers only. All turkey harvested must be recorded at check station or hunter information board.

Regular - Mar. 27 – May 2 (daylight until 1 pm). Gobblers only. All turkey harvested must be recorded at check station or hunter information board.

DOVE: State seasons (opening day – 12:00 noon to sunset; remainder of season – ½ hour before sunrise to sunset). Saturdays and Wednesdays only. No hunting on days of youth and gun deer hunts.

QUAIL: Nov. 7-Feb. 28. No hunting on days of youth, primitive weapons and gun deer hunts.

RABBIT & SQUIRREL: Sep. 12-Mar. 7. No hunting on days of youth, primitive weapons, and gun deer hunts. Fox squirrel season closed during February and March.

RACCOON, OPOSSUM, & FOX: Sep. 1-30 and Feb. 1-28 (nighttime hours only). Fox hunting: dogs only – no weapons.

BOBCAT, COYOTE, FERAL SWINE & FOX: Open during any other scheduled WMA Hunting Season using weapons and ammunition approved for those hunts. No dogs allowed. Daylight hours only. One fox a day.

CROW: Sept.12 – Feb. 28. No hunting on days of gun and primitive weapons deer hunts.

SNIPE: State Season. No hunting on days of youth, gun deer, and primitive weapons hunts.

WOODCOCK: State Season. No hunting on days of gun deer hunts.

FURBEARER TRAPPING (excluding feral swine): Oct. 31-Feb. 28.

Trapping permits must be obtained from Area Biologist. All trappers must wear hunter orange while trapping on days of youth and gun deer hunts.

3. LAUDERDALE WILDLIFE MANAGEMENT AREA (Lauderdale County)

DEER:

Zones A & B Gun - Stalk Hunting Hunter's Choice: Nov. 21. One deer a day, either one unantlered deer or one antlered buck. All deer harvested must be recorded at check station for data collection. Check station will be open from 7:00 AM to 6:00 PM. *Antlered buck restrictions apply.

Stalk Hunting Antlered Bucks Only: Nov. 26 - 29, Dec. 31 – Jan. 3 (Jan. 2 BONUS BUCK DAY, must be validated by WFF personnel), and Jan. 8-10. One antlered buck a day. *Antlered buck restrictions apply. All deer harvested must be recorded at check station on all Saturdays for data collection. Check station will be open from 7:00 AM to 6:00 PM.

Primitive Weapons - Stalk Hunting Hunter's Choice: Nov. 16-20. One deer a day, either one unantlered deer or one antlered

buck. All deer harvested must be recorded at check station or hunter information board. *Antlered buck restrictions apply.

Archery - Stalk Hunting Hunter's Choice: Oct. 15 - Feb. 10. One deer a day, either one unantlered deer or one antlered buck. All deer harvested must be recorded at check station or hunter information board. **Antlered buck restrictions apply.*

- Zone A Gun Stalk Hunting Antlered Bucks Only: Dec. 3 -6 and Dec. 16-20. One antlered buck a day. *Antlered buck restrictions apply. All deer harvested must be presented at check station on all Saturdays for data collection. Check station will be open from 7:00 AM to 6:00 PM.
- Zone B

 Gun Stalk Hunting Antlered Bucks Only: Dec. 10-13 and Jan.
 15 17. One antlered buck a day. *Antlered buck restrictions
 apply. All deer harvested must be presented at the check station
 on all Saturdays for data collection. Check station will be open
 from 7:00 AM to 6:00 PM.
- *To be legal for harvest, antlered bucks must have at least three (3) antler points (1 inch or longer) on at least one main beam.
- **TURKEY:** Youth Mar. 20 (daylight until 1 pm). Gobblers only. All turkey harvested must be recorded at check station or hunter information board.

Physically Disabled - Mar. 26 (daylight until 1 pm). Gobblers only. All turkey harvested must be recorded at check station or hunter information board.

Regular - Mar. 27 – May 2 (daylight until 1 pm). Gobblers only. All turkey harvested must be recorded at check station or hunter information board.

- **QUAIL:** Nov. 7-Feb. 28. No hunting on days of primitive weapons and gun deer hunts.
- RABBIT & SQUIRREL: Sep. 12 Mar. 7. No hunting on days of primitive weapons and gun deer hunts. Fox squirrel season closed during February and March.
- RACCOON & OPOSSUM & FOX: Sep. 1-30 and Feb. 1-28 (nighttime hours only). No hunting on nights preceding or nights of scheduled primitive weapons and gun deer hunts. Fox hunting: dogs only no weapons.
- BOBCAT, COYOTE, FERAL SWINE & FOX: Open during any other scheduled WMA Hunting Season using weapons and ammunition approved for those hunts. No dogs allowed. Daylight hours only. One fox a day.
- **CROW:** Sep. 12 Feb. 28. No hunting on days of gun and primitive weapons deer hunts.
- **SNIPE:** State Season. No hunting on days of primitive weapons and gun deer hunts.
- **WOODCOCK:** State Season. No hunting on days of primitive weapons and gun deer hunts.
- **WATERFOWL:** State Season. No hunting on days of youth, gun, and primitive weapons deer hunts.
- FURBEARER TRAPPING (excluding feral swine): Oct. 31 Feb. 28.

 Trapping permits must be obtained from Area Biologist. All

trappers must wear hunter orange while trapping on days of gun deer hunts.

4. RIVERTON COMMUNITY HUNTING AREA

(Colbert County)

DEER: Gun - Stalk Hunting Hunter's Choice: Open each Wednesday and Saturday of the regular Gun Deer Season in Colbert County, and from Nov. 21 - 28, Dec. 12 - 20, and Jan. 9 - 17. One deer a day, either one unantlered deer or one antlered buck. *Antlered buck restrictions apply. All deer harvested must be recorded at permit

> Archery - Stalk Hunting Hunter's Choice: Oct. 15 - Feb. 10. One deer a day, either one unantlered deer or one antlered buck. *Antlered buck restrictions apply. All deer harvested must be recorded at permit boxes.

*To be legal for harvest, antlered bucks must have at least three (3) antler points (1 inch or longer) on at least one main beam.

Physically Disabled - Mar. 26 (Daylight until 1 pm). Gobblers TURKEY: only. All turkey harvested must be recorded at permit boxes.

Regular - Mar. 27 – May 2 (Daylight until 1 pm). Gobblers only. All turkey harvested must be recorded at permit boxes.

RABBIT & SOUIRREL: Sep. 12-March 7. No hunting on days of gun deer hunts. Fox squirrel season closed during February and March.

Nov. 7-Feb. 28. No hunting on days of gun deer hunts. **QUAIL:**

RACCOON, OPOSSUM & FOX: Sep. 1-30 and Feb. 1-28 (Nighttime hours only). Fox: Dogs only, no weapons.

State Season. No hunting on days of gun deer and primitive SNIPE: weapons hunts.

WOODCOCK: State Season. No hunting on days of gun deer and primitive weapons hunts.

BOBCAT, COYOTE, FERAL SWINE & FOX: Open during any other scheduled WMA Hunting Season using weapons and ammunition approved for those hunts. No dogs allowed. Daylight hours only. One fox a day.

CROW: Sep. 12 – Feb. 28. No hunting on days of gun and primitive weapons deer hunts.

FURBEARER TRAPPING (excluding feral swine): Oct. 31-Feb. 28. Trapping permits must be obtained from Area Biologist. All trappers must wear hunter orange while trapping on days of gun deer hunts.

5. SAM R. MURPHY WILDLIFE MANAGEMENT AREA

(Lamar & Marion Counties)

DEER: Youth - Stalk Hunting Hunter's Choice Nov. 14. Two deer a day, one unantlered deer or one antlered buck.

> Gun – Stalk Hunting Hunter's Choice: Nov. 23-28, Dec. 10-13, Dec. 26-Jan. 2, Jan. 7-10 and Jan. 21-24. Two deer a day, one unantlered deer and one antlered buck.

> Primitive Weapons - Stalk Hunting Hunter's Choice: Nov 16-20. Two deer a day, one unantlered deer and one antlered buck.

Archery - Stalk Hunting Hunter's Choice: Oct. 15-Feb. 10. Two deer a day, one unantlered deer and one antlered buck. Harvested deer must be recorded at the check station.

TURKEY: Youth - Mar. 13 (Daylight until 1:00 p.m.). Gobblers only.

Physically Disabled - Mar. 19 (Daylight until 1:00 p.m.).

Gobblers only.

Regular - Mar. 20-May 2 (Daylight until 1:00 p.m.). Gobblers

Regular - Mar. 20-May 2 (Daylight until 1:00 p.m.). Gobblers only. Harvested turkeys must be recorded on the form at the check station.

- **RABBIT & SQUIRREL:** Sep. 12-Mar. 7. No hunting on days of youth, primitive weapons and gun deer hunts. Fox Squirrel season closed during February and March.
- **QUAIL:** Nov. 7-Feb. 28. No hunting on days of youth, gun and primitive weapons deer hunts.
- RACCOON, OPOSSUM, & FOX: Sep. 1-Feb. 28 (Nighttime hours only). No hunting on nights preceding or nights of youth, gun and primitive weapons deer hunts. Fox hunting: Dogs only, no weapons.
- **SNIPE:** State Season. No hunting on days of youth, gun and primitive weapons deer hunts.
- **WOODCOCK:** State Season. No hunting on days of youth, gun and primitive weapons deer hunts.
- **DOVE:** State season (12:00 noon until sunset). No hunting on days of youth, gun and primitive weapons deer hunts.
- **CROW:** Sep. 1-Feb. 28. No hunting on days of youth, gun, and primitive weapons deer hunts.
- **WATERFOWL:** State Season. No hunting on days of youth, gun, and primitive weapons deer hunts.
- BOBCAT, COYOTE, FERAL SWINE & FOX: Open during any other scheduled WMA Hunting Season using weapons and ammunition approved for those hunts. No dogs allowed. Daylight hours only. One fox a day.
- **FERAL SWINE (Special Season):** Sep. 1-8 and Feb. 13-21 Permitted firearms and archery equipment and hunter orange requirements same as for gun deer hunts on the WMA. No buckshot. No dogs allowed. Daylight hours only.
- FURBEARER TRAPPING (excluding feral swine): Oct. 31-Feb. 28.

 Trapping permits must be obtained from Area Biologist. All trappers must wear hunter's orange while trapping on days of gun deer hunts.
- 6. SEVEN-MILE ISLAND WILDLIFE MANAGEMENT AREA (Lauderdale County)
 - (i) ALL AREAS OF SEVEN-MILE ISLAND WILDLIFE MANAGEMENT AREA EXCEPT KEY CAVE NATIONAL WILDLIFE REFUGE:

DEER: Archery - Stalk Hunting Hunter's Choice Dec. 26 – Feb. 10. Two deer a day, one unantlered and one antlered buck. All deer harvested must be recorded at permit box.

WATERFOWL: State Season.

GOOSE: State Season.

SPECIAL TEAL SEASON: State Season.

YOUTH WATERFOWL: State Season.

DOVE: State Season (12:00 Noon until sunset on opening day, then ½ hour before sunrise until sunset.).

RABBIT & SQUIRREL: Sep. 12-Mar. 7. Fox Squirrel season closed during February and March.

SNIPE: State Season.

RACCOON, OPOSSUM, & FOX: Sep. 1-Feb. 28 (Nighttime hours only). Fox hunting: Dogs only, no weapons.

CROW: Sep. 12-Feb. 28.

QUAIL: Nov. 7-Feb. 28.

WOODCOCK: State Season.

RAIL: State Season.

BOBCAT, COYOTE, FERAL SWINE, BEAVER & FOX: Open during any other scheduled WMA Hunting Season using weapons and ammunition approved for those hunts. No dogs allowed. Daylight hours only. One fox a day.

FERAL SWINE (Special Season): Sept. 12-Oct. 25. Shotguns using slugs only, primitive weapons, bow and arrow, and crossbows. Hunter Orange Requirements as on WMA Gun Deer Hunts would also apply. No dogs allowed. Daylight hours only.

FURBEARER TRAPPING (Excluding Feral Swine): Oct. 31-Feb. 28. Trapping permits must be obtained from Area Biologist.

BOW-FISHING: Mar. 1-Aug. 31 (Nongame fish only).

(ii) KEY CAVE NATIONAL WILDLIFE REFUGE: HUNTING ALLOWED ONLY FOR THE FOLLOWING SPECIES AND ONLY ON MONDAYS, TUESDAYS, FRIDAYS AND SATURDAYS WITHIN THE FOLLOWING SEASONS: (Lauderdale County)

DEER: Archery - Stalk Hunting Hunter's Choice: Dec. 26 – Feb. 10. Two deer a day, one unantlered deer and one antlered buck.

DOVE: State Season (12:00 Noon until sunset on opening day, then ½ hour before sunrise until sunset).

RABBIT & SQUIRREL: Sept. 12 – March 7. Fox squirrel season closed during February and March.

SNIPE: State Season.

RACCOON, OPOSSUM, & FOX: Sept. 1 – Feb. 28.

CROW: Sept. 12 – Feb. 28. QUAIL: Nov. 7 – Feb. 28. WOODCOCK: State Season.

BOBCAT, COYOTE, FERAL SWINE, & FOX: Open during any other scheduled WMA Hunting Season using weapons and ammunition approved for those hunts. No dogs allowed. Daylight hours only. One fox a day.

FERAL SWINE (Special Season): Sept. 12 – Oct. 25. Shotguns using slugs only, primitive weapons, bow and arrow, and crossbows. Hunter Orange Requirements as on WMA Gun Deer Hunts would also apply. No dogs allowed. Daylight hours only.

WATERFOWL, RAIL & FURBEARER TRAPPING: CLOSED.

 SWAN & MALLARD-FOX CREEK WILDLIFE MANAGEMENT AREA (Limestone, Morgan, and Lawrence Counties)

DAILY PERMIT REQUIRED FOR EACH HUNT DAY FOR ALL GAME HUNTING ON DATES BELOW. EACH hunter must obtain daily permit for each hunt day at a self-service kiosk. Permits will be available at the entrance roads to Main Launch, West Dike, Dairy Road, Day Park, and at the District 1 Office on Harris Station Road for Swan Creek WMA; at County Line Road and Flower Hill Road for Mallard-Fox Creek WMA or other data collection stations. SEE MAP.

ALL HARVEST (big and small game) MUST BE RECORDED AT ONE OF THE LOCATIONS LISTED ABOVE.

DEER: Archery - Stalk Hunting Hunter's Choice: Oct. 15-Nov. 20. Two deer a day, one unantlered and one antlered buck. Hunters must record all harvested deer on WMA App or Daily Permit and return at Daily Permit Boxes or kiosks.

WATERFOWL: State Seasons. Hunters must record all harvested waterfowl on WMA App of Daily Permit and return at Daily Permit Boxes or kiosks.

SANDHILL CRANE: By draw permit only. State Season. (Sunrise to 12:00 noon).

Limit of 1 box (25 shells per person) in possession on Swan Creek WMA while waterfowl hunting. No waterfowl hunting in Swan Creek WMA dewatering unit on Tuesdays, Wednesdays and Thursdays except for the last 14 days of the waterfowl season. All activity prohibited in the dewatering unit on these days.

DOVE: State Season. (Noon until sunset.)

RABBIT & SQUIRREL: Sep. 12-March 7. Fox Squirrel season closed during February and March.

RACCOON, OPOSSUM, & FOX: Sept. 1-Feb. 28 (Nighttime Hours Only). Fox hunting: Dogs only, no weapons.

CROW: Sept. 5 - Feb. 28 (Closed During Regular Waterfowl Season).

QUAIL: CLOSED.
SNIPE: State Season.
WOODCOCK: State Season.
RAIL: State Season.

BOBCAT, BEAVER, FOX & COYOTE: Open during any other scheduled WMA Hunting Season using weapons and ammunition approved for those hunts. No dogs allowed. Daylight hours only. One fox a day.

FURBEARER TRAPPING (Excluding Feral Swine): Oct. 31 - Feb. 28. Trapping permits must be obtained from Area Biologist.

BOW FISHING: March 1-Aug. 31 – Non-game fish only.

- (b) District II 2020-2021 Wildlife Management Area Seasons and Bag Limits (Northeast Alabama)
- 1. CHOCCOLOCCO WILDLIFE MANAGEMENT AREA and MT. LONGLEAF NWR SEGMENT (Calhoun and Cleburne Counties)

DAILY PERMIT REQUIRED FOR EACH HUNT DAY FOR ALL GAME HUNTING ON DATES BELOW. Hunters must obtain daily

permit for each hunt day at a self-service kiosk or Check-In on the WMA App. Permits will be available at the check station at the intersection of Forest Service Road 522 and AL HWY 9, intersection of Forest Service Road 500 and Forest Service Road 553, Skeeter Branch Hunt Camp, East End Hunt Camp, Big Oak Hunt Camp, Bains Gap Road, or other data collection stations. SEE MAP. ALL HARVEST (big and small game) MUST BE RECORDED AT ONE OF THE LOCATIONS LISTED ABOVE. DEER:

Zones A & B Youth - Stalk Hunting Hunter's Choice: Oct. 31 – Nov. 1. One deer a day, either one unantlered deer or one antlered buck. No antler restrictions.

Hunters must record all harvested deer on WMA App or Daily Permit and return at check station or kiosks.

Gun - Stalk Hunting Antlered Bucks Only: Zone A - Nov. 7, Zone B - Nov. 8. One antlered buck a day. *Antlered buck restrictions apply.

Hunters must submit all harvested deer at check stations located at the intersection of FS road 500 and 553 on Nov. 7 for data collection and at check station located on FS road 522 and AL Hwy. 9 for Nov. 8 for data collection.

Primitive Weapons - Stalk Hunting Hunter's Choice: Nov. 2-6. One deer a day, either one unantlered deer or one antlered buck. *Antlered buck restrictions apply. Hunters must record all harvested deer on WMA App or Daily Permit and return at check station or kiosks.

Archery - Stalk Hunting Hunter's Choice: Oct. 1-Jan. 27. One deer a day, either one unantlered deer or one antlered buck. *Antlered buck restrictions apply. No hunting on days of youth deer hunt. Hunters must record all harvested deer on WMA App or Daily Permit and return at check station or kiosks. Archery Hunting is permitted in zone closed to gun deer hunting. Archery hunters must abide by all gun deer hunt regulations if hunting in zone open to gun deer hunting.

Zone A

Gun - Stalk Hunting Hunter's Choice: Nov. 21-22. One deer a day, either one unantlered deer or one antlered buck. **Antlered buck restrictions apply*.

Stalk Hunting Antlered Bucks Only: Dec. 4-6 and Dec. 18-20. One antlered buck a day. *Antlered buck restrictions apply.

Check station at intersection of Forest Service Road 500 and Forest Service Road 553 will be opened for data collection on Nov. 21-22, Dec. 4-5 and Dec. 18-19. All deer harvested on these days must be presented at the check station. When check station is closed hunters must record all harvested deer on WMA App or Daily Permit. Permit shall be returned at check station or kiosks located within Zone A.

Zone B

Gun - Stalk Hunting Hunter's Choice: Nov.27 - Nov. 28. One deer a day, either one unantlered deer or one antlered buck. **Antlered buck restrictions apply.*

Stalk Hunting Antlered Bucks Only: Dec. 11-13 and Dec. 26-28. One antlered buck a day. *Antlered buck restrictions apply.

Check station at intersection of Forest Service Road 522 and Alabama Hwy. 9 will be opened for data collection on Nov. 27-28, Dec. 11-12 and Dec. 26-27. All deer harvested on these days must be presented at the check station. When check station is closed hunters must record all harvested deer on WMA App or Daily Permit and return at check station or kiosks located in Zone B.

*To be legal for harvest, antlered bucks must have at least four (4) antler points (1 inch or longer) on at least one main beam.

Zones A & B

TURKEY: Youth - March 20-21 (daylight hours). Gobblers only.

Physically Disabled - March 26 (daylight hours). Gobblers only.

Regular - March 27 - May 2 (daylight hours). Gobblers only. All successful turkey hunters must record their harvest on daily permit and return at either the check station located at the intersection of Hwy 9 & FS road 522, check station located at intersection of FS road 500 & 553, or kiosk SEE MAP

DOVE: State Season (12:00 noon until sunset). Closed on Mt. Longleaf NWR Segment.

QUAIL: Nov. 7 - Feb. 28. No hunting on days of scheduled youth, gun, and primitive weapons deer hunts.

RABBIT: Sept. 12 - March 7. No hunting on days of scheduled youth, gun, or primitive weapons deer hunts.

SQUIRREL: (Gray) Sept. 12 - March 7. No hunting on days of scheduled youth, gun, and primitive weapons deer hunts.

(Fox) Closed.

- RACCOON, OPOSSUM, & FOX: Sept. 1 Feb. 28 (nighttime hours only).

 No hunting on nights preceding or nights of scheduled youth, gun, and primitive weapons deer hunts. Fox hunting: Dogs only, no weapons. No dogs daylight hours only on Mt. Longleaf NWR Segment.
- BOBCAT, COYOTE, FERAL SWINE & FOX: Open during any other scheduled WMA Hunting Season using weapons and ammunition approved for those hunts. No dogs allowed. Daylight hours only. One fox a day.
- **CROW:** Sept. 12 Feb. 28. No hunting on days of gun and primitive weapons deer hunts.
- WOODCOCK: State Season. No hunting on days of scheduled gun deer hunts.
- **FERAL SWINE (Special Season) & COYOTE:** Oct. 2-10 and March 1-10. Permitted firearms and archery equipment and hunter orange requirements same as for gun deer hunts on the WMA. No buckshot. No dogs allowed. Daylight hours only.
- FURBEARER TRAPPING (excluding feral swine): Oct. 31 Feb. 28.

 Trapping permits must be obtained from Area Biologist. All trappers must wear hunter orange while trapping on days of gun deer hunts. Closed on Mt. Longleaf NWR Segment.

2. COOSA WILDLIFE MANAGEMENT AREA (Coosa County)
CHECK-IN ON WMA APP OR DAILY PERMITS REQUIRED FOR
EACH HUNT DAY FOR ALL GAME HUNTING ON DATES LISTED

BELOW. Hunter's must check-in on the WMA App or obtain a daily permit for each hunt day at a self-service kiosk. Permits will be available at the check station across from Mt. Moriah Church and kiosks at entrance to Weogufka Tract off County Road 56, WMA boundary on Road 11, Double Bridges on County Road 29, intersection of County Road 27 & WMA Road 72, and Alabama Power Company Higgins Ferry Park accessed by Chilton County Road 28.

DEER: Youth - Stalk Hunting Hunter's Choice: Nov. 14 - 15. One deer a day, either one unantlered deer or one antlered buck. *Antler buck restrictions apply.

Hunters must record results of hunt on WMA App or Daily Permit and return at check station or kiosk.

Gun - Stalk Hunting Hunter's Choice: Nov. 21, Nov. 27 - 28. One deer a day, either one unantlered deer or one antlered buck. *Antlered buck restrictions apply. All deer harvested on these dates must be checked in for mandatory data collection at the check station across from Mt. Moriah Church or mobile check station on WMA Rd. 11.

Stalk Hunting Antlered Bucks Only: Dec. 12 - 13, Dec. 26 - 29, Jan. 16 - 17, Jan. 23 - 25 and Feb. 6 - 8. One antlered buck a day. *Antlered buck restrictions apply. Any deer harvested must be checked in for mandatory data collection at the check station across from Mt. Moriah Church on Nov. 21, Nov. 27 - 28, Dec. 12 - 13, Dec. 26 - 27, Jan. 16 - 17, Jan. 23 - 24, and Feb. 6 - 7.

Hunters must record results of hunt on WMA App or Daily Permit and return at check station or a kiosk on days when check station is closed.

Primitive Weapons - Stalk Hunting Hunter's Choice: Nov. 18 - 20. One deer a day, either one unantlered deer or one antlered buck. **Antlered buck restrictions apply*.

Hunters must have daily permit and record results of hunt at check station or kiosks.

Archery- Stalk Hunting Hunter's Choice: Oct. 15 – Feb. 10. One deer a day, either one unantlered deer or one antlered buck. *Antlered buck restrictions apply. No hunting on days of youth gun deer hunt. Hunters must have daily permit and record results of hunt on the daily permit and return at check station or a kiosks on days when check station is closed. Archery hunters must abide by all gun deer hunt regulations during gun hunts.

*To be legal for harvest, antlered bucks must have at least three (3) antler points (1 inch or longer) on at least one main beam.

WMA APP CHECK-IN OR DAILY PERMIT REQUIRED FOR ALL TURKEY AND SMALL GAME HUNTING. Daily Permits will be available at the check station across from Mt. Moriah Church and kiosks at entrance to Weogufka Tract off County Road 56, WMA boundary on Road 11, Double Bridges on County Road 29, intersection of County Road 27 & WMA Road 72, and Alabama Power Company Higgins Ferry Park accessed by Chilton County Road 28. All hunters must possess a daily permit and report results of hunt at the Check Station or Kiosk.

- **TURKEY:** Youth Mar. 13 15 (daylight until 1:00 p.m.). Gobblers only. **Physically Disabled -** Mar. 19 (daylight until 1:00 p.m.). Gobblers only.
 - **Regular -** Mar. 20 May 2 (daylight until 1:00 p.m.). Gobblers only.
- DOVE: State seasons (12:00 noon until sunset on opening day, then ½ hour before sunrise to sunset). Tuesdays, Thursdays, and Saturdays only. No hunting on days of youth, gun, and primitive weapons deer and feral swine hunts.
- **QUAIL:** Nov. 7 Feb. 28. No hunting on days of scheduled youth, gun, and primitive weapons deer hunts.
- **RABBIT & SQUIRREL:** Sep. 12 Mar. 7. No hunting on days of scheduled youth, gun, and primitive weapons deer hunts. Fox squirrel season closed during February and March.
- **CROW:** Sep. 5 Feb. 28. No hunting on days of scheduled youth, gun, and primitive weapons deer hunts.
- RACCOON, OPOSSUM & FOX: Sep. 1 –Feb. 28 (nighttime hours only). No hunting on nights preceding or nights of scheduled youth, gun, and primitive weapons deer hunts. Fox hunting: Dogs only, no weapons.
- BOBCAT, COYOTE, FERAL SWINE & FOX: Open during any other scheduled WMA Hunting Season using weapons and ammunition approved for those hunts. No dogs allowed. Daylight hours only. One fox a day.
- WOODCOCK & SNIPE: State Season. No hunting on days of scheduled gun and primitive weapons deer hunts.
- **WATERFOWL:** State seasons. No hunting on days of scheduled gun and primitive weapons deer hunts.
- FERAL SWINE (Special Season) & COYOTE: Sept. 1 9 and March 1 9. Permitted firearms & archery equipment and hunter orange requirements same as for gun deer hunts on the WMA. No buckshot. No dogs allowed. Daylight hours only.
- FURBEARER TRAPPING (Excluding Feral Swine): Oct. 31 Feb. 28.

 Trapping permits must be obtained from Area Biologist. All trappers must wear hunter orange while trapping on days of gun deer hunts.
- 3. CROW CREEK, MUD CREEK AND RACCOON CREEK WILDLIFE MANAGEMENT AREAS AND COON GULF TRACT (Jackson County)

WMA APP CHECK-IN OR DAILY PERMITS REQUIRED FOR EACH HUNT DAY FOR ALL GAME HUNTING ON DATES LISTED BELOW. Hunters must check-in on WMA App or obtain a daily permit for each hunt day at check station or a self-service kiosk. SEE MAP FOR LOCATIONS.

- (i) Crow Creek, Mud Creek & Raccoon Creek MWA's:
- **DEER:** Archery Stalk Hunting Hunters' Choice: Oct. 24 Nov. 1 and Jan. 2 10. Two deer a day one unantlered deer and one antlered buck. Limited gate access during January hunt.
- WATERFOWL: State seasons (1/2 hour before sunrise to sunset).

SANDHILL CRANE: By draw permit only. (Sunrise to 12:00 noon).

Limit of 1 box (25 shells a person) in possession on all Jackson County WMA'S while waterfowl and sandhill crane hunting. No waterfowl or sandhill crane hunting in Mud Creek (Wannville) and Raccoon Creek dewatering impoundments (outlined in map/regulation form) on Tuesdays, Wednesdays, and Thursdays, except during the last 14 days of the season. All activity prohibited in these locations on these days. No gasoline powered motors allowed in Mud Creek (Wannville) dewatering unit and Raccoon Creek dewatering unit north of HWY 117.

DOVE: State seasons (12:00 noon until sunset opening day, then ½ hour before sunrise until sunset Fri-Sun.; ½ hour before sunrise to 12:00 noon Mon.-Thu.).

QUAIL: CLOSED

RABBIT & SQUIRREL: Sep. 12 – Mar. 7. No rabbit or squirrel hunting from Oct. 24 – Nov. 1 and Jan. 2 – 10. Fox squirrel season closed during February and March.

RACCOON, OPOSSUM & FOX: Sep. 12 - Feb 28. (Nighttime hours only). No raccoon, opossum & fox hunting from Oct. 24 – Nov. 1. Fox hunting: Dogs only, no weapons.

BOBCAT, COYOTE, FERAL SWINE & FOX: Open during any other scheduled WMA Hunting Season using weapons and ammunition approved for those hunts. No dogs allowed. Daylight hours only. One fox a day.

CROW: Sep. 5 – Feb. 28.

RAIL, WOODCOCK & SNIPE: State season.

FERAL SWINE (Archery Only): Mar. 1-14. Daylight hours only.

FURBEARER TRAPPING (excluding feral swine): Oct. 31 – Feb. 28. Trapping permits must be obtained from Area Biologist.

BOWFISHING: March 1 – Aug. 31. Nongame fish only. Fishing license required.

(ii) Coon Gulf Tract:

DEER: Youth - Stalk Hunting Hunters' Choice: Nov. 14 - 15. One deer a day, either one unantlered deer or one antlered buck.

Gun - Stalk Hunting Hunter's Choice: Nov. 21 - 22, Nov. 27 - 29 and Jan. 15 - 17. One deer a day, either one unantlered deer or one antlered buck.

Primitive Weapons - Stalk Hunting Hunters' Choice: Nov. 16 - 20. One deer a day, either one unantlered deer or one antlered buck.

Archery - Stalk Hunting Hunters' Choice: Oct. 15 – Feb. 10. One deer a day, either one unantlered deer or one antlered buck. No hunting on days of youth deer hunt.

TURKEY: Youth - March 27 - 28 (daylight until 1:00 p.m.). Gobblers only.

Physically Disabled - April 2 (daylight until 1:00 p.m.). Gobblers only.

Regular - April 3-May 2 (daylight until 1:00 p.m.). Gobblers only.

DOVE: State seasons (12:00 noon until sunset opening day, then ½ hour before sunrise until sunset Fri.-Sun.; ½ hour before sunrise to 12:00 noon. Mon.-Thu.).

QUAIL: CLOSED

RABBIT & SQUIRREL: Sept. 12 – March 7. No hunting on days of scheduled youth, gun, and primitive weapons deer hunts. Fox squirrel season closed during February and March.

RACCOON, OPOSSUM & FOX: Sept. 1 – Feb. 28 (nighttime hours only). No hunting on nights preceding or nights of scheduled youth, gun, and primitive weapons deer hunts. Fox hunting: Dogs only, no weapons.

BOBCAT, COYOTE, FERAL SWINE & FOX: Open during any other scheduled WMA Hunting Season using weapons and ammunition approved for those hunts. No dogs allowed. Daylight hours only. One fox a day.

CROW: Sept. 5 – Feb. 28. No hunting on days of scheduled youth, gun, and primitive weapons deer hunts.

RAIL, WOODCOCK & SNIPE: State seasons.

WATERFOWL: NO OPEN SEASON.

FERAL SWINE (Archery Only): March 1-14. No dogs allowed. Daylight hours only.

FURBEARER TRAPPING (excluding feral swine): Oct. 31 – Feb. 28.

Trapping permits must be obtained from Area Biologist. All trappers must wear hunter orange while trapping on days of gun deer hunts.

BOWFISHING: May 1 – Aug. 31. Nongame fish only. Fishing license required.

4. NORTH SAUTY AND CROW CREEK WATERFOWL REFUGES (Jackson County)

DEER: Archery Only - Stalk Hunting Hunter's Choice: Oct. 24 – Nov. 1 and Jan. 2 - 10. Gates will not be open for Jan. 2 – 10 hunt. Two deer a day, one unantlered deer and one antlered buck. Sauta Cave NWR – closed to deer hunting.

DOVE: FIRST SEGMENT STATE SEASON (12:00 noon until sunset opening day, then ½ hour before sunrise to sunset Fri.-Sun.; ½ hr. before sunrise to 12:00 noon Mon. – Thu.).

QUAIL: CLOSED

RABBIT & SQUIRREL: Sept. 12 – Oct. 23 and Feb. 8 – March 7. No hunting on days of archery deer hunting. Fox Squirrel season closed during February and March.

RACCOON & OPOSSUM: Sept. 12 – Oct. 23. (nighttime hours only). No hunting on days of archery deer hunting.

BOBCAT, COYOTE, FERAL SWINE & FOX: Open during any other scheduled WMA Hunting Season using weapons and ammunition approved for those hunts. No dogs allowed. Daylight hours only. One fox a day.

WATERFOWL: NO OPEN SEASON.

FERAL SWINE: Sept. 1-9 & May 1-8. (Archery, Rimfire and Shotguns with slugs only). No dogs allowed. Daylight hours only.

FURBEARER TRAPPING (excluding feral swine): Oct. 31 – Jan. 31. (water or land sets), Feb. 1 - 29 (water sets only). Trapping permits must be obtained from Area Biologist.

BOWFISHING: May 1 – Aug. 31. Nongame fish only. Fishing license required.

5. HOLLINS WILDLIFE MANAGEMENT AREA

(Clay & Talladega Counties)

WMA App CHECK-IN OR DAILY PERMITS REQUIRED FOR EACH HUNT DAY FOR ALL GAME HUNTING ON DATES LISTED BELOW, AND NON-HUNTING RELATED WMA USER ACTIVITIES. DAILY PERMITS WILL BE AVAILABLE AT SELF SERVICE BOXES LOCATED AT LOCATIONS LISTED BELOW.

Hunters must obtain a daily permit for each hunt day at a self-service box in the open zone.

PERMIT LOCATIONS:

Zone A- Permits available at kiosks located at intersection of Hwy 148 and Forest Service Road 607, the intersection of Forest Service Road 615 and Forest Service Road 616, and the intersection of Trammel Road (Forest Service Road 603) and Hwy. 148, and intersections of Horns Valley Road and Forest Service Road 662-A.

Zone B- Permits available at the check station located on Clay Co. Rd. 4 in Hollins and kiosks located on the east side of Bull Gap Road, southside of Cutoff Road (Forest Service 689) and the intersection of Trammel Road (Forest Service Road 603) and Hwy. 148.

DEER:

Zones A & B Youth - Stalk Hunting Hunter's Choice: Nov. 14 - 15. One deer a day, either one unantlered deer or one antlered buck. Hunters must record results of hunt at check station or kiosks.

Gun - Stalk Hunting Hunter's Choice: Nov. 21 - 22. One deer a day, either one unantlered deer or one antlered buck. *Antlered buck restrictions apply for Zone A & Zone B. Any deer harvested must be checked in at the check station on Clay County Rd. 4 in Hollins or mobile check stations at the intersection of Forest Roads 616 and 607.

Primitive Weapons - Stalk Hunting Hunter's Choice: Nov. 16 - 18 and Jan. 2 - 4. One deer a day, either one unantlered deer or one antlered buck. *Antlered buck restrictions apply for Zone A & Zone B. All deer harvested must be checked in at check station on Clay County Rd. 4 in Hollins on Jan. 5. Hunters must have daily permit and record results of hunt at check station or kiosks when check station is closed.

Archery - Stalk Hunting Hunter's Choice: Oct. 15 – Feb. 10. One deer a day, either one unantlered deer or one antlered buck. Archery hunters must harvest antlered bucks on days of antlered buck only gun deer hunts. No hunting on days of youth gun deer hunt. *Antlered buck restrictions apply for Zone A & B. Hunters must have daily permit and record results of hunt at check station or kiosks. Archery hunting is permitted in zone closed to gun deer hunting. Archery hunters must obtain deer permit on days of gun hunts if hunting in zone open to gun hunt and abide by all gun deer hunt regulations.

Zone A

DEER: Gun - Stalk Hunting Antlered Bucks Only: Dec. 4 - 6, Jan. 9 - 11, and Jan. 30 - Feb. 1. One antlered buck a day. *Antlered buck restrictions apply in Zone A. Any deer harvested must be checked in at the mobile check station at the intersection of Forest Service Roads 616 and 607 for mandatory data collection on Dec. 5, Jan. 9 - 10, and Jan. 30 - 31. When mobile check station is closed, Hunters must record results of hunt at Zone A kiosks.

Zone B

DEER: Gun - Stalk Hunting Antlered Bucks Only: Dec. 19 - 20, Jan. 15 - 17, Jan. 23 - 25 and Feb. 6 - 7. One antlered buck a day. *Antlered buck restrictions apply for Zone B. Any deer harvested must be checked in at the check station located on Clay County Rd. 4 in Hollins for mandatory data collection on all Zone B gun hunt dates. When check station is closed, Hunters must record results of hunt at check station or Zone B kiosks.

*To be legal for harvest, antlered bucks in Zone A & B must have at least three (3) antler points (1 inch or longer) on at least one main beam.

Zones A & B: WMA App CHECK-IN OR DAILY PERMIT REQUIRED FOR ALL TURKEY AND SMALL GAME HUNTING.

Hunters must obtain a daily permit for each hunt day at a kiosk self-service box. Permits for Zone A will be available at kiosks located at intersection of Hwy 148 and Forest Service Road 607, the intersection of Forest Service Road 615 and Forest Service Road 616, and the intersection of Trammel Road (Forest Service Road 603) and Hwy 148, and the intersection of Horns Valley Road and Forest Service Road 662-A. Permits for Zone B will be available at the check station located on Clay Co Rd. 4 in Hollins and kiosks located on the east side of Bull Gap Road and the intersection of Trammel Road (Forest Service Road 603) and Hwy 148.

TURKEY: Archery - Nov. 19 - 25 and Dec. 16 - 24. Gobblers only. No turkey hunting on days of gun deer hunts.

Youth - Mar. 19 - 20 (daylight until 1:00 p.m.). Gobblers only. **Physically Disabled** - Mar. 26 (daylight until 1:00 p.m.). Gobblers only.

Regular - Mar. 27 - May 2 (daylight until 1:00 p.m.). Gobblers only.

DOVE: State seasons. Mondays, Wednesdays, and Saturdays only. No hunting on days of youth, gun, and primitive weapons deer hunts.

QUAIL: Nov. 7 – Feb. 28. No hunting on days of youth, gun, and primitive weapons deer hunts.

RABBIT & SQUIRREL: Sept. 12 – March 7. No hunting on days of youth, gun, and primitive weapons deer hunts. Fox squirrel season closed during February and March.

RACCOON, OPOSSUM & FOX: Sep. 1 – Feb. 28 (nighttime hours only). No hunting on nights preceding or nights of scheduled youth, gun, and primitive weapons deer hunts. Fox hunting: Dogs only, no weapons.

BOBCAT, COYOTE, FERAL SWINE & FOX: Open during any other scheduled WMA Hunting Season using weapons and

ammunition approved for those hunts. No dogs allowed. Daylight hours only. One fox a day.

CROW: Sep. 5 – Feb. 28. No hunting on days of youth, gun, and primitive weapons deer hunts.

WOODCOCK & SNIPE: State Season. No hunting on days of gun deer hunts.

FURBEARER TRAPPING (excluding feral swine): Oct. 31 – Feb 28.

Trapping permits must be obtained from Area Biologist. All trappers must wear hunter orange while trapping on days of gun deer hunts.

FERAL SWINE (Special Season) & COYOTE: March 1-10. Permitted firearms and archery equipment and hunter orange requirements same as for gun deer hunts on the WMA. No buckshot. No dogs allowed. Daylight hours only.

6. JAMES D. MARTIN-SKYLINE WMA (Jackson County)

WMA App CHECK-IN OR DAILY PERMITS REQUIRED FOR EACH HUNT DAY FOR ALL GAME HUNTING ON DATES LISTED BELOW. Hunters must check-in on the WMA App or obtain a daily permit for each hunt day at check station or a self-service kiosk. SEE MAP FOR LOCATIONS

DEER:

Zones A & B Youth - Stalk Hunting Hunter's Choice: Nov. 14. One deer a day, either one unantlered deer or one antlered buck. No antler restrictions.

Primitive Weapon - Stalk Hunting Hunter's Choice: Nov. 16 - 20, and Dec. 4 - 6. One deer a day, either one unantlered deer or one antlered buck. *Antlered buck restrictions apply for Zone A & B.

Archery - Stalk Hunting Hunter's Choice: Oct. 15 – Feb. 10. One deer a day – either one unantlered deer or one antlered buck. Archery hunters must harvest antlered bucks on days of antlered buck only gun deer hunts. No hunting on days of youth gun deer hunt. Archery hunters must abide by all gun deer hunt regulations when hunting on days of gun deer hunts.

*Antlered buck restrictions apply for Zone A & B.

Gun - Stalk Hunting Hunter's Choice: Nov. 21 - 22 and Nov. 27 - 29. One deer a day, either one unantlered deer or one antlered buck. *Antlered buck restrictions apply for Zone A and B.

Stalk Hunting Antlered Bucks Only: Dec. 11 - 13, and Dec. 18 - 20, Dec. 26 - Jan. 1, Jan. 15 - 17, and Jan. 29 - 31. One antlered buck a day. *Antlered buck restrictions apply for Zone A & B. Check Station open every Saturday when hunts are in progress and Nov. 27 for biological data collection.

^{*}To be legal for harvest, antlered bucks in Zone A and Zone B must have at least three (3) antler points (1 inch or longer) on at least one main beam.

TURKEY: Youth - Mar. 19 (daylight until 1:00 p.m.). Gobblers only. All successful hunters must record their harvest at the check station.

Physically Disabled - Mar. 26 (daylight until 1:00 p.m.). Gobblers only. All successful hunters must record their harvest at the check station.

Regular - Mar. 27 - May 2 (daylight until 1:00 p.m.). Gobblers only. All successful hunters must record their harvest at the check station.

DOVE: State seasons (12:00 noon until sunset). Wednesdays and Saturdays only. No hunting on days of youth, gun, and primitive weapons deer hunts.

QUAIL: Nov. 7 – Feb. 28. No hunting on days of youth, gun, or primitive weapons deer hunts.

RABBIT: (Zone A)- Oct. 1 – March 7. No hunting on days of youth, gun, or primitive weapons deer hunts. (Zone B)- Feb. 2 – Feb. 28.

SQUIRREL: Oct. 1 – March 7. No hunting on days of youth, gun, and primitive weapons deer hunts. Fox squirrel season closed during February and March.

RACCOON, OPOSSUM & FOX: Sept. 12 – Feb. 28 (nighttime hours only). No hunting on nights preceding or nights of scheduled youth, gun, and primitive weapons deer hunts. Fox hunting: Dogs only, no weapons.

BOBCAT, COYOTE, FERAL SWINE & FOX: Open during any other scheduled WMA Hunting Season using weapons and ammunition approved for those hunts. No dogs allowed. Daylight hours only. One fox a day.

CROW: Sept. 12 – Feb. 28. No hunting on days of gun and primitive weapons deer hunts.

WOODCOCK & SNIPE: State seasons. No hunting on days of gun and primitive weapons deer hunts.

WATERFOWL: State seasons. No hunting on days of gun and primitive weapons deer hunts.

FURBEARER TRAPPING (excluding feral swine): Nov. 7 – Feb. 28.

Trapping permits must be obtained from Area Biologist. All trappers must wear hunter orange while trapping on days of gun deer hunts.

FERAL SWINE (Special Season) & COYOTE: March 8 – 12, June 19 – 27. Permitted firearms and archery equipment and hunter orange requirements same as for gun deer hunts on the WMA. No buckshot. No dogs allowed. Daylight hours only.

7. LITTLE RIVER WILDLIFE MANAGEMENT AREA (Cherokee and DeKalb Counties)

WMA APP CHECK-IN OR DAILY PERMITS REQUIRED FOR EACH HUNT DAY FOR ALL GAME HUNTING ON DATES LISTED BELOW. Hunters must check-in on WMA App or obtain a daily permit for each hunt day at the check station or self-service kiosk. SEE MAP FOR LOCATIONS.

ALL HARVEST (BIG AND SMALL GAME) MUST BE RECORDED ONE WMA APP OR AT CHECK STATION OR KIOSK (SEE MAP FOR LOCATIONS) ON DAYS WHEN CHECK STATION IS CLOSED.

DEER: Youth - Stalk Hunting Hunter's Choice: Nov. 14 - 15. One deer a day, either one unantlered deer and one antlered buck. All hunters must return results of hunt at check station or kiosk. **Gun** - Stalk Hunting Hunter's Choice: Nov. 21, Nov. 27 - 29 and Dec. 4 - 6. One deer a day, either one unantlered deer or one antlered buck. * **Antlered buck restrictions apply.** Check station will be opened for biological data collection on Nov. 21, Nov. 27 - 28 and Dec. 4 - 5. All deer harvested on these days must be presented at check station. When Check Station is closed hunters must record result of hunt on daily permit and

return at check station or kiosk.

Stalk Hunting Antlered Bucks Only: Dec. 11 - 13, Dec. 26 - 28, and Jan. 15 - 17. One antlered buck a day. * *Antlered buck restrictions apply.* Check station will be opened for data collection on Dec. 11 - 12, Dec. 26 - 27, and Jan. 15 - 16. All deer harvested on these days must be presented at check station. When Check Station is Closed hunters must record results of hunt on daily permit and return at check station or a kiosk.

Primitive Weapons - Stalk Hunting Hunter's Choice: Nov. 16 - 20 and Dec. 21 - 24. One deer a day, either one unantlered deer or one antlered buck. * *Antlered buck restrictions apply*. All hunters must record results of hunt on daily permit and return at the check station or at the kiosk. SEE MAP

Archery- Stalk Hunting Hunter's Choice: Oct. 15 – Feb. 10. One deer a day, either one unantlered deer or one antlered buck. * Antlered buck restrictions apply. Hunters must record results of hunt on daily permit and return at the check station or kiosk. Archery hunters must harvest antlered bucks on days of antlered buck only gun deer hunts. No hunting on days of youth gun deer hunt. Archery hunters must abide by all gun deer hunt regulations when hunting on days of gun deer hunts.

*To be legal for harvest, antlered bucks must have at least three (3) antler points (1 inch or Longer) on at least one main beam.

TURKEY: Youth - March 13 - 14 (daylight until 1:00 p.m.). Gobblers only. All hunters must record results of hunt on daily permit and return to check station or kiosk.

Physically Disabled - March 19 (daylight until 1:00 p.m.). Gobblers only. All hunters must record results of hunt on daily permit and return to check station or kiosk.

Regular - March 20 - May 2 (daylight until 1:00 p.m.). Gobblers only. All hunters must records results of hunt on daily permit and return to check station or kiosk.

DOVE: State seasons (12:00 noon until sunset). No hunting on days of youth, gun, and primitive weapons deer hunts.

QUAIL: Nov. 7 – Feb. 28. No hunting on days of youth, gun, and primitive weapons deer hunts.

- **RABBIT & SQUIRREL:** Sept. 12 March 7. No hunting on days of youth, gun, and primitive weapons deer hunts. Fox squirrel season closed during February and March.
- RACCOON, OPOSSUM & FOX: Sept. 1 Feb. 28 (nighttime hours only). No hunting on nights preceding or nights of scheduled youth, gun, or primitive weapons deer hunts. Fox hunting: Dogs only, no weapons.
- BOBCAT, COYOTE, FERAL SWINE & FOX: Open during any other scheduled WMA Hunting Season using weapons and ammunition approved for those hunts. No dogs allowed. Daylight hours only. One fox a day.
- **CROW:** Sept. 12 Feb. 28. No hunting on days of gun and primitive weapons deer hunts.
- **WATEFOWL:** State seasons. No hunting on days of gun and primitive weapons deer hunts.
- FURBEARER TRAPPING (excluding feral swine): Oct. 31 Feb. 28.

 Trapping permits must be obtained from Area Biologist. All trappers must wear hunter orange while trapping on days of gun deer hunts.
- **FERAL SWINE (Special Season) & COYOTE:** Mar. 1 10. Permitted firearms and archery equipment and hunter orange requirements same as for gun deer hunts on WMA. No buckshot. No dogs allowed. Daylight hours only.

8. MARTIN COMMUNITY HUNTING AREA (Tallapoosa County)

DEER: Archery - Stalk Hunting Hunter's Choice: Oct. 15 – Feb. 10. One deer a day, either one unantlered deer or one antlered buck.

RABBIT & SQUIRREL: Sept. 12 – March 7. Fox squirrel season closed during February and March.

TURKEY: Youth - March 27 (daylight hours until 1:00 p.m.). Gobblers only.

Regular - April 3 – May 2 (daylight hours until 1:00 p.m.). Gobblers only.

QUAIL: Nov. 7 – Feb. 28 WOODCOCK: State Season CROW: Sept. 5 – March 7

FERAL SWINE & COYOTE: Open during any other scheduled WMA hunting season using weapons and ammunition approved for those hunts. No Dogs Allowed.

WATERFOWL: State Season.

(c) District III 2020-2021 Wildlife Management Area Seasons and Bag Limits (Central-West Central Alabama)

1. CHARLES D. KELLEY – AUTAUGA COUNTY WILDLIFE MANAGEMENT AREA (Autauga County)

- **HUNTERS USE MAP PERMIT FOR ALL HUNTS** (Only one signed map permit required each season, must be in possession of signed map permit when hunting)
- **DEER:** Archery Stalk Hunting Hunter's Choice: Oct. 15 Feb. 10. One deer a day, either one unantlered deer or one antlered buck. All

hunters must record their harvest at a kiosk or contact the Area Biologist. Archery hunters must abide by all gun deer hunt regulations when hunting on days of gun deer hunts. *Antlered buck restrictions apply.

Youth - Stalk Hunting Hunter's Choice: Nov. 14. One deer a day, either one unantlered deer or one antlered buck. All hunters must record their harvest at a kiosk or contact Area Biologist.

Gun - Stalk Hunting Antlered Bucks Only: Nov. 21 - 22, Dec. 26 - 29, Jan. 3 - 7, Jan. 15 - 17 and Feb 4 - 7. One antlered buck a day. The **MANDATORY** check station will be open from 1:00 pm to 6:30 pm on every Saturday during a gun deer hunt to collect harvest data and assist WMA users. All other hunters must record their harvest at a kiosk or contact the Area Biologist. *Antlered buck restrictions apply.

Primitive Weapons - Stalk Hunting Hunter's Choice: Dec. 16 - 20. One deer a day, either one unantlered deer or one antlered buck. The MANDATORY check station will be open from 1:00 pm to 6:30 pm on every Saturday during a gun deer hunt to collect harvest data and assist WMA users. All other hunters must record their harvest at a kiosk or contact the area biologist. *Antlered buck restrictions apply.

*To be legal for harvest, antlered bucks must have at least three (3) antler points (1 inch or longer) on at least one main beam.

DOVE: State seasons (12:00 noon to sunset). Wednesdays and Saturdays only. No hunting on days of youth, gun, and primitive weapons deer hunts.

QUAIL: Nov 7 – Feb. 28. No hunting on days of gun deer hunts.

RABBIT & SQUIRREL: Sept. 12 – March 7. Fox squirrel season closed during February and March. No hunting on days of gun deer hunts.

RACCOON & OPOSSUM: Sept. 1 – Feb. 28 (nighttime hours only). No hunting on days of gun deer hunts.

TURKEY: Youth - March 20 (daylight until 1:00 p.m.). Gobblers only. All hunters must record their harvest in the log at the kiosk on Paul Mattocks Drive or contact the Area Biologist.

Physically Disabled- March 26 (daylight hours until 1:00 p.m.). Gobblers only. All hunters must record their harvest in the log at the kiosk on Paul Mattocks Drive or contact the Area Biologist.

Regular - March 27 - May 2 (daylight hours until 1:00 p.m.). Gobblers only. All hunters must record their harvest in the log at the kiosk on Paul Mattocks Drive or contact the Area Biologist.

BOBCAT, COYOTE & FOX: Open during any other scheduled WMA Hunting Season using weapons and ammunition approved for those hunts. No dogs allowed. Daylight hours only. One fox a day.

CROW: Sept. 5 – March 7. No hunting on days of gun deer hunts.

SNIPE: State Season. No hunting on days of gun deer hunts.

WOODCOCK: State Season. No hunting on days of gun deer hunts.

WATERFOWL: State seasons. No hunting on days of gun deer hunts.

FALCONRY:Legally permitted falconers may take migratory game birds (not more than three (3) a day in aggregate combination) and resident game birds and animals following the State seasons and bag limits (Except on Saturdays and Wednesdays of the State dove season).

FURBEARER TRAPPING (excluding feral swine): Oct. 31 – Feb. 28. Trapping permits must be obtained from Area Biologist. All trappers must wear hunter orange.

2. WILLIAM R. IRELAND, SR. – CAHABA RIVER WILDLIFE MANAGEMENT AREA (Bibb and Shelby Counties)

HUNTERS USE MAP PERMIT FOR ALL HUNTS (Only one signed map permit required each season, must be in possession of signed map permit when hunting) A separate permit will be issued daily on scheduled hunter's choice gun deer hunts from the checking station.

DEER: Youth – Stalk Hunting Hunter's Choice: Nov. 14 - 15. One deer a day, either one unantlered deer or one antlered buck. All deer harvested must be recorded at the check station, kiosk, or contact the Area Biologist. Archery hunting only on Cahaba River Refuge.

No gun deer hunting permitted on Cahaba River Refuge.

Gun - Stalk Hunting Hunter's Choice: Nov. 28 - 29. One deer a day, either one unantlered deer or one antlered buck. Hunter's Choice Gun Deer Hunt Permits (including archery) will be issued daily from the check station starting at 4:30 am. It is MANDATORY to bring all deer harvested on this hunt to the check station for analysis and data collection. *Antlered buck restrictions apply. Archery hunting only on Cahaba River Refuge. No gun deer hunting permitted on Cahaba River Refuge.

Stalk Hunting Antlered Bucks Only: Nov. 30 – Dec. 04, Dec. 12 – 18, Dec. 26 – Jan. 1, Jan. 9 - 15, and Jan. 23 - 29 (Jan. 23 Bonus Buck Day, must be validated by WFF personnel at check station prior to leaving Area). One antlered buck a day. All deer harvested must be recorded at the check station, kiosk, or contact the Area Biologist. *Antlered buck restrictions apply. Archery hunting only on Cahaba River Refuge. No gun deer hunting permitted on Cahaba River Refuge.

Primitive Weapons - Stalk Hunting Hunter's Choice: Nov. 16 - 20. One deer a day, either one unantlered deer or one antlered buck. All deer harvested must be recorded at the check station, kiosk, or contact the Area Biologist. *Antlered buck restrictions apply. Archery hunting only on Cahaba River Refuge. No gun deer hunting permitted on Cahaba River Refuge.

Archery - Stalk Hunting Hunter's Choice: Oct. 15 – Feb. 10. One deer a day, either one unantlered deer or one antlered buck. *Antlered buck restrictions apply. Archery deer hunting only on Cahaba River Refuge. Archery hunters must abide by all gun deer hunt regulations when hunting on days of gun deer hunts. All deer harvested must be recorded at the check station, kiosk, or contact the Area Biologist.

*To be legal for harvest, antlered bucks must have at least three (3) antler points (1 inch or longer) on at least one main beam.

TURKEY: Youth – March 13 - 14 (daylight until 1:00 pm). Gobblers only. All hunters must record their harvest at the check station, kiosk, or notify the Area Biologist.

Physically Disabled – March 19 (daylight until 1:00 pm). Gobblers only. All hunters must record their harvest at the check station, kiosk, or notify the Area Biologist.

Regular – March 20 – May 2 (daylight until 1:00 pm). Gobblers only. All hunters must record their harvest at the check station, kiosk, or notify the Area Biologist.

- DOVE: State seasons (12:00 noon until sunset). Wednesdays and Saturdays only. No hunting on days of youth, gun, and primitive weapons deer hunts. No open season on the Cahaba River Refuge.
- **QUAIL:** Nov. 7 Feb. 28. No hunting on days of youth, gun, and primitive weapons deer hunts.
- **RABBIT & SQUIRREL**: Sept. 12 March 7. No hunting on days of youth, gun, and primitive weapons deer hunts. Fox squirrel season closed during February and March.
- RACCOON, & OPOSSUM: Sept. 1 Feb. 28. (nighttime hours only).
- BOBCAT, COYOTE, FERAL SWINE & FOX: Open during any other scheduled WMA Hunting Season using weapons and ammunition approved for those hunts. No dogs Allowed. Daylight hours only. One fox a day.
- CROW: Sept. 1 Feb. 28. No hunting on days of youth, gun, and primitive weapons deer hunts. No open season on the Cahaba River Refuge.
- SNIPE: State Season. No hunting on days of gun and primitive weapons deer hunts.
- WOODCOCK: State Season. No hunting on days of gun and primitive weapons deer hunts. No open season on Cahaba River Refuge.
- WATERFOWL: State seasons (½-hour before sunrise until sunset). No hunting on days of gun and primitive weapons deer hunts. No open season on the Cahaba River Refuge.
- FURBEARER TRAPPING (excluding feral swine): Oct. 31 Feb. 28. Trapping permits must be obtained from Area Biologist. All trappers must wear hunter orange while trapping. No open season on the Cahaba River Refuge.

3. DAVID K. NELSON WILDLIFE MANAGEMENT AREA (Greene, Hale, Marengo & Sumter Counties)

HUNTERS USE MAP PERMIT FOR ALL HUNTS (Only one signed map permit required each season, must be in possession of signed map permit when hunting)

DEER: Youth - Stalk Hunting Hunter's Choice: Nov. 14 - 15. One deer a day, either one unantlered deer or one antlered buck. All successful hunters must record their harvest at the kiosk or notify the Area Biologist.

Gun – Stalk Hunting Hunter's Choice: Nov. 21 – 22 and Dec. 4 - 10. All successful hunters must record their harvest at a kiosk or notify Area Biologist. One deer a day – either one unantlered deer or one antlered buck. *Antlered buck restrictions apply on all units.

Stalk Hunting Antlered Bucks Only: Dec. 26 - 27, Jan. 1 - 7, Jan. 15 - 17, Jan. 22 - 24, and Feb. 1 - 5. All successful hunters must record their harvest at a kiosk or notify the Area Biologist. One antlered buck a day. * Antlered buck restrictions apply on all units.

Primitive Weapons - Stalk Hunting Hunter's Choice: Nov. 16 - 20 and Dec. 19 - 22. All hunters must record their harvest at a kiosk or notify the Area Biologist. One deer a day, either one unantlered deer or one antlered buck. *Antlered buck restrictions apply on all units. Archery - Stalk Hunting Hunter's Choice: Oct. 15 – Feb. 10. One deer a day, either one unantlered deer or one antlered buck. Archery hunters must abide by all gun deer hunt regulations when hunting on days of gun deer hunts. All hunters must record their harvest at a kiosk or notify the Area Biologist.

TURKEY: Youth – March 13 - 14 (daylight until 1:00 p.m.). Gobblers only. All hunters must record their harvest at a kiosk or notify Area Biologist.

Physically Disabled – March 19 (daylight until 1:00 p.m.). Gobblers only. All hunters must record their harvest at a kiosk or notify Area Biologist.

Regular — March 20 — May 2 (daylight until 1:00 p.m.). Gobblers only. All hunters must record their harvest at a kiosk or notify Area Biologist.

DOVE: State season (12:00 noon until sunset). No hunting on days of scheduled youth, gun, and primitive weapons deer hunts.

QUAIL: Nov. 7 – Feb. 28. No hunting on days of scheduled youth, gun, and primitive weapons deer hunts.

RABBIT & SQUIRREL: Sept. 12 – March 7. No hunting on days of scheduled youth, gun, and primitive weapons deer hunts. Fox Squirrel season closed during February and March.

RACCOON & OPOSSUM: Sept. 1 – Feb. 28 (nighttime hours only).

BOBCAT, COYOTE, FERAL SWINE & FOX: Open during any other scheduled WMA Hunting Season using weapons and ammunition approved for those hunts. No dogs allowed. Daylight hours only. One fox a day.

CROW: Sept. 12 – Feb. 28. No hunting on days of gun and primitive weapons deer hunts.

FERAL SWINE: March 1 - 8. No dogs allowed. Daylight hours only. All successful hunters must record their harvest at a kiosk or notify Area Biologist.

SNIPE: State Season. No hunting on days of primitive weapons and gun deer hunts.

WOODCOCK: State Season. No hunting on days of scheduled gun and primitive weapons deer hunts.

WATERFOWL: All units open during state season until 12:00 noon. No hunting on days of gun or primitive weapons deer hunts.

^{*}Antlered buck restrictions apply on ALL UNITS.

^{*}To be legal for harvest, antlered bucks must have at least three (3) antler points (1 inch of longer) on at least one main beam.

FURBEARER TRAPPING (excluding feral swine): Oct. 31 – Feb. 28.

Trapping permits must be obtained from Area Biologist. All trappers must wear hunter's orange while trapping.

4. LOWNDES WILDLIFE MANAGEMENT AREA

(Lowndes County)

HUNTERS USE MAP PERMIT FOR ALL HUNTS (Only one signed map permit required each season, must be in possession of signed map permit when hunting)

Dutch Bend Tract

DEER: Archery Only - Stalk Hunting Antlered Bucks Only: Oct. 15 - 24. Archery Only. One antlered buck a day. *Antler buck restrictions apply.

Stalk Hunting Hunter's Choice: Oct. 25 – Feb. 10. Archery Only. Two deer a day, one unantlered deer and one antlered buck. All deer harvested must be recorded at the check station, kiosk, or contact Area Biologist.

*To be legal for harvest, antlered bucks must have at least three (3) antler points (1 inch or longer) on at least one main beam.

TURKEY: March 27 - May 2 (daylight until 1:00 p.m.). Gobblers only. All hunters must record their harvest at the check station, kiosk, or notify Area Biologist.

DOVE: State Season (12:00 noon until sunset). Saturdays and Wednesdays only.

RABBIT & SQUIRREL: Sept. 12 – March 7. Hunting allowed Mondays, Wednesdays and Saturdays. No hunting on days of youth, gun, and primitive weapons deer hunts. Fox squirrel season closed during February and March.

QUAIL: Nov. 7 - Feb. 28. Hunting allowed Mondays, Wednesdays, and Saturdays only.

SNIPE: State Season. Hunting allowed Mondays, Wednesdays, and Saturdays only.

WOODCOCK: State Season. Hunting allowed Mondays, Wednesdays, and Saturdays only.

WATERFOWL: State season. (½ hour before sunrise to 12:00 noon). Mondays, Wednesdays and Saturdays.

FERAL SWINE & COYOTE: Open during any other scheduled hunting season on the Dutch Bend Tract using weapons and ammunition approved for those hunts. No dogs allowed. Daylight hours only.

Remainder of Lowndes WMA HUNTERS USE MAP PERMIT FOR ALL HUNTS (Only one map permit required each season, signed map permit must be in possession when hunting) A separate permit will be issued daily on scheduled hunter's choice gun deer hunts from the checking station.

DEER: Youth- Stalk Hunting Hunter's Choice: Nov. 14 - 15. Two deer a day, one unantlered deer and one antlered buck. All deer harvested must be recorded at the check station, kiosk, or notify Area Biologist.

Gun - Stalk Hunting Hunter's Choice: Nov. 21, Nov. 27 - Nov. 28, Dec. 12 - 13, and Dec. 26 - 27. Permits for Hunter's Choice Gun Hunts (including archery) will be issued Daily from the checking station starting at 4:30 am. It is MANDATORY to bring all deer harvested on this hunt to the check station for analysis and data collection. *Antlered buck restrictions apply.

Stalk Hunting Antlered Bucks Only: Dec. 30 – Jan. 3, Jan. 15 - 17, and Jan. 30 - 31. (Jan. 2 Bonus Buck Day, must be validated by WFF personnel at the check station prior to leaving the Area). One antlered buck a day. All deer harvested must be recorded at the check station, kiosk, or notify Area Biologist. *Antlered buck restrictions apply.

Primitive Weapons - Stalk Hunting Hunter's Choice: Nov. 16 - 20 and Nov. 30 – Dec. 5. Two deer a day - one unantlered deer and one antlered buck. **Antlered buck restrictions apply.* All deer harvested must be recorded at the check station, kiosk, or contact Area Biologist.

Archery - Stalk Hunting Antlered Bucks Only Oct. 15 - 24. One antlered buck a day. *Antlered buck restrictions apply.

Stalk Hunting Hunter's Choice: Oct. 25 – Feb. 10. Two deer a day, one unantlered deer and one antlered buck. *Antlered buck restrictions apply. No hunting on days of youth gun deer hunt. All hunters must record their harvest at the check station, kiosk, or contact Area Biologist. Archery hunters must abide by all gun deer hunt regulations when hunting on days of gun deer hunts. Antlered bucks only during buck only gun hunts.

*To be legal for harvest, antlered bucks must have at least three (3) antler points (1 inch or longer) on at least one main beam.

TURKEY: Youth - March 20 (daylight until 1:00 p.m.). Gobblers only. Hunters must sign in each day at a kiosk or check station prior to hunting. All hunters must record their harvest at the check station, kiosk, or notify Area Biologist.

Physically Disabled - March 26 (daylight until 1:00 p.m.). Gobblers only. Hunters must sign in at the kiosk or check station prior to hunting. All hunters must record their harvest at the check station, kiosk, or notify Area Biologist.

Regular - Mar. 27 – May 2 (daylight until 1:00 p.m.). Gobblers only. All hunters must record their harvest at the check station, kiosk or notify Area Biologist.

RABBIT & SQUIRREL: Sept. 12 – March 7. No hunting on days of youth, gun, and primitive weapon deer hunts. Fox squirrel season closed during February and March.

QUAIL: Nov. 7 – Feb. 28. No hunting on days of youth, gun, and primitive weapon deer hunts.

SNIPE: State Season. No hunting on days of youth, gun, and primitive weapon deer hunts.

WOODCOCK: State Season. No hunting on days of youth, gun, and primitive weapon deer hunts.

CROW: Sept. 1 – Feb. 28. No hunting on days of youth, gun, and primitive weapon deer hunts.

- **RACCOON & OPPOSUM:** Sept. 1 Feb. 28 (nighttime hours only).
- BOBCAT, COYOTE, FERAL SWINE & FOX: Open during any other scheduled WMA Hunting Season using weapons and ammunition approved for those hunts. No dogs allowed. Daylight hours only. One fox a day.
- **DOVE:** State seasons (12:00 noon until sunset). Saturdays and Wednesdays only. No hunting on days of scheduled youth, primitive weapons and gun deer hunts.
- WATERFOWL: State seasons (½ hour before sunrise to 12:00 noon). Saturdays, Mondays and Wednesdays only. No hunting on days of youth, gun, and primitive weapon deer hunts.
- FERAL SWINE (Special Season): Sept .1 10 and Feb. 23 March 7.

 Permitted firearms and archery equipment and hunter orange requirements same as for gun deer hunts on the WMA. No buckshot. No dogs allowed. Daylight hours only.
- **FURBEARER TRAPPING (excluding feral swine):** Oct. 31 Feb. 28. Trapping permits must be obtained from Area Biologist. All trappers must wear hunter orange while trapping.

5. MULBERRY FORK WILDLIFE MANAGEMENT AREA (Tuscaloosa and Walker Counties)

- HUNTERS USE MAP PERMITS FOR ALL HUNTS (Only one map permit required each season, signed map permit must be in possession when hunting) A separate permit will be issued daily on scheduled hunter's choice gun deer hunts from the checking station.
- **DEER:** Youth Stalk Hunting Hunter's Choice: Nov. 14 15. One deer a day, either one unantlered deer or one antlered buck.
 - Gun Stalk Hunting Hunter's Choice: Nov. 21 22. One deer a day, either one unantlered deer or one antlered buck. Hunter's Choice Gun Deer Permits (including archery) will be issued daily from the check station starting at 4:30 am. It is MANDATORY to bring all deer harvested on this hunt to the check station for analysis and data collection. *Antlered buck restrictions apply.

Stalk Hunting Antlered Bucks Only: Nov. 23 - 27, Dec. 5 - 11, Dec. 19 - 25, Jan. 2 - 8, Jan. 16 - 22, and Jan. 30 – Feb. 5. One antlered buck a day. All deer harvested must be recorded at the check station, kiosk, or contact Area Biologist. *Antlered buck restrictions.

Primitive Weapons - Stalk Hunting Hunter's Choice: Nov. 16 - 20. One deer a day, either one unantlered deer or one antlered buck. All deer harvested must be recorded at the check station, kiosk, or contact Area Biologist. **Antlered buck restrictions apply.*

Archery - Stalk Hunting Hunter's Choice: Oct. 15 – Feb. 10. One deer a day, either one unantlered deer or one antlered buck. Archery hunters must abide by all gun deer hunt regulations when hunting on days of gun deer hunts. Antlered bucks only during buck only gun hunts. All deer harvested must be recorded at the check station, kiosk, or contact Area Biologist. *Antlered buck restrictions apply.

*To be legal for harvest, antlered bucks must have at least three (3) antler points (1 inch or longer) on at least one main beam.

TURKEY: Youth - March 13 - 14 (Daylight until 1:00 p.m.). Gobblers only. Hunters must record harvest at Check Station, kiosk or contact Area Biologist.

Physically Disabled - March 19 (Daylight until 1:00 p.m.). Gobblers only. Hunters must record harvest at Check Station, kiosk, or contact Area Biologist.

Regular - March 20 - May 2 (Daylight until 1:00 p.m.). Gobblers only. Hunters must record harvest daily at Check Station, kiosk, or contact Area Biologist.

RABBIT & SQUIRREL: Sept. 12 – March 7. No hunting on days of youth, gun, and primitive weapon deer hunts. Fox Squirrel season closed during February and March.

QUAIL: Nov. 7 – Feb. 28. No hunting on days of youth, gun, and primitive weapon deer hunts.

SNIPE: State Season. No hunting on days of youth, gun, and primitive weapon deer hunts.

WOODCOCK: State Season. No hunting on days of youth, gun, and primitive weapon deer hunts.

RACCOON & OPOSSUM: Sept. 1 – Feb. 28 (Nighttime hours only).

DOVE: State season (12:00 noon until sunset). No hunting on days of youth, gun, and primitive weapon deer hunts.

CROW: Sept. 1 – Feb. 28. No hunting on days of youth, gun, and primitive weapon deer hunts.

WATERFOWL: State season (½ hour before sunrise to noon). No hunting on days of youth, gun, and primitive weapon deer hunts.

BOBCAT, COYOTE, FERAL SWINE & FOX: Open during any other scheduled WMA Hunting Season using weapons and ammunition approved for those hunts. No dogs allowed. Daylight hours only. One fox a day.

FERAL SWINE (Special Hunt): Sept. 5 - 7. Permitted firearms and archery equipment and hunter orange requirements same as for gun deer hunts on the WMA. No buckshot. No dogs allowed. Daylight hours only.

FURBEARER TRAPPING (excluding feral swine): Oct. 31 – Feb. 28. Trapping permits must be obtained from Area Biologist. All trappers must wear hunter orange while trapping.

6. OAKMULGEE WILDLIFE MANAGEMENT AREA

(Bibb, Hale, Perry & Tuscaloosa Counties)

HUNTERS USE MAP PERMIT FOR ALL HUNTS (Only one map permit required each season, signed map permit must be in possession when hunting) A separate permit will be issued daily on scheduled hunter's choice gun deer hunts from the checking station.

DEER: Youth - Stalk Hunting Hunter's Choice: Nov. 14 - 15. One deer a day, either one unantlered deer or one antlered buck. Successful hunters must record harvest at check station or kiosk.

Gun - Stalk Hunting Hunter's Choice: Nov. 21 - 22, and Dec. 26 - 27. One deer a day, either one unantlered deer or one antlered buck. Hunter's Choice Gun Hunt Deer Permits (including archery) will be issued daily from the check station starting at 4:30 am. It is MANDATORY to bring all deer harvested on this hunt to the

check station for analysis and data collection. *Antlered buck restrictions apply.

Stalk Hunting Antlered Bucks Only: Nov. 28 - 29, Dec. 16 - 20, and Jan. 8 - 10. All deer harvested must be recorded at the check station, kiosk, or contact Area Biologist. One antlered buck a day. * Antlered buck restrictions apply.

Primitive Weapons - Stalk Hunting Hunter's Choice: Nov. 16 - 20 and Dec. 8 - 13. Two deer a day, one unantlered deer and one antlered buck. All deer harvested must be recorded at the check station, kiosk, or contact Area Biologist. *Antlered buck restrictions apply.

Archery - Stalk Hunting Hunter's Choice: Oct. 15 – Feb. 10. Two deer a day, one unantlered deer and one antlered buck. Archery hunters must abide by all gun deer hunt regulations when hunting on days of gun deer hunts. Antlered bucks only during buck only hunt. All successful hunters must record their harvest at the check station, kiosk, or contact Area Biologist. *Antlered buck restrictions apply.

*To be legal for harvest, antlered bucks must have at least three (3) antler points (1 inch or longer) on at least one main beam.

TURKEY: Youth – March 20 (Daylight until 1:00 p.m.). Gobblers only. Hunters must record harvest at Check Station, kiosk or contact Area Biologist.

Physically Disabled – March 26 (Daylight until 1:00 p.m.). Gobblers only. Hunters must record harvest at Check Station, kiosk, or contact Area Biologist.

Regular – March 27 – May 2 (Daylight until 1:00 p.m.). Gobblers only. Hunters must record harvest at Check Station, kiosk, or contact Area Biologist.

RABBIT & SQUIRREL: Sept. 12 – March 7. No hunting on days of youth, gun, and primitive weapon deer hunts. Fox Squirrel season closed during February and March.

QUAIL: Nov. 7–Feb. 28. No hunting on days of youth, gun, and primitive weapon deer hunts.

SNIPE: State Season. No hunting on days of youth, gun, and primitive weapon deer hunts.

WOODCOCK: State Season. No hunting on days of youth, gun, and primitive weapon deer hunts.

RACCOON & OPOSSUM: Sept. 1 – Feb. 28 (Nighttime Hours Only).

DOVE: State season (12:00 noon until sunset). No hunting on days of youth, gun, and primitive weapon deer hunts.

BOBCAT, COYOTE, FERAL SWINE & FOX: Open during any other scheduled WMA Hunting Season using weapons and ammunition approved for those hunts. No dogs allowed. Daylight hours only. One fox a day.

CROW: Sept. 1 – Feb. 28. No hunting on days of youth, gun, and primitive weapon deer hunts.

WATERFOWL: State season. No hunting on days of youth, gun, and primitive weapon deer hunts.

FERAL SWINE (Special Hunt): Sept. 1 - 10. Permitted firearms and bow and arrow and hunter orange requirements same as for gun deer hunts on the WMA. No dogs allowed. Daylight hours only. Successful

hunters must record harvest at Check Station, kiosk, or contact Area Biologist.

FURBEARER TRAPPING (excluding feral swine): Oct. 31 – Feb. 28. Trapping permits must be obtained from Area Biologist. All trappers must wear hunter orange while trapping.

(d) District IV 2020 – 2021 Wildlife Management Area Seasons and Bag Limits (Southeast Alabama)

1. BARBOUR WILDLIFE MANAGEMENT AREA

(Barbour & Bullock Counties)

DEER:

Zones A & B Youth - Stalk Hunting Hunter's Choice: Nov. 14. Two deer a day - one unantlered deer and one antlered buck.

Gun - Stalk Hunting Hunter's Choice: Nov. 21 - 22 and Jan. 7 – 9. Two deer a day, one unantlered deer and one antlered buck. **Antlered buck restrictions apply.*

Stalk Hunting Antlered Bucks Only: Jan. 21 - 23 and Feb. 4 - 7. (Feb. 6 Bonus Buck Day must be validated by WFF personnel.) One antlered buck a day. *Antlered buck restrictions apply.

Primitive Weapons - Stalk Hunting Hunter's Choice: Nov. 16 - 20. Two deer a day, one unantlered deer and one antlered buck. **Antlered buck restrictions apply.*

Archery - Stalk Hunting Antlered Bucks Only. Oct. 15 - 24. One antlered buck a day. **Antlered buck restrictions apply*.

Stalk Hunting Hunter's Choice (except spotted fawns): Oct. 25 – Feb. 10. Two deer a day, one unantlered deer and one antlered buck. *Antlered buck restrictions apply. Archery hunting is permitted in zone closed to gun deer hunting. Archery hunters must obtain deer permit on days of gun hunts if hunting in zone open to gun hunt and abide by all gun deer hunt regulations. No archery hunting on day(s) of Youth Deer Hunt.

Zone A Gun - Stalk Hunting Hunter's Choice: Nov. 30 – Dec. 6 and Dec. 14 - 20. Two deer a day, one unantlered deer and one antlered buck. *Antlered buck restrictions apply. Small game hunting is permitted in zone closed to gun deer hunting.

Zone B Gun - Stalk Hunting Hunter's Choice: Dec. 7 - 13 and Dec. 21 - 27. Two deer a day, one unantlered deer and one antlered buck. **Antlered buck restrictions apply.* Small game hunting is permitted in zone closed to gun deer hunting.

*To be legal for harvest, antlered bucks must have at least three (3) antler points (1 inch or longer) on at least one main beam.

TURKEY: Youth - March 13 - 14 (daylight until 1:00 p.m.). Gobblers only. All hunters must record their harvest at the check station.

Physically Disabled - March 26 (daylight until 1:00 p.m.).

Gobblers only. All hunters must record their harvest at the check station.

Regular - March 27 – May 2 (daylight until 1:00 p.m.). Gobblers only. All hunters must record their harvest at the check station.

DOVE: State seasons (opening day - 12:00 noon to sunset; remainder of season - ½ hour before sunrise to sunset). Saturdays and Wednesdays only. No hunting on days of youth, gun, and primitive weapons deer hunts.

QUAIL: Nov. 7 – Feb. 28. No hunting on days of youth, gun, and primitive weapons deer hunts.

- RABBIT & SQUIRREL: Sept. 12 Feb. 28. No hunting on days of youth, gun, and primitive weapons deer hunts. Fox squirrel season closed during February and March.
- RACCOON, OPOSSUM & FOX: Sept. 12 Feb. 28 (nighttime hours only). No hunting on nights preceding or nights of youth, gun, and primitive weapons deer hunts. Fox hunting: Dogs only, no weapons.
- BOBCAT, COYOTE, FERAL SWINE & FOX: Open during any other scheduled WMA Hunting Season using weapons and ammunition approved for those hunts. No dogs allowed. Daylight hours only. One fox a day.

CROW: Sept. 12 – Feb. 28. No hunting on days of gun and primitive weapons deer hunts.

SNIPE: State Season. No hunting on days of youth, gun, and primitive weapons deer hunts.

WOODCOCK: State Season. No hunting on days of gun and primitive weapons deer hunts.

WATERFOWL: State seasons. No hunting on days of gun and primitive weapons deer hunts.

FURBEARER TRAPPING (excluding feral swine): Oct. 31 – Feb. 28.

Trapping permits must be obtained from Area Biologist. All trappers must wear hunter orange while trapping on days of gun deer hunts.

2. BLUE SPRING WILDLIFE MANAGEMENT AREA (Covington County)

DEER: Youth - Stalk Hunting Hunter's Choice: Nov. 14. Two deer a day, one unantlered deer and one antlered buck.

Gun - Stalk Hunting Hunter's Choice: Nov. 21 and Nov. 27 - 28. Two deer a day, one unantlered deer and one antlered buck. **Antlered buck restrictions apply.*

Stalk Hunting Antlered Bucks Only: Dec. 26 - 27, Jan. 8 - 9, Jan. 22 - 24 and Feb. 4 - 7. One antlered buck a day. **Antlered buck restrictions apply.*

Dog - Dog Hunting Antlered Bucks Only: Dec. 4 - 5 and Dec. 18 - 19. One antlered buck a day. **Antlered buck restrictions apply.*

Primitive Weapons - Stalk Hunting Hunter's Choice: Nov. 16 - 20. Two deer a day, one unantlered deer and one antlered buck. **Antlered buck restrictions apply.*

Archery - Stalk Hunting Antlered Bucks Only. Oct. 15 - 24. One antlered buck a day. **Antlered buck restrictions apply.*

Stalk Hunting Hunter's Choice: Oct. 25 – Feb. 10. Two deer a day, one unantlered deer and one antlered buck. No hunting on days of dog deer hunts. Archery hunters must obtain deer permit on days of

gun hunts and abide by all gun deer hunt regulations. *Antlered buck restrictions apply.

*To be legal for harvest, antlered bucks must have at least three (3) antler points (1 inch or longer) on at least one main beam.

TURKEY: Youth - March 13 (daylight until 1 pm). Gobblers only. All hunters must record their harvest at the check station.

Physically Disabled- March 19 (daylight until 1 pm). Gobblers only. All hunters must record their harvest at the check station.

Regular - March 20 – May 2 (daylight until 1pm). Gobblers only. All hunters must record their harvest at the check station.

DOVE: State seasons (12:00 noon to sunset). Saturdays and Wednesdays only. No hunting on days of youth, gun, dog, and primitive weapons deer hunts.

QUAIL: Nov. 7 – Feb. 28. No hunting on days of youth, gun, dog, and primitive weapons deer hunts.

RABBIT & SQUIRREL: Sept. 12 – March 7. No hunting on days of youth, gun, dog, and primitive weapons deer hunts. Fox squirrel season closed during February and March.

RACCOON & OPOSSUM: Sept.12 – Feb. 28 (nighttime hours only). No hunting on nights preceding or nights of youth, gun, dog, and primitive weapons deer hunts.

BOBCAT, COYOTE, FERAL SWINE & FOX: Open during any other scheduled WMA Hunting Season using weapons and ammunition approved for those hunts. No dogs allowed. Daylight hours only. One fox a day.

FOX: Sep. 1 – Oct. 14 (daylight hunting permitted). Dogs only, no weapons.

Oct. 15 – Feb. 28 (nighttime hours only). No hunting on nights preceding or nights of youth, gun, dog, and primitive weapons deer hunts.

CROW: Sep. 12 – Feb. 28. No hunting on days of gun and primitive weapons deer hunts.

SNIPE: State Season. No hunting on days of youth, gun, dog, and primitive weapons deer hunts.

WOODCOCK: State Season. No hunting on days of gun, dog, and primitive weapons deer hunts.

WATERFOWL: State seasons. No hunting on days of gun, dog, and primitive weapons deer hunts. No hunting permitted on Open, Buck, Ditch, and Blue Ponds.

FURBEARER TRAPPING: Oct. 31 – Feb. 28 (Excluding Dec. 13-14 and Dec. 27-28). Trapping permits must be obtained from Area Biologist. All trappers must wear hunter orange while trapping on days of gun deer hunts.

3. BOGGY HOLLOW WILDLIFE MANAGEMENT AREA (Covington County)

DAILY PERMIT REQUIRED FOR ALL DEER, TURKEY AND SMALL GAME HUNTING. Hunters must obtain a daily permit for each hunt day at kiosk self-service box.

DEER: Youth - Stalk Hunting Hunter's Choice: Nov. 14. Two deer a day, one unantlered deer and one antlered buck.

Archery - Stalk Hunting Antlered Bucks Only: Oct. 15 - 24. Hunting allowed only on Sundays, Mondays, and Tuesdays of State season. One antlered buck a day.

Stalk Hunting Hunter's Choice: Oct. 25 – Feb. 10. Hunting allowed only on Sundays, Mondays, and Tuesdays of State season. Two deer a day, one unantlered deer and one antlered buck.

Primitive Weapons - Special Early- Stalk Hunting Hunter's Choice: Nov. 7 - 13. Two deer a day, one unantlered deer and one antlered buck.

TURKEY: Youth - March 13 (daylight until 1 pm). Gobblers only. All hunters must record their harvest at the check station.

Physically Disabled- March 19 (daylight until 1 pm). Gobblers only. All hunters must record their harvest at the check station.

Regular- March 20 – May 2 (daylight until 1 pm). Gobblers only. All successful hunters must record their harvest at the check station.

RABBIT & SQUIRREL: Sept. 12 - Mar. 7. Hunting only on Thursdays and Fridays of State Season. Fox squirrel season closed during February and March.

RACCOON & OPOSSUM: Sept. 12 – Feb. 28. Nighttime hunting only except on Wednesdays, Saturdays, and Youth Deer hunt day.

WOODCOCK: State Season. Hunting only on Wednesdays and Saturdays of state season.

QUAIL: Nov. 14 – Feb. 14. Hunting only on Wednesdays and Saturdays of state season. 4 Quail a person a day.

FURBEARER TRAPPING: Feb. 15 – Feb. 28. Trapping permits must be obtained from Area Biologist.

4. GENEVA STATE FOREST WILDLIFE MANAGEMENT AREA (Covington and Geneva Counties)

DEER: Youth - Stalk Hunting Hunter's Choice: Nov. 14. Two deer a day, one unantlered deer and one antlered buck.

Gun - Stalk Hunting Hunter's Choice: Nov. 24 - 28, Dec. 15 - 19 and Dec. 29 – Jan. 2. Two deer a day, one unantlered deer and one antlered buck. **Antlered buck restrictions apply*.

Stalk Hunting Antlered Bucks Only: Jan. 13 - 17 and Feb. 1 - 10 (Feb. 6 Bonus Buck Day, must be validated by WFF personnel). One antlered buck a day. *Antlered buck restrictions apply.

Dog - Dog Hunting Antlered Bucks Only: Dec. 11 - 12. One antlered buck a day. By Limited quota permit only. Dogs must be approved by DCNR personnel. **Antlered buck restrictions apply*.

Primitive Weapons - Stalk Hunting Hunter's Choice: Nov. 16 - 20. Two deer a day, one unantlered deer and one antlered buck. **Antlered buck restrictions apply.*

Archery - Stalk Hunting Antlered Bucks Only: Oct. 15 - 24. One antlered buck a day. **Antlered buck restrictions apply.*

Stalk Hunting Hunter's Choice (except spotted fawns): Oct. 25 – Feb. 10. Two deer a day, one unantlered deer and one antlered buck. No hunting on days of dog deer hunts. Archery hunters must obtain deer permit on days of gun hunts and abide by all gun deer hunt regulations. *Antlered buck restrictions apply.

*To be legal for harvest, antlered bucks must have at least three (3) antler points (1 inch or longer) on at least one main beam.

TURKEY: Youth - March 13 (daylight until 1:00p.m.). Gobblers only. All hunters must record their harvest at the check station.

Physically Disabled - March 19 (daylight until 1:00p.m.). Gobblers only. All hunters must record their harvest at the check station.

Regular - March 20 – May 2 (daylight until 1:00p.m.). Gobblers only. All hunters must record their harvest at the check station.

DOVE: State seasons (12:00 noon to sunset). Saturdays and Wednesdays only. No hunting on days of youth, gun, dog, and primitive weapons deer hunts.

QUAIL: Nov. 7 – Feb. 28. No hunting on days of youth, gun, dog, and primitive weapons deer hunts.

RABBIT & SQUIRREL: Sept.12 – March 7. No hunting on days of youth, gun, dog, and primitive weapons deer hunts. Fox squirrel season closed during February and March.

RACCOON, OPOSSUM & FOX: Sept. 12 – Feb. 28 (nighttime hours only). No hunting on nights preceding or nights of youth, gun and primitive weapons deer hunts. Fox hunting - dogs only, no weapons.

COYOTE, BOBCAT & FOX: Open during any other scheduled WMA Hunting Season using weapons and ammunition approved for those hunts. No dogs allowed. Daylight hours only. One fox a day.

SNIPE: State Season. No hunting on days of youth, gun, dog, and primitive weapons deer hunts.

WOODCOCK: State Season. No hunting on days of gun deer hunts.

CROW: Sept. 12 – Feb. 28. No hunting on days of gun and primitive weapons deer hunts.

WATERFOWL: State seasons. No hunting on days of youth, gun, dog, and primitive weapons deer hunts.

FURBEARER TRAPPING (excluding feral swine): Oct. 31 – Feb. 28 (Excluding Dec. 4 - 5). Trapping permits must be obtained from Area Biologist. All trappers must wear hunter orange while trapping on days of gun deer hunts.

5. GOTHARD-AWF YATES LAKE WILDLIFE MANAGEMENT AREA (Elmore County)

DEER:

Zones A & B Youth - Stalk Hunting Hunter's Choice: Nov. 14 - 15. One deer a day, either one unantlered deer or one antlered buck.

Gun - Stalk Hunting Antlered Bucks Only: Nov. 21 - 22, and Jan. 21 - 31.

Primitive Weapons - Stalk Hunting Hunter's Choice: Nov. 16 - 20. One deer a day, either one unantlered deer or one antlered buck

Archery - Stalk Hunting Hunter's Choice: Oct. 15 - Feb. 10. One deer a day, either one unantlered deer or one antlered buck. Archery hunting is permitted in zones that are not open for gun deer hunting.

Zones A Gun - Stalk Hunting Antlered Bucks Only: Nov. 27 - 29, Dec. 11 - 13, Dec. 26 - 30, and Jan. 7 - 10. One antlered buck a day.

Zones B Gun - Stalk Hunting Antlered Bucks Only: Dec. 4 - 6, Dec. 20-24, Dec. 31 – Jan. 3, and Jan. 14 - 17. One antlered buck a day.

Zones A & B

TURKEY: Youth - March 13 - 14 (until 1:00 pm). Gobblers only.

Physically Disabled - March 19 (until 1:00 pm). Gobblers only.

Regular - March 20 – May 2 (until 1:00 pm). Gobblers only.

- **RABBIT & SQUIRREL**: Sept. 12 March 7. (except on days of youth and primitive weapons deer hunts). Small game hunting is permitted in zone not open for gun deer hunting.
- RACCOON, OPOSSUM & FOX: Sept. 12 Feb. 28 (nighttime hours only). No hunting on nights preceding or nights of youth, gun and primitive weapons deer hunts. Fox hunting: Dogs only, no weapons.
- QUAIL: Nov. 7 Feb. 28. (except on days of youth and primitive weapons deer hunts). Small game hunting is permitted in zone not open for gun deer hunting.
- **WOODCOCK:** State Season. (except on days of youth and primitive weapons deer hunts). Small game hunting is permitted in zone not open for gun deer hunting.
- **CROW**: Sept. 1 March 7. No hunting on days of youth, gun, and primitive weapons deer hunts.
- **WATERFOWL**: State seasons. No hunting on days of youth, gun, dog, and primitive weapons deer hunts. Small game hunting is permitted in zones that are not open for gun deer hunting.
- **FERAL SWINE & COYOTE**: Open during any other legal WMA hunting season using weapons and ammunition approved for those WMA hunts (No Dogs Allowed; Daylight hours only).
- FURBEARER TRAPPING (Excluding Feral Swine): Oct. 31 Feb. 28.

 Trapping permits must be obtained from District IV office. All trappers must wear hunter orange while trapping on days of gun deer hunts.

(e) District V 2020-2021 Wildlife Management Area Seasons and Bag Limits (Southwest Alabama)

1. GRAND BAY SAVANNA COMMUNITY HUNTING AREA (Mobile County)

DEER: Gun - Stalk Hunting Antlered Bucks Only: Nov. 21 - Feb. 10 Thursdays, Fridays, Saturdays, and Sundays only. One antlered buck a day. Shotguns with slugs and primitive weapons only. No dogs allowed.

Archery - Stalk Hunting Antlered Bucks Only: Oct. 15 - 24. One antlered buck a day.

Stalk Hunting Hunter's Choice: Oct. 25– Feb. 10. One deer a day, either one unantlered deer or one antlered buck.

DOVE: State seasons.

RABBIT & SQUIRREL: Sept. 12 – March 7. Fox squirrel season closed during February and March.

RACCOON, FOX & OPOSSUM: Sept. 1 – Feb. 28 (nighttime hours only). Fox hunting: Dogs only, no weapons.

FERAL SWINE, COYOTE, BOBCAT & FOX: Open during any other scheduled WMA Hunting Season using weapons and ammunition approved for those hunts. No dogs allowed. Daylight hours only. One fox a day.

SNIPE: State Season.
WOODCOCK: State Season.
CROW: Sept. 1 – Feb. 28.
RAIL: State Season.
WATERFOWL: State Season.

FURBEARER TRAPPING (Excluding Feral Swine): Oct. 31 – Feb. 28.

Trapping permits must be obtained from Area Biologist. All trappers must wear hunter orange while trapping on days of gun deer hunts.

2. MOBILE-TENSAW DELTA AND W. L. HOLLAND WILDLIFE MANAGEMENT AREA (Baldwin and Mobile Counties)

Jacinto Port Tract:

DEER: Archery- Stalk Hunting Antlered Bucks Only: Oct. 15 - 24. One antlered buck a day.

Stalk Hunting Hunter's Choice: Oct. 25 – Feb. 10. One deer a day, either one unantlered deer or one antlered buck.

RABBIT & SQUIRREL: Sept. 12 – Oct. 11 and Feb. 9 – March 7. Fox Squirrel season closed during February and March.

TURKEY: Youth- March 13 (Daylight until 1:00 p.m.). Gobblers only.

Physically, Disabled, March 19 (Daylight until 1:00 p.m.)

Physically Disabled- March 19 (Daylight until 1:00 p.m.). Gobblers only.

Regular- March $20 - \text{May}\ 2$ (Daylight until 1:00 p.m.). Gobblers only.

FERAL SWINE & COYOTE: Open during any other scheduled WMA Hunting Season on the Jacinto Port Tract using weapons and ammunition approved for those hunts. No dogs allowed.

Daylight hours only. No centerfire rifles allowed on the Jacinto Port Tract.

(Remainder of Mobile-Tensaw Delta and W. L. Holland Wildlife Management Areas Including Tom Roush Tract):

DEER: Gun - Stalk Hunting Antlered Bucks Only: Thursdays, Fridays,

Saturdays, and Sundays of the State Gun Deer Season Nov. 21 – Feb. 10. One antlered buck a day. No dogs allowed.

Archery - Stalk Hunting Antlered Bucks Only Oct. 15 - 24. One antlered buck a day.

Stalk Hunting Hunter's Choice: Oct. 25 – Feb. 10. One deer a day, either one unantlered deer or one antlered buck.

TURKEY: Youth - March 13 (Daylight until 1:00 p.m.). Gobblers only.

Physically Disabled - March 19 (Daylight until 1:00 p.m.). Gobblers only.

Regular - March $20-May\,2$ (Daylight until 1:00 p.m.). Gobblers only.

WATERFOWL: State Season (½ hour before sunrise to 1:00 p.m.), (Further restrictions apply for the Mobile-Tensaw Delta Waterfowl Management Zone within the WMA, see Alabama Waterfowl Hunting Guide).

RABBIT & SQUIRREL: Sept. 12 – March 7. Fox Squirrel season closed during February & March.

DOVE: State Season.

SNIPE: State Season.

WOODCOCK: State Season.

CROW: Sept. 1 - Feb. 28.

RAIL: State Season.

RACCOON, FOX & OPOSSUM: Sept. 1 – Feb. 28 (Nighttime hours only). Fox hunting: Dogs only, no weapons.

BOBCAT, COYOTE, FERAL SWINE & FOX: Open during any other scheduled WMA Hunting Season using weapons and ammunition approved for those species (excluding buckshot). No dogs allowed. Daylight hours only. One fox a day.

FERAL SWINE (Special Season): Sept. 1-10. Dog hunting allowed. Daylight hours only.

FURBEARER TRAPPING (excluding feral swine): Oct. 31 – Feb. 28.

Trapping permits must be obtained from Area Biologist. All trappers must wear hunter orange while trapping on days of gun deer hunts.

3. PERDIDO RIVER WILDLIFE MANAGEMENT AREA (Baldwin County)

DEER: Youth - Stalk Hunting Hunter's Choice: Nov. 14. Two deer a day, one unantlered deer and one antlered buck.

Gun - Stalk Hunting Hunter's Choice: Nov. 21 and Nov. 27 - 28. Two deer a day, one unantlered deer and one antlered buck. A predetermined percentage of the permits issued will be Hunter's Choice permits.

Stalk Hunting Antlered Bucks Only: Dec. 11 - 13, Jan. 1 - 3, Jan. 15 - 17, and Jan. 29 - 31 (Jan. 30 Bonus buck day, must be validated by WFF personnel). One antlered buck a day. [During the Nov. 21, Jan. 15 - 17 and Jan. 29 - 31 deer hunts, all hunters (including archery) shall be issued a hunting permit at the check station prior to hunting each day, Possession of a signed map permit applies to all other hunts].

Primitive Weapons - Stalk Hunting Hunter's Choice: Nov. 16 - 20 and Dec. 14 - 18. Two deer a day, one unantlered deer and one antlered buck.

Archery - Stalk Hunting Antlered Bucks Only Oct. 15 - 24. One antlered buck a day.

Stalk Hunting Hunter's Choice: Oct. 25 - Feb. 10. Two deer a day, one unantlered deer and one antlered buck. Antlered bucks only on antlered bucks only gun hunts.

TURKEY: Youth - March 20 (Daylight until 1:00 p.m.). Gobblers only. Physically Disabled - March 26 (Daylight until 1:00 p.m.). Gobblers only.

Regular - March 27 - May 2 (Daylight until 1:00 p.m.). Gobblers only.

- **RABBIT & SQUIRREL:** Sept. 12 March 7. No hunting on days of youth, gun, and primitive weapons deer hunts. Fox Squirrel season closed during February and March.
- **QUAIL:** Nov. 7 Feb. 28. No hunting on days of youth, gun and primitive weapons deer hunts.
- RACCOON, FOX & OPOSSUM: Sept. 1 Feb. 28 (Nighttime hours only).

 No hunting on nights preceding or nights of all youth, gun, and primitive weapons hunts. Fox hunting: Dogs only, no weapons.
- **DOVE**: State Season (Thursdays and Saturdays only; Noon until sunset). No hunting on days of youth, gun, and primitive weapons deer hunts.
- **WATERFOWL:** State Season. No hunting on days of gun and muzzleloader deer hunts.
- SNIPE: State Season. No hunting on days of youth, gun, and primitive weapons deer hunts.
- **WOODCOCK**: State Season. No hunting on days of gun and primitive weapons deer hunts.
- **CROW**: Sept. 1 Feb. 28. No hunting on days of scheduled youth, gun, and primitive weapons deer hunts.
- BOBCAT, COYOTE, FERAL SWINE & FOX: Open during any other scheduled WMA Hunting Season using weapons and ammunition approved for those hunts. No dogs allowed. Daylight hours only. One fox a day.
- FURBEARER TRAPPING (excluding feral swine): Oct. 31 Feb. 28. Trapping permits must be obtained from Area Biologist. All trappers must wear hunter orange while trapping on days of gun deer hunts.

4. UPPER DELTA WILDLIFE MANAGEMENT AREA

(Baldwin & Mobile Counties)

DEER:

Zones A & B: Youth - Stalk Hunting Hunter's Choice: Nov. 14. One deer a day, either one unantlered deer or one antlered buck.

Gun - Stalk Hunting Antlered Bucks Only: Nov. 21. One antlered buck a day.

Stalk Hunting Hunter's Choice: Dec.11 - 12. One deer a day, either one unantlered deer or one antlered buck.

Dog - Dog Hunting Antlered Bucks Only: Dec. 4 - 5 and Dec. 18 - 19. One antlered buck a day. Dog deer hunts shall start no earlier than 7:00 a.m.

Primitive Weapons - Stalk Hunting Hunter's Choice: Jan. 15 - 17. One deer a day, either one unantlered deer or one antlered buck.

Archery - Stalk Hunting Antlered Bucks Only: Oct. 15 - 24. Stalk Hunting Hunter's Choice: Oct. 25 - Feb. 10. Two deer a day, one unantlered deer and one antlered buck. Antlered bucks only on antlered bucks only gun hunts. No archery hunting on Nov. 16 Youth Deer Hunt.

Zone A: Gun - Stalk Hunting Antlered Bucks Only: Jan. 1 - 3 and Jan. 29 - Jan. 31. One antlered buck a day.

Zone B: Gun - Stalk Hunting Antlered Bucks Only: Jan. 4 - 10 and Jan. 22 - 24. One antlered buck a day.

Dog - Dog Hunting Antlered Bucks Only: Nov. 23 - 28. One antlered buck a day. Dog deer hunts shall start no earlier than 7:00 a.m.

Zones A & B:

TURKEY: Youth - March 13 (Daylight until 1:00 p.m.). Gobblers only.

Physically Disabled - March 19 (Daylight until 1:00 p.m.).

Gobblers only.

Regular - March 20 – May 2 (Daylight until 1:00 p.m.). Gobblers only.

WATERFOWL: Zone A - State Season (1/2 hour before sunrise to 1:00 pm). No hunting on days of youth, gun, dog and primitive weapons deer hunts.

Zone B - State Season (1/2 hour before sunrise to 1:00 p.m.).

DOVE: State Season (Saturdays only). No hunting on days of youth, gun, dog, and primitive weapons deer hunts.

RABBIT & SQUIRREL: Sept. 12 - March 7. No hunting on days of youth, gun, dog, and primitive weapons deer hunts. Fox Squirrel season closed during February.

SNIPE: State Season. No hunting days of youth, gun, dog, and primitive weapons deer hunts.

WOODCOCK: State Season. No hunting on days of youth, gun, dog and primitive weapons deer hunts.

CROW: Sept. 1 – Feb. 28. No hunting on days of youth, gun and primitive weapons deer hunts.

FOX, RACCOON & OPOSSUM- Sept. 1- Feb. 28 (Nighttime hours only). No hunting on nights preceding or nights of youth, gun, dog and primitive weapons deer hunts. Fox hunting: Dogs only, no weapons.

- BOBCAT, COYOTE, FERAL SWINE & FOX: Open during any other scheduled WMA Hunting Season using weapons and ammunition approved for those hunts. No dogs allowed. Daylight hours only. One fox a day.
- FURBEARER TRAPPING (excluding feral swine): Oct. 31 Feb. 28.

 Trapping permits must be obtained from Area Biologist. All trappers must wear hunter's orange while trapping on days of gun deer hunts.

(2) 2020-2021 Special Opportunity Area Hunting Seasons

- (a) District II 2020-2021 Special Opportunity Hunting Area Seasons and Bag Limits (Northeast Alabama)
- 1. CROW CREEK SPECIAL OPPORTUNITY HUNTING AREA (Jackson County)
- **DEER:** Archery Stalk Hunting Hunter's Choice: Oct. 16 18, Oct. 30 Nov. 1 and Nov.6 8. One antlered buck and 2 antlerless deer for each hunter during the 3-day hunt. By limited quota permit only for the properly licensed hunter permit holder. The permit holder may have one properly licensed hunting guest on that specific hunt date and in specified unit.
- WATERFOWL: Dec. 12 13, Dec. 19 20, Dec. 26 27, Jan. 2 3, Jan. 9 10, Jan. 16 17, Jan. 23 24 and Jan. 30 31. By limited quota permit only for the properly licensed hunter. The permit holder may have four properly licensed hunting guests on that specified hunt date and in specified hunt unit. Hunters are required to remain in their assigned hunt unit on their specified hunt date. Permit and specified hunt unit to be determined through random draw. All state shooting times and bag limits apply.
- WATERFOWL (Youth): Feb. 13. By limited quota permit only for youth hunter permit holder and up to three youth hunting guests. The group must be supervised by at least one properly licensed adult, 21 years of age or older or the parent of the youth hunter. Hunters are required to remain in their assigned hunt unit on their specified hunt date. Only youth are allowed to hunt. Permit and specified hunt zone to be determined through random draw. All state shooting times, and bag limits apply.
- BOBCAT, COYOTE, FERAL SWINE & FOX: Open during any scheduled Special Opportunity Hunting Season using weapons and ammunition approved for those hunts. No dogs allowed. Daylight hours only. Limited to those limited quota permit holders for the specified permit days and units.
- (b) District III 2020-2021 Special Opportunity Hunting Area Seasons and Bag Limits (Central-West Central Alabama)
- 1. CEDAR CREEK SPECIAL OPPORTUNITY HUNTING AREA (Dallas County)

DEER: Archery - Stalk Hunting Hunter's Choice: Oct. 15 - 18, Oct. 22 - 25, and Oct. 29 - Nov. 1. One antlered buck and 3 antlerless deer

for each hunter during the 4-day hunt. *Antlered buck restrictions apply. By limited quota permit only for the properly licensed hunter. The permit holder may have one properly licensed hunting guest on that specified hunt date and in specified hunt unit. Permit and specified hunt unit to be determined through random draw.

Gun - Stalk Hunting Anterless Deer Only: Nov. 5 - 8. Four antlerless deer for each hunter during the 4-day hunt. By limited quota permit only for the properly licensed hunter. The permit holder may have one properly licensed hunting guest on that specified hunt date and in specified hunt unit. Permit and specified hunt unit to be determined through random draw.

Stalk Hunting Hunter's Choice: Dec. 3 - 6, Dec. 17 - 20, Dec. 31 – Jan. 3, Jan. 21 - 24, and Feb. 4 - 7. One antlered buck and 3 antlerless deer for each hunter during the 4-day hunt. *Antlered buck restrictions apply. By limited quota permit only for the properly licensed hunter. The permit holder may have one properly licensed hunting guest on that specified hunt date and in specified hunt unit. Permit and specified hunt unit to be determined through random draw.

Primitive Weapons - Stalk Hunting Hunter's Choice: Nov. 17-20. One antlered buck and 3 antlerless deer for each hunter during 4-day hunt. **Antlered buck restrictions apply.* By limited quota permit only for the properly licensed hunter. The permit holder may have one properly licensed hunting guest on that specified hunt date and in specified hunt unit. Permit and specified hunt unit to be determined through random draw.

*To be legal for harvest, antlered bucks must have:

- Main beam spread width of 16" (outside the ears) or 18" main beam (3x length of the ear).
- Hunters are required to record data of harvest date, sex, lactation presence, weight, and antler measurements at kiosk. Hunters must also extract the extract jawbone and leave it at the kiosk.
- Hunters are required to email pictures of their harvest to the district biologist.
- TURKEY: April 2 4, April 9 11, April 16 18, April 23 25 and April 30 May 2. One gobbler for each hunter during the 3-day hunt. By limited quota permit only for the properly licensed hunter. The permit holder may have one properly licensed hunting guest on that specified hunt date and in specified hunt unit. Permit and specified hunt unit to be determined through random draw.
- RABBIT & SQUIRREL: Feb. 13 14, Feb. 20 21 and Feb. 27 28. By limited quota permit only for the properly licensed hunter. The permit holder may have three properly licensed hunting guests on that specified hunt date and in specified hunt unit. Permit and specified hunt unit to be determined through random draw.
- BOBCAT, COYOTE, FERAL SWINE & FOX: Open during any scheduled Special Opportunity Hunting Season using weapons and ammunition approved for those hunts. No dogs allowed. Daylight hours only. Limited to those limited quota permit holders for the specified permit days and units.

2. PORTLAND LANDING SPECIAL OPPORTUNITY HUNTING AREA (Dallas County)

DEER: Archery - Stalk Hunting Hunter's Choice: Oct. 15 - 18, Oct.

22 - 25, Oct. 29 - Nov. 1. One antlered buck and 3 antlerless deer for each hunter during the 4-day hunt. *Antlered buck restrictions apply. By limited quota permit only for the properly licensed hunter. The permit holder may have one properly licensed hunting guest on that specified hunt date and in specified hunt unit. Permit and specified hunt unit to be determined through random draw.

Gun - Stalk Hunting Antlerless Deer Only: Nov. 5 - 8. Four antlerless deer for each hunter during the 4-day hunt. By limited quota permit only for the properly licensed hunter. The permit holder may have one properly licensed hunting guest on that specified hunt date and in specified hunt unit. Permit and specified hunt unit to be determined through random draw.

Stalk Hunting Hunter's Choice: Dec. 3 - 6, Dec. 17 - 20, Dec. 31 – Jan. 3, Jan. 21 - 24, and Feb. 4 - 7. One antlered buck and 3 antlerless deer for each hunter during the 4-day hunt. *Antlered buck restrictions apply. By limited quota permit only for the properly licensed hunter. The permit holder may have one properly licensed guest on that specified hunt date and in specified hunt unit. Permit and specified hunt unit to be determined through random draw.

Primitive Weapons - Stalk Hunting Hunter's Choice: Nov. 17 - 20. One antlered buck and 3 antlerless deer for each hunter during the 4-day hunt. **Antlered buck restrictions apply*. By limited quota permit only for the properly licensed hunter. The permit holder may have one properly licensed hunting guest on that specified hunt date and in specified hunt unit. Permit and specified hunt unit to be determined through random draw.

*To be legal for harvest, antlered bucks must have:

- Main beam spread width of 16" (outside the ears) or 18" main beam (3x length of the ear).
- Hunters are required to record data of harvest date, sex, lactation
 presence, weight, and antler measurements at kiosk. Hunters must
 also extract the extract jawbone and leave it at the kiosk.
- Hunters are required to email pictures of their harvest to the district biologist.

DOVE: Sept. 5. By limited quota permit only for the properly licensed hunter. The permit holder may have one properly licensed hunting guest on that specified hunt date. 12 noon until sunset.

TURKEY: April 2 - 4, April 9 - 11, Apr. 16 - 18, Apr. 23 - 25 and April 30 - May 2. One gobbler for each hunter during the 3-day hunt. By limited quota permit only for the properly licensed hunter. The permit holder may have one properly licensed hunting guest on that specified hunt date and in specified hunt unit. Permit and specified hunt unit to be determined through random draw.

RABBIT & SQUIRREL: Feb. 13 - 14, Feb. 20 - 21 and Feb. 27 - 28. By limited quota permit only for the properly licensed hunter. The permit holder may have three properly licensed hunting guests on that specified hunt date and in specified hunt unit. Permit and specified hunt unit to be determined through random draw.

BOBCAT, COYOTE, FERAL SWINE & FOX: Open during any scheduled Special Opportunity Hunting Season using weapons and ammunition approved for those hunts. No dogs allowed. Daylight hours only. Limited to those limited quota permit holders for the specified permit days and units.

(c) District IV 2020-2021 Special Opportunity Hunting Area Seasons and Bag Limits (Central East Central, Southeast Alabama)

1. UCHEE CREEK SPECIAL OPPORTUNITY HUNTING AREA (Russell County)

DEER: Archery - Stalk Hunting Hunter's Choice: Oct. 15 - 18, Oct. 22 - 25, Oct. 29 - Nov. 1. One antlered buck and 3 antlerless deer for each hunter during the 4-day hunt. *Antlered buck restrictions apply. By limited quota permit only for the properly licensed hunter. The permit holder may have one properly licensed hunting guest on that specified hunt date and in specified hunt unit. Permit and specified hunt unit to be determined through random draw.

Gun - Stalk Hunting Antlerless Deer Only: Nov. 5 - 8. Four antlerless deer for each hunter during the 4-day hunt. By limited quota permit only for the properly licensed hunter. The permit holder may have one properly licensed hunting guest on that specified hunt date and in specified hunt unit. Permit and specified hunt unit to be determined through random draw.

Stalk Hunting Hunter's Choice: Dec. 3 - 6, Dec. 17 - 20, Dec. 31 - Jan. 3, Jan. 21 - 24, and Feb. 4 - 7. One antlered buck and 3 antlerless deer for each hunter during the 4-day hunt. *Antlered buck restrictions apply. By limited quota permit only for the properly licensed hunter. The permit holder may have one properly licensed guest on that specified hunt date and in specified hunt unit. Permit and specified hunt unit to be determined through random draw.

Primitive Weapons - Stalk Hunting Hunter's Choice: Nov. 17-20. One antlered buck and 3 antlerless deer for each hunter during the 4-day hunt. **Antlered buck restrictions apply.* By limited quota permit only for the properly licensed hunter. The permit holder may have one properly licensed hunting guest on that specified hunt date and in specified hunt unit. Permit and specified hunt unit to be determined through random draw.

*To be legal for harvest, antlered bucks must have:

- Main beam spread width of 16" (outside the ears) or 18" main beam (3x length of the ear).
- Hunters are required to record data of harvest date, sex, lactation
 presence, weight, and antler measurements at kiosk. Hunters must
 also extract the extract jawbone and leave it at the kiosk.

- Hunters are required to email pictures of their harvest to the district biologist.
- TURKEY: March 26 28, April 2 4, April 16 18, April 23 25, and April 30 May 2. One gobbler for each hunter during the 3-day hunt. By limited quota permit only for the properly licensed hunter. The permit holder may have one properly licensed hunting guest on that specified hunt date and in specified hunt unit. Permit and specified hunt unit to be determined through random draw.
- RABBIT & SQUIRREL: Feb. 13 14, Feb. 20 21 and Feb. 27 28. By limited quota permit only for the properly licensed hunter. The permit holder may have three properly licensed hunting guests on that specified hunt date and in specified hunt unit. Permit and specified hunt unit to be determined through random draw.
- BOBCAT, COYOTE, FERAL SWINE & FOX: Open during any scheduled Special Opportunity Hunting Season using weapons and ammunition approved for those hunts. No dogs allowed. Daylight hours only. Limited to those limited quota permit holders for the specified permit days and units.
- (d) District V 2020-2021 Wildlife Management Area Seasons and Bag Limits (Southwest Alabama)
- 1. FRED T. STIMPSON SPECIAL OPPORTUNITY HUNTING AREA (Clarke County)
- **DEER:** Archery Stalk Hunting Hunter's Choice: Oct. 22 25, Dec. 17 -20, Jan. 14 17, and Jan. 28 31. One antlered buck and 3 antlerless deer for each hunter during the 4-day hunt. By limited quota permit only for the properly licensed hunter permit holder. The permit holder may have one properly licensed hunting guest on that specified hunt date and in specified unit.
 - **Youth Gun** Stalk Hunting Hunters' Choice: Nov. 7 8, Nov. 21 22, Dec. 12 13, and Jan. 2 -3. One antlered buck and 3 antlereless deer for each hunter during the 2-day hunt. By limited quota permit only, a properly licensed permit holder 21 years old or older or youth's parent with one youth will be allowed to have one youth guest hunter and a properly licensed supervising adult 21 years old or the parent of the additional youth hunter. Hunters are required to remain in their assigned unit on their specified hunt date. Only the youth are allowed to hunt.
- TURKEY: April 9 11, and April 23 25. One gobbler for each hunter during the 3-day hunt. By limited quota permit only for the properly licensed hunter. The permit holder may have one properly licensed hunting guest on that specified hunt date and in specified hunt unit. Permit and specified hunt unit to be determined through random draw.
- BOBCAT, COYOTE, FERAL SWINE & FOX: Open during any other scheduled Special Opportunity Hunting Season using weapons and ammunition approved for those hunts. No dogs allowed. Daylight hours only. One fox a day. Limited to those limited quota permit holders for the specified permit days and units.

SQUIRREL:Youth - Oct. 31 and Feb. 13. By limited quota permit only, properly licensed permit holder 21 years old or youth's parent, must have one youth hunter and will be allowed to have two additional youth guest hunters and one properly licensed supervising adult 21 years old or older. Hunters are required to remain in their assigned unit on their specified hunt date.

2. UPPER STATE SPECIAL OPPORTUNITY HUNTING AREA (Clarke County)

DEER: Archery - Stalk Hunting Hunter's Choice: Oct. 15 - 18 and Feb. 4 - 7. One antlered buck and 3 antlerless deer for each hunter during the 4-day hunt. By limited quota permit only for properly licensed hunter permit holder. The permit holder may have one properly licensed hunting guest on that specified hunt date and in specified unit.

TURKEY: April 9 – 11, and April 23 – 25. One gobbler for each hunter during the 3-day hunt. By limited quota permit only for the properly licensed hunter. The permit holder may have one properly licensed hunting guest on that specified hunt date and in specified hunt unit. Permit and specified hunt unit to be determined through random draw.

BOBCAT, COYOTE, FERAL SWINE & FOX: Open during any scheduled Special Opportunity Hunting Season using weapons and ammunition approved for those hunts. No dogs allowed. Daylight hours only. Limited to those limited quota permit holders for the specified permit days and units.

220-2-.107 Special 2020-2021 Hunting Seasons for Fort Rucker

The following special fall turkey season (gobblers only) is hereby established at **Fort Rucker** at U.S. Army Aviation Center of Excellence designated hunting areas only. November 21-30, 2020. One a Day, Five during combined Fall and Spring Seasons. No decoys permitted during fall turkey season.

220-2-.125 Special Hunting Seasons for Certain Forever Wild and State Lands Division Lands

(1) The following special hunting seasons, in accordance with the below-stated times, places, manners, and means, are hereby established for the following Forever Wild and State Lands Division lands:

Lillian Swamp Complex - Lillian Swamp South, Caney Bayou, and Lillian Swamp West tracts, Baldwin County;

Pike County Pocosin Complex - Pike County Pocosin and the Sellers addition, Pike County;

Sipsey River Complex – **North and South Zones**, Sipsey Sullivan, Sipsey Randolph, and Sipsey Robertson tracts, Pruett, TH Robertson, Springer and Sipsey River Swamp 2012, Tuscaloosa County;

Splinter Hill Bog Complex - Splinter Hill Bog Ben May, Splinter Hill Bog International Paper Addition, and Splinter Hill Bog Ben May Charitable Trust tracts, Baldwin County;

Old Cahawba Prairie Complex – West Zone, Old Cahawba Prairie Tract, Dallas County; and

Red Hills Complex – Red Hills Tract, Red Hills-Hancock/CFS Addition, Red Hills Ziebach Addition, Red Hills Section II Addition, and Red Hills Flat Creek Phase I & II Additions, Monroe County:

- (a) The hunting seasons as established in Rule 220-2-.01, 220-2-.77, and 220-2-.29, as they apply to said lands and to "Open Permit-Public Land" in the particular portions of the counties in which the tracts are located, shall apply except as otherwise provided herein:
 - 1. Hunting of waterfowl shall be restricted to thirty (30) minutes prior to sunrise until 12 noon during the state waterfowl seasons.
 - 2. Hunting of feral swine (wild hogs) shall be limited to October 1 through May 31 for Pike County Pocosin Complex in Pike County, Splinter Hill Bog Complex in Baldwin County, Lillian Swamp Complex in Baldwin County, Sipsey River Complex in Tuscaloosa County, Old Cahawba Prairie Tract in Dallas County and Red Hills Complex in Monroe County, (no bag limit).
 - 3. Deer hunting shall be limited to shotgun with slugs, muzzle-loading rifles, muzzle-loading handguns, muzzle-loading shotguns, precharged pneumatic arrow shooting rifles using an arrow equipped with a broadhead which has a minimum cutting diameter of 7/8" and 2 sharpened edges, pre-charged pneumatic air-powered guns .30 caliber or larger, bow and arrow or crossbow. Rifles and handguns to be .40 caliber or larger, shotguns to use single round balls only. Firearms must be incapable of holding more than one charge for each barrel.
 - 4. No centerfire rifles or buckshot shall be allowed for any type of hunting.
 - 5. No dogs shall be permitted for hunting deer, coyote, and feral swine (wild hogs).
 - 6. Special muzzleloader season for Deer: By muzzleloader only Stalk hunting only (no dogs). During the special muzzleloader deer season, two (2) deer per day only one (1) of which may be an antlered buck and only one (1) may be an unantlered deer (except spotted fawns), is permitted November 16 to November 20.
 - 7. Turkey hunting shall be legal from daylight until 1:00 pm.
 - 8. Un-antlered deer dates at the Red Hills Complex in Monroe County shall be: December 31st and January 1st.
 - 9. Hunting on Old Cahawba Prairie Complex shall be as follows: (East Zone, Thursday Sunday) and (West Zone, open daily) during open public hunting seasons.
- (2) The following special hunting seasons, in accordance with the below-stated times, places, manners, and means, are hereby established for the following Forever Wild lands:

Coon Creek Tract, Tallapoosa County;

Indian Mountain Complex – Indian Mountain, Indian Mountain Garner, and Simmons addition, Cherokee County;

Shoal Creek Preserve Tract, Lauderdale County; and

Old Cahawba Prairie Complex – East Zone, Dallas County:

- (a) The hunting seasons as established in Rule 220-2-.01 and 220-2-.77, as they apply to said lands and to "Open Permit-Public Land" in the particular portions of the counties in which the tracts are located, shall apply except as otherwise provided herein:
 - 1. Hunting of feral swine (wild hogs) shall be limited to October 1 through April 30 (no bag limit).

- 2. Deer hunting shall be limited to bow and arrow, or crossbow.
- 3. No firearms permitted except for shotguns, 10 gauges or smaller using standard No. 2 shot or smaller.

Note: This prohibition shall not apply to the possession of handguns by lawfully authorized persons for their personal protection, provided the handguns are not used to hunt or take or attempt to take wildlife except as otherwise provided by this regulation.

- 4. No dogs shall be permitted for hunting deer, coyote, and feral swine (wild hogs).
- 5. No trapping shall be allowed.
- 6. Turkey hunting shall be legal on the Old Cahawba Prairie Complex East Zone in Dallas County from daylight until 1:00 PM.
- 7. Rimfire rifles shall be legal on Old Cahawba Prairie Complex East Zone in Dallas County for hunting small game.

220-2-.127 Special Hunting Seasons for Blowing Springs Cave Tract (Forever Wild Lands), Lauderdale County

- (1) The following special hunting seasons, in accordance with the below-stated times, places, manners, and means, are hereby established:
 - (a) The hunting seasons as established in Rule 220-2-.01 and 220-2-.77 as they apply to that portion of Lauderdale County known as the Blowing Springs Cave Tract (Forever Wild Lands), and as they apply to "Open Permit-Public Land" in that portion of Lauderdale County, shall apply to hunting on the Blowing Springs Cave Tract (Forever Wild Lands), except as otherwise provided herein:
 - 1. There shall be no open season for deer or turkey.
 - 2. The only legal firearms or weapons shall be black powder firearms otherwise legal for hunting and long bows, compound bows, and crossbows otherwise legal for hunting.

Note: This prohibition shall not apply to the possession of handguns by lawfully authorized persons for their personal protection, provided the handguns are not used to hunt or take or attempt to take wildlife except as otherwise provided in this regulation.

3. No trapping shall be allowed.

220-2-.109 Physically Disabled Hunting Areas

- (1) It shall be unlawful on any area designated by the Department of Conservation and Natural Resources as a "Physically Disabled Hunting Area":
 - (a) To violate any terms or conditions of his certificate of qualification, permit, or other authorization, for participation in any such hunts, including, but not limited to, the times, dates, locations, manners and means for hunting.
 - (b) To hunt, trap, use dogs, possess firearms, traps, or bow and arrow, without a valid permit. A permit is valid only during scheduled area seasons during legal hunting hours and only with the required hunting license(s) and stamps and only with weapons and ammunition permitted for hunting the wildlife listed on permit.
 - (c) To have in possession any fully automatic rifle or any firearms, ammunition or bow and arrow (including crossbows) except as allowed by law for the species hunted.

- (d) For any person to hunt without having his/her required hunting licenses and authorization and checking in at the checking station, except Big Oak.
- (e) For any person to carry firearms in or on vehicle with ammunition in the magazine, breech or clip attached to firearms, cocked crossbow, or black powder weapons with primer, cap or flash powder in place.
- (f) Nothing in this regulation shall prohibit the possession of handguns by lawfully authorized persons for their personal protection, provided the handguns are not used to hunt or take or to attempt to take wildlife except as otherwise provided by this regulation.
- (g) To camp in the area, except Big Oak where the designated campground must be used.
- (h) To kill or willfully molest any species of wildlife except those designated for hunting. However, bobcat or fox may be killed during all scheduled area hunts that occur during the dates of the gun deer and turkey seasons, and coyote or feral swine may be killed during all scheduled area hunts.
- (i) To discharge fireworks at any time.
- (j) To discharge firearms for target practice.
- (k) To use fire to smoke out game.
- (1) For any person to possess any firearm while hunting with bow and arrow.
- (m)To transport deer killed from the area before recording pertinent data at the designated checking station, except Big Oak.
- (n) For any person except those authorized to operate any motor driven vehicle behind, under or around any locked gate, barricaded road or sign which prohibits vehicular traffic.
- (o) For any person to hunt deer or assist in said hunting, on days of scheduled hunts without wearing a vest containing a minimum of 144 square inches of hunter orange color or either a full size hunter orange hat or cap. The hunter orange must be of solid color, except for a small logo and/or printing on the front of the cap, and visible from any angle.
- (p) For any person except authorized personnel to block or otherwise stop traffic on any road or gate by parking a vehicle in such a way that passage around the vehicle is impossible.
- (q) To damage or remove any trees, crops, or other plants, dirt, gravel, sod or artifacts without legal authorization.
- (r) To hunt from an elevated platform, except at Big Oak (where it is unlawful to hunt from an elevated stand or platform without attaching themselves to the tree or platform with a full body harness capable of supporting their weight).
- (s) To hunt without first making a reservation for the particular hunt, except at Big Oak.
- (t) To hunt more often at any area than is authorized. Failure to cancel a reservation at least 48 hours prior to the hunt date will be considered the same as if the individual hunted in determining when that person could reserve another hunt date, except at Big Oak.
- (u) To hunt outside the area designated to the hunter for each hunt. At the time of check-in the hunter will receive, on a first come basis, a shooting house on a segment of the hunting area that will be his/her exclusive area for the day, except at Big Oak. Hunter must hunt from the shooting house, except at Big Oak.
- (v) To check-in any Physically Disabled Hunting Area prior to 5 am on the scheduled hunt days.

- (w) To change stand locations after signing in for that stand. Once signed in for a stand, the hunter shall not change stands for the duration of that hunt.
- (x) For any person to be on any Physically Disabled Hunting Area unless registered to hunt on that day.
- (2) Individuals must follow the listed rules to participate in the scheduled deer and turkey hunts for the physically disabled.
 - (a) Each participant must submit, on a Department form, an application to participate in such hunts. The application will include a doctor's statement certifying the physical disability. The Department will review the application and notify each participant if they are approved for such hunts.
 - (b) Each participant must provide any assistants that are required. Only the physically disabled individual will be eligible to hunt.
 - (c) All license requirements and other rules, laws, and regulations, are in effect.
 - (d) Physical disability is defined as an individual that is permanently physically disabled by one or more of the following:
 - 1. Has a permanent physical disability, is unable to ambulate and requires a wheelchair, walker, one long leg brace or two short leg braces, external prosthesis below knee or above, two canes or two crutches for mobility.
 - 2. Has at least 80% permanent impairment of one hand or arm as determined by a physician using the standards outlined in the "Guide to Evaluation of Permanent Impairment Rating," published by the American Medical Association.
 - 3. Has a permanent physical disability for which they are considered "totally" disabled under guidelines established by the Veterans' Administration and/or the U.S. Social Security Administration.
- (3) If convicted of violating any part of this regulation or any other regulation relating to Game, Fish, and Fur-Bearing Animals, the individual's Physically Disabled Permit may be revoked up to and including permanently.
- (4) Cherokee Physically Disabled Hunting Area is available for muzzleloader season.
- (5) The following Physically Disabled Hunting Areas are suitable for turkey hunting: (a) Favette,
 - (a) Fayette,(b) Skyline,
 - (b) Skyllile,
 - (c) Big Oak,
 - (d) USA Foundation,
 - (e) Chattahoochee,
 - (f) Shiloh Hill,
 - (g) Turnipseed-Ikenberry, and
 - (h) Dozer.

220-2-.110 Establishment of Physically Disabled Hunting Areas

- (1) The following areas are hereby designated and established as "Physically Disabled Hunting Areas":
 - (a) "Marengo Physically Disabled Hunting Area," as indicated on the attached revised map.
 - (b) "M. Barnett Lawley Forever Wild Field Trial Area," as indicated on the attached revised map.
 - (c) "R. L. Harris Physically Disabled Hunting Area," as indicated on the attached revised map.

- (d) "Fayette Physically Disabled Hunting Area," as indicated on the attached revised map.
- (e) "Turnipseed-Ikenberry Place Physically Disabled Hunting Area," as indicated on the attached revised map.
- (f) "Upper State Physically Disabled Hunting Area," as indicated on the attached map.
- (g) "Macon State Forest Physically Disabled Hunting Area," as indicated on the attached revised map.
- (h) "Little River State Forest Physically Disabled Hunting Area," as indicated on the attached revised map.
- (i) "Prairie Creek Physically Disabled Hunting Area," as indicated on the attached revised map.
- (j) "Forever Wild Land Trust Alabama Power Co. Physically Disabled Hunting Area," as indicated on the attached revised map.
- (k) "USA Foundation Hunting Area," as indicated on the attached revised map.
- (1) "Pine Hills Physically Disabled Hunting Area," as indicated on the attached revised map.
- (m) "Big Oak Physically Disabled Hunting Area," as indicated on the attached revised map.
- (n) "Dozier Physically Disabled Hunting Area," as indicated on the attached revised map.
- (o) "Cherokee Physically Disabled Hunting Area," as indicated on the attached revised map.
- (p) "Shiloh Hill Physically Disabled Hunting Area," as indicated on the attached revised map.
- (q) "Coffee County (Victoria) Physically Disabled Hunting Area," as indicated on the attached map.
- (r) "Lewis Smith Physically Disabled Hunting Area," as indicated on the attached map.
- (s) "Jordan Physically Disabled Hunting Area," as indicated on the attached revised map."

[For Physically Disabled Hunting Area maps, please contact the Wildlife Section at 334-242-3469.]

220-2-.126 Public Shooting Range Regulation

- (1) It shall be unlawful to discharge firearms on any Division of Wildlife and Freshwater Fisheries public shooting range, except in accordance with the following regulations. All range users shall abide by the listed regulations and posted rules pertinent to the range in use. Permits for the excepted uses will be issued by the Hunter Education Coordinator or a designee. The range may be closed as necessary.
 - (a) Range is open during daylight hours only, unless otherwise posted, except by permit issued by the Hunter Education Coordinator or a designee.
 - (b) No alcoholic beverages allowed.
 - (c) Any legal firearm and ammunition (excluding armor-piercing, tracer, or any ammunition considered to be incendiary or explosive) may be used on target range.
 - (d) Keep all firearms on the shooting line unloaded and muzzles pointed down range when not firing or uncased. When not on the firing line, all firearms shall be unloaded with the action open and muzzle pointed in a safe direction or cased.

- (e) All persons are to remain behind the shooting line while firing is taking place. No firing shall be allowed while anyone is down range.
- (f) All firearms [except as noted below in (g)] shall only be fired from designated stations on the concrete shooting line into the embankment at stationary paper targets, self-healing or metal automatic reset targets. Exploding targets are prohibited. The targets must be placed so that shots will impact above the range ground floor and into the bottom 5'of the embankment. Only one person may shoot from each designated location at any given time.
- (g) Only shotguns utilizing 4 size shot or smaller may be used at the designated "Clay Target Areas".
- (h) All used targets, brass, shotgun hulls, and other trash shall be placed in a trash receptacle or removed by the user from the public shooting range.
- (i) It shall be unlawful to violate any posted restriction.
- (j) All Alabama residents 16 through 64 years of age using a public shooting range are required to have either a valid Alabama: state hunting license, state wildlife management area license, or a wildlife heritage license to use the range. All non-residents 16 years of age and over are required to have either a valid Alabama: state non-resident hunting license or a state wildlife management area license.

220-2-.151 Archery Range Regulation

- (1) It shall be unlawful to shoot any type of bow or crossbow on any archery range operated now or in the future by, or in partnership with, the Division of Wildlife and Freshwater Fisheries, except in accordance with the following regulations. All range users shall abide by the listed regulations and posted rules pertinent to the range in use. Permits for excepted uses will be issued by the Hunter Education Coordinator or a designee. The range may be closed as necessary.
 - (a) The range is open during daylight hours only, unless otherwise posted, except by permit by the Hunter Education Coordinator or a designee.
 - (b) No alcoholic beverages allowed.
 - (c) Arrows may only be nocked onto the bowstring when standing on the shooting line preparing to shoot.
 - (d) Shooting allowed only from the shooting line and only into the designated targets.
 - (e) Shooters are allowed to bring and shoot at a paper target placed on an existing target and is to be removed from the range once an individual has finished shooting. Personal targets are not allowed on range, except by permit.
 - (f) Bows must be hung on the bowhanger behind the shooting line when waiting to shoot or while archers are down range retrieving arrows. No shooting shall be allowed while anyone is down range.
 - (g) All persons are to remain behind the shooting line while shooting is taking place.
 - (h) Arrows from bows of 30 pound draw weight or more may only be shot into the targets on the adult range. Arrows from bows less than 30 pound draw weight may be shot into targets on the youth or adult range.
 - (i) Only arrows with field or target points may be used or possessed on range. No broadheads may be possessed on the range, except by permit by the Hunter Education Coordinator or a designee.

- (j) All individuals standing on or utilizing the elevated platform must wear a full body harness, including shoulder and leg straps, and attach themselves to the appropriate safety cable carabineer.
- (k) All used paper targets and other trash shall be placed in a trash receptacle or removed by the user from the range.
- (1) All Alabama residents 16 through 64 years of age are required to have either a valid Alabama: state hunting license, state wildlife management area license, or a state wildlife heritage license to use the range. All non-residents 16 years of age and over are required to have either a valid Alabama: state hunting license or state wildlife management area license to use the range.
- (m) Bows will only be drawn in such a manner as to prevent accidental or intentional loss of an arrow from range property.
- (n) It shall be unlawful to violate any posted restriction.

GENERAL INFORMATION - LICENSE FEES

All license prices include issuance fee. Alabama hunting and fishing licenses are available in all sections of the State from approximately 300 special license agents in many sporting goods stores, marinas, and at all county courthouses. Licenses may also be purchased at WFF District Offices and Montgomery Office as well as by phone by calling 1-888-848-6887, or on our website at: www.outdooralabama.com/license-information unless noted otherwise. It is illegal to willfully or knowingly make a false statement to a license agent when purchasing a license. It is also illegal to lend, borrow, sell, buy, rent or use another person's license to hunt, fish or trap.

License exemptions:

Residents on active military duty home on leave may hunt and fish without licenses. (State and federal duck stamps and HIP permits are still required as per federal regulation. Management Area License and Permit are required when hunting deer or turkey on a wildlife management area. Saltwater Angler Registry required for saltwater fishing.) Resident must provide Alabama driver's license and copy of leave papers.

Residents 65 years of age and over are exempt from buying freshwater and saltwater fishing licenses, hunting licenses, wildlife management area license, HIP permit or state duck stamp (federal stamp required), provided said resident has on his person while hunting or fishing, a driver's license or proof of permanent Alabama residence and age. If fishing in saltwater, residents 65 and over are required to register in the Saltwater Angler Registry each year.

<u>NOTE:</u> Residents 64 years of age purchasing a hunting or fishing license are issued on a lifetime basis.

HUNTING LICENSES (Resident and Nonresident): Required for residents 16 through 64 years of age and nonresidents 16 years of age and older. (State and Federal Duck Stamp required when hunting migratory waterfowl, and HIP permit required for hunting migratory birds.)

Resident Annual All Game\$ 28.	20
Includes privileges of Wildlife Heritage	
Resident Annual Small Game	70
Includes privileges of Wildlife Heritage	
Resident Bait Privilege (8)\$ 15	25
Resident Wildlife Heritage*\$ 11.	60
Resident Disabled (100% Disabled) (4)	30
Resident Veterans Disabled (50% Disabled) (5)	
Resident Veterans Disabled (100% Disabled) (5)\$ 3.	15
Nonresident Annual All Game\$325.	90
Nonresident Annual Small Game\$106.	40
Tom coucht Annual Sman Game	40
Nonresident 10-Day Trip All Game\$201.	25
Nonresident 10-Day Trip All Game\$201. Nonresident 10-Day Trip Small Game\$64.	25 90
Nonresident 10-Day Trip All Game	25 90 00
Nonresident 10-Day Trip All Game\$201. Nonresident 10-Day Trip Small Game\$64.	25 90 00
Nonresident 10-Day Trip All Game \$201. Nonresident 10-Day Trip Small Game \$64. Nonresident 3-Day Trip All Game \$142. Nonresident 3-Day Trip Small Game \$47.	25 90 00 05
Nonresident 10-Day Trip All Game \$201. Nonresident 10-Day Trip Small Game \$64. Nonresident 3-Day Trip All Game \$142. Nonresident 3-Day Trip Small Game \$47. Trip Licenses are valid for 240 or 72 consecutive hours Nonresident Bait Privilege (8) \$51.	25 90 00 05
Nonresident 10-Day Trip All Game	25 90 00 05 85

Federal Duck Stamp (7)
FUR CATCHERS LICENSE (Resident and Nonresident):
Resident \$ 22.95 Nonresident (2) Varies By State
* Allows residents to fish in freshwater statewide with hook and line from the bank, fish in WFF operated Public Fishing Lakes (daily lake permits required), hunt small game, except waterfowl, on WFF WMA (WMA permit required), shoot on WFF managed shooting ranges, and support wildlife. These privileges are also included in all resident hunting and freshwater fishing licenses, including lifetime licenses. **Event must be sanctioned by DCNR Commissioner. Allows up to (10) U.S. Military veterans, 50% or more disabled, to hunt on one event license. Must present certification by the U.S. Veterans Administration. ***Required for hunting big game (deer or turkey) and waterfowl on a WFF WMA in addition to the appropriate hunting license and a Management Area Permit (free). Shooting range users on WMA are required to have a valid hunting license, the Management Area License or residents may have the Wildlife Heritage license. ****In lieu of a regular hunting license, either a resident or a nonresident may purchase for \$8.00 plus a \$2.00 issuance fee, a 7-day commercial fowl hunting preserve license that allows that person the privilege of hunting only artificially propagated or pen-raised fowl on a licensed commercial fowl hunting preserve. Check with the hunting preserve for information.
NOTE: It is illegal to hunt, trap, capture, injure, kill or destroy any wild game on another person's land without having in possession the written permission of the landowner with few exceptions. All required hunting and fishing licenses must be in possession when hunting or fishing. Hunters are required to have a deer/turkey harvest record in possession when hunting.
RESIDENT SPORT FISHING LICENSES (1):
Annual Freshwater \$14.05 Includes privileges of Wildlife Heritage Annual Saltwater \$24.75 7-Day Trip Saltwater \$10.30 Trip Licenses are valid for 168 consecutive hours Saltwater Reef Fish Endorsement \$10.00
DISABLED RESIDENT SPORT FISHING LICENSES (1):
Freshwater Annual (4) \$3.05 Freshwater Veterans Appreciation Annual (5) \$3.15 Freshwater 3-day Event (6) \$100.00 Saltwater Annual (4) \$3.05 Saltwater Veterans Appreciation Annual (5) \$3.15 Saltwater 3-day Event (6) \$100.00
NONRESIDENT SPORT FISHING LICENSES: Special fishing license fees
may apply to residents of Georgia, Florida, Louisiana, Mississippi and Tennessee due to reciprocal license costs. (Required for nonresidents 16 years of age and older) Nonresident Annual Freshwater (3)

	N T • 1 • 4	7.D. F. : C. 1, (3)	#20.20
		7-Day Trip Saltwater (3)s are valid for 168 consecutive ho	
		Freshwater Family Trip 3 D	
		residents to add up to 4 addi	
		ouse, children, parents and grandle	
	License. (Lic	cense holder + 4 family members)
	PUBLIC LAKES F	ISHING LICENSES * (Resi	dent and Nonresident):
		ly Freshwater Fishing	
		Daily Freshwater Fishing	
		Annual Freshwater Fishing ular fishing license, a resident or r	
		WFF Division owned Public Fishi	
		oirs, lakes and rivers. For a comp	
		Lakes, visit our website at: www	
	FRESHWATER M	USSEL LICENSE (Resident	and Nonresident):
	Resident Cat	cher ⁽²⁾	\$251.00
	Nonresident	Catcher (2)	\$751.00
		ıler or Buyer (2)	
	Nonresident	Dealer or Buyer (2)	\$301.00
		OMMERCIAL FISHING LI	
		nual	
		water Fish Dealer	
		Il commercial or nongame fish di reshwater Fish Dealer	
		ll commercial or nongame fish fo	
	Nonresident	Commercial Fishing	varies
		sident license in applicant's reside	
,		**	
		ot be caught by any method other pinner. The sale of game fish	
	prohibited by la		taken from public water is
	-		1 1, , M , 1 1
	oppropriete St	LICENSE : Valid for fresh and portfishing license.	d saitwater. Must also have
	Resident An	nual	\$ 6.00
	Nonresident		\$ 8.50
		7-Day Trip	
		s available online at <u>www.out</u>	
	DCNR – WFF		Marine Resources Div
	PO Box 301456	PO Box 189	PO Box 458
	Montg, AL 36130	Dauphin Island, AL 36528	
	(334) 242-3465	(251) 861-2882	(251) 968-7576
(1)	Required for residents	16 through 64 years of age who	fish with rod and reel, hook
	1	oat in public waters. This license	*
		only, from bank in county of leg	
(2)	Issued only by the W	TFF Montgomery Office, PO Box	x 301456, Montgomery, AL
	36130-1456, Call	334-242-3465 for applica	ation packet or visit
(2)	www.outdooralabama.	.com/license-information.	
(3)	Required for fishing in	any public water regardless of ta	ickle used.
(4)	T		

Commissioner office for Issuance.

(4) Present certification of permanent disability benefit to your local Probate/License

- (5) Resident Disabled Military Veteran's Appreciation applicants must present certification by the U.S. Veterans Administration to your local Probate/License Commissioner Office. For freshwater 20% or more disabled; for hunting 50% or more disabled or 100% disabled for hunting.
- (6) Event must be sanctioned by DCNR. Allows up to (20) physically disabled persons and their assistant to fish on one event license. \$5.00 for each additional participant.
- (7) A 45-day temporary Federal Duck Stamp is now available electronically. Original stamp will be mailed within 30 days.
- (8) Allows taking of white-tailed deer or feral swine by aid of bait, in addition to required hunting licenses. Required of all ages. NO EXCEPTIONS.

50 8.

RESIDENT LIFETIME LICENSES

(Lifetime fishing licenses purchased prior to April 1, 1992 include Freshwater & Saltwater)

License Privilege (by age)	<u>Under 2</u>	<u>2 - 11</u>	<u>12-49</u>	<u>50 &</u> over
Hunting	\$356.75	\$475.40	\$593.95	\$356.75
State Duck Stamp	\$157.45	\$199.15	\$240.95	\$157.45
Freshwater Fishing	\$178.75	\$238.10	\$297.45	\$178.75
Saltwater Fishing	\$297.45	\$356.75	\$416.05	\$297.45
Hunting & State Duck Stamp	\$513.25	\$673.60	\$833.90	\$513.25
Hunting & Freshwater Fishing	\$534.70	\$593.95	\$831.25	\$534.70
Hunting & Saltwater Fishing	\$653.25	\$831.25	\$1,009.20	\$653.25
Freshwater Fishing & State Duck Stamp	\$335.25	\$436.30	\$537.40	\$335.25
Freshwater & Saltwater Fishing	\$475.40	\$593.95	\$712.60	\$475.40
Saltwater Fishing & State Duck Stamp	\$453.90	\$554.95	\$656.00	\$453.90
Saltwater Fishing & Wildlife Heritage	\$534.45	\$593.80	\$653.10	\$534.45
Wildlife Heritage & State Duck Stamp	\$394.60	\$436.30	\$478.05	\$394.60
Hunting, State Duck Stamp & Freshwater	\$691.20	\$792.15	\$1,071.20	\$691.20
Hunting, Fresh & Saltwater Fishing	\$831.25	\$949.85	\$1,246.40	\$831.25
Hunting, State Duck Stamp & Saltwater	\$809.70	\$1,029.40	\$1,249.15	\$809.70
State Duck Stamp, Fresh & Saltwater Fishing	\$631.85	\$792.15	\$952.55	\$631.85
Wildlife Heritage, State Duck Stamp & Saltwater Fishing	\$690.95	\$792.00	\$893.05	\$690.95
Hunting, State Duck Stamp, Fresh & Saltwater Fishing	\$987.70	\$1,148.05	\$1,486.35	\$987.70
Reef Fish Endorsement	\$220.00	\$220.00	\$220.00	\$220.00
Wildlife Heritage	\$238.10	\$238.10	\$238.10	\$238.10
All Lifetime Replacement Cards	\$5.00			

NOTE: Lifetime Licenses issued by the DCNR, 64 North Union Street, Ste. 567, Montgomery, AL 36104, by probate judges and license commissioners, electronic license agents or by calling: 1-888-848-6887 or online at www.outdooralabama.com/license-information.

HUNTING / WILDLIFE

	Deer & Other Game	220-201	17
	Alligator	220-201(i)	26
Seasons	Waterfowl	220-277	28
	Airboat Operation	220-260	30
	Youth Hunting Information	220-2119	30
D 10: /G	Game Animals Designated	220-206	31
Feral Pigs/Game Animals	Feral Swine	220-286	31
	Legal Hours for Hunting	220-207	31
	Game Birds Designated	220-204	31
	Legal Hours for Hunting	220-205	31
Game Birds	Required Licenses	220-223	31
	Harvest Information Program	220-2118	31
	Tiogram	220-2110	1 01
Hunter Inspection/	Open Inspection	220-212	32
Retrieve Game	Retrieve Game	220-213	32
	Destroy Sex Deer/Turkey	220-215	32
Deer/Turkey	Posession Limits	220-218	32
Requirements	Harvest Record	220-2146	33
	Hunter Orange	220-285	35
Legal	Firearms/Ammunition for Game	220-202	35
Arms/Archery	Archery Equipment	220-203	37
	Bowhunters/Firearms	220-210	38
	Running in Closed Season	220-208	38
Dogs	Training	220-216	38
	Organized Field Trials	220-217	39
Quail/Fowl			
Preserve	Pen Raised Mallards	220-2101	40
	Prohibited Hunting Methods	220-211	40
Prohibited	Dog Deer Hunting	220-2112	42
Activities	Distance to House/Vessels	220-2139	42

	Area Definition	220-2157	41
Definitions	Immediate Family Defined	220-2160	41
	,	220 2 .100	
Deer/Dove	Agricultural Planting (Dove)	220-2114	42
Management	Deer Management	220 2 .111	
	Assistance	220-273	42
	Seasons	220-229	43
	Fur-Bearing Animals Designated	220-230	43
Trapping	Hanging Bait	220-231	45
	Fur Dealers	220-233	45
	Untanned Hides	220-224	45
Prohibited Wildlife/ Plants Import	Imported Game	220-225	39
	Urine Ban	220-2161	71
	Possess/Import	220-226	69
	Aquatic Plants	220-2124	68
	Enclosures	220-2147	45
	Gamebreeders	220-2138	46
	Release	220-2.156	46
Commercial Wildlife	Turtle Farmers	220-2-142	46
Activities	Public Exhibitors	220-2154	47
	Alligator Farms	220-296	47
	Alligator Nuisance Control Program	220-295	47
Nuisance Wildlife	<u> </u>		
Damage	Depredation Permit	220-227	47
Duetoeted Wildlife	Vertebrate	220-292	48
Protected Wildlife Species	Invertebrate	220-298	51
	Alligator	220-297	55

FISHING / MUSSELING / PUBLIC WATERS

	Commercial Fish Designated 220-245		61
Commercial	Commercial Fish Restrictions	220-247	61
Fishing	Commercial Fishing Advisory Areas	220-2130	62
	Wanton Waste Paddlefish	220-243	62

			_
	Game Fish Designated	220-234	55
	Creel Limits	220-235	55
Recreational	Creel Limits – Special Duck River Reservoir	220-2159	58
Fishing	Creel Limits – USFS Lands	220-257	58
	Creel Limits – Federal	220-261	59
	Reciprocal License/Creel Agreements	220-2122	59
	Wirebaskets		62
	Wirebaskets - Shelby County Wirebaskets - Jefferson	220-204L	64
T) 1 : ./T . 1	County	220-270	64
Fishing/Legal Methods	Catching Minnows	220-239	64
	Taking Suckers	220-238	65
	Fishing WMA Dewatering Unit	220-240	65
	Salt/Freshwater License Boundaries	220-242	66
	Public Waters Stocking	220-2129	67
	Prohibited Methods of Fishing	220-244	67
Prohibited Fish	Illegal to Purchase	220-2153	68
Activities/	Snagging – Tennesse River	220-2115	68
Aquatic Plants	Aquatic Plants	220-2124	68
	Nonindigenous Fish	220-226	69
	Wild Baitfish	220-2162	71
	Asian Carp	220-2163	71
Public Fishing Lakes/ Access	State Public Lake Rules	220-236	71
Areas	Boat Ramp Area Rules	220-237	75
	Logal Species Defined	000 0 104	76
	Legal Species Defined	220-2104	76
	Waters Open to Harvest	220-2103	76
	Seasons	220-2106	77
Commondal	Logal Equipment	000 0 40	77
Commercial Musseling	Legal Equipment	220-248	77
Commercial Musseling	Size Restrictions	220-249	77
0 0	Size Restrictions Legal Hours	220-249 220-250	77 78
0 0	Size Restrictions	220-249	77

Buyer Reporting	220-253	78

PUBLIC HUNTING / SHOOTING AREAS

	Youth Turkey Area	220-2131	79
	State Park Hunting	220-2134	80
	Seasons	220-2140	82
	Possession		
	Firearms/Archery on WMA	220-221	82
	Wildlife Management		
	Areas & Sanctuaries	220-222	82
Public Hunting Areas	WMA General Rules	220-255	83
Areas			
	WMA Seasons	220-256	95
	Wheeler Ntnl WL Refuge		
	Ft. Rucker Seasons	220-2107	140
	Forever Wild/Lands		
	Division Seasons	220-2125	140
	Blowing Springs Cave		
	Tract	220-2127	142
Dhiil			T
Physically	Disabled Hunting Area	220-2109	142
Disabled Hunting	Establishment Disabled		
Areas	Areas	220-2110	144
	-		T
Public Shooting/	Public Shooting Range	220-2126	145
Archery Ranges	Archery Range	220-2151	146

LICENSES

Recreational Licenses	Hunting	147
	Fishing	148
	Lifetime	150

Regulation Index Numeric Order

D 1.4	0	n index Numeric Order	n
Regulation	Page	Regulation	Page
220-201	17	220-260	30
220-202	35	220-261	59
220-203	37	220-270	64
220-204	31	220-273	42
220-204L	64	220-277	28
220-205	31	220-285	35
220-206	31	220-286	31
220-207	31	220-292	48
220-208	38	220-295	47
220-210	38	220-296	47
220-211	40	220-297	55
220-212	32	220-298	51
220-213	32	220-2101	40
220-215	32	220-2103	76
220-216	38	220-2104	76
220-217	39	220-2106	77
220-218	32	220-2107	140
220-221	82	220-2109	142
220-2-,22	82	220-2-,110	144
220-223	31	220-2112	42
220-224	45	220-2114	42
220-225	39	220-2115	68
220-226	69	220-2118	31
220-227	47	220-2119	30
220-229	43	220-2122	59
220-230	43	220-2124	68
220-231	45	220-2125	140
220-233	45	220-2126	145
220-234	55	220-2-,127	142
220-235	55	220-2129	67
220-236	71	220-2130	62
220-237	75	220-2131	79
220-238	65	220-2134	80
220-239	64	220-2138	46
220-240	65	220-2139	42
220-2-,42	66	220-2140	82
220-243	62	220-2142	46
220-244	67	220-2146	33
220-245	61	220-2147	45
220-246	62	220-2151	146
220-247	61	220-2153	68
220-248	77	220-2154	47
220-249	77	220-2156	46
220-250	78	220-2157	41
220-251	78	220-2159	58
220-252	78	220-2160	41
220-253	78	220-2161	71
220-255	83	220-2162	71
220-256	95	220-2163	71
220-257	58		